# STAFF REPORT 05

Α	1	08/23/19
		PRC 8308.1
		A2085
S	1	N. Lee

#### **GENERAL LEASE - RECREATIONAL USE**

#### APPLICANT:

Stephen Richard Combs and Catherine Bourchard Combs, Trustees of the SRCCBC Family Trust U/D/T dated October 5, 1996

#### **PROPOSED LEASE:**

#### AREA, LAND TYPE, AND LOCATION:

Sovereign land in Lake Tahoe, adjacent to 3344 Edgewater Drive, near Tahoe City, Placer County.

#### **AUTHORIZED USE:**

Continued use and maintenance of two existing mooring buoys.

#### LEASE TERM:

10 years, beginning June 1, 2019.

#### **CONSIDERATION:**

\$754 per year, with an annual Consumer Price Index adjustment.

#### SPECIFIC LEASE PROVISIONS:

- Liability insurance in an amount no less than \$1,000,000 per occurrence.
- Lessee shall not store any personal items or construct any improvements in the Public Trust easement that may impair the public uses of access, navigation, fishing, and lake-related recreational uses.
- Lessee shall provide proof of a Tahoe Regional Planning Agency (TRPA) buoy permit or proof that unpermitted buoys have been removed by October 23, 2020.
- Lessee expressly acknowledges and agrees that issuance of a lease does not substitute for, or provide preference in, obtaining

## STAFF REPORT NO. 05 (CONT'D)

authorizations from TRPA or any other regulatory agency for the improvements authorized by the Commission.

## STAFF ANALYSIS AND RECOMMENDATION: Authority:

Public Resources Code sections 6005, 6216, 6301, 6501.1, 6503, and 6503.5; California Code of Regulations, title 2, sections 2000 and 2003.

#### **Public Trust and State's Best Interests Analysis:**

On June 1, 2009, the Commission authorized a Recreational Pier Lease to Stephen Richard Combs and Catherine Bourchard Combs, Trustees of the SRCCBC Family Trust U/D/T dated October 5, 1996, for the use and maintenance of two existing mooring buoys (Item C03, June 1, 2009). That lease expired on May 31, 3019. The Applicant is applying for a General Lease – Recreational Use, for the continued use and maintenance of the two mooring buoys.

The Applicant owns the upland adjoining the lease premises. The mooring buoys are privately owned and maintained for the docking and mooring of boats. Recreational boating is a water-dependent use that is generally consistent with the common law Public Trust Doctrine. The California Legislature has identified private recreational boating facilities as an authorized use of Public Trust land (Pub. Resources Code, § 6503.5).

The mooring buoys have existed for many years at this location. The buoys are located directly lakeward of the upland parcel and occupy a relatively small area of the lake.

The proposed lease does not alienate the State's fee simple interest or permanently impair public rights. The lease is limited to a 10-year term, does not grant the lessee exclusive rights to the lease premises, and reserves an easement to the public for Public Trust-consistent uses. Upon termination of the lease, the lessee may be required to remove all improvements from State land and restore the lease premises to their original condition.

The proposed lease requires the lessee to insure the lease premises and indemnify the State for any liability incurred as a result of the lessee's activities thereon. The lease also requires the payment of annual rent to compensate the people of the State for the occupation of the public land involved.

For all the reasons above, staff believes the issuance of this lease will not substantially interfere with Public Trust needs at this location, at this time,

## STAFF REPORT NO. 05 (CONT'D)

and for the foreseeable term of the proposed lease; and is in the best interests of the State.

#### OTHER PERTINENT INFORMATION:

- 1. Approval or denial of the application is a discretionary action by the Commission. Each time the Commission approves or rejects a use of sovereign land, it exercises legislatively delegated authority and responsibility as trustee of the State's Public Trust lands as authorized by law. If the Commission denies the application, the Applicant may be required to remove the two mooring buoys and restore the premises to their original condition. Upon expiration or prior termination of the lease, the lessee also has no right to a new lease or to renewal of any previous lease.
- 2. These actions are consistent with Strategy 1.1 of the Commission's Strategic Plan to deliver the highest levels of public health and safety in the protection, preservation, and responsible economic use of the lands and resources under the Commission's jurisdiction.
- 3. On October 24, 2018, the TRPA Governing Board certified a Final Environmental Impact Statement and adopted Lake Tahoe Shorezone Ordinance Amendments.
- 4. Staff recommends that the Commission find that this activity is exempt from the requirements of the California Environmental Quality Act (CEQA) as a categorically exempt project. The project is exempt under Class 1, Existing Facilities; California Code of Regulations, title 2, section 2905, subdivision (a)(2).

Authority: Public Resources Code section 21084 and California Code of Regulations, title 14, section 15300 and California Code of Regulations, title 2, section 2905.

#### **EXHIBITS:**

- A. Land Description
- B. Site and Location Map

#### **RECOMMENDED ACTION:**

It is recommended that the Commission:

#### **CEQA FINDING:**

Find that the activity is exempt from the requirements of CEQA pursuant to California Code of Regulations, title 14, section 15061 as a categorically

## STAFF REPORT NO. 05 (CONT'D)

exempt project, Class 1, Existing Facilities; California Code of Regulations, title 2, section 2905, subdivision (a)(2).

#### PUBLIC TRUST AND STATE'S BEST INTERESTS:

Find that issuance of the proposed lease will not substantially impair the public rights to navigation and fishing or substantially interfere with Public Trust needs and values at this location, at this time, and for the foreseeable term of the lease; is consistent with the Public Trust Doctrine; and is in the best interests of the State.

#### **AUTHORIZATION:**

Authorize issuance of a General Lease – Recreational Use to the Applicant beginning June 1, 2019, for a term of 10 years, for the continued use and maintenance of two existing mooring buoys as described in Exhibit A and shown on Exhibit B (for reference purposes only), attached and by this reference made a part hereof; annual rent in the amount of \$754 with an annual Consumer Price Index adjustment; and liability insurance in an amount no less than \$1,000,000 per occurrence.

#### LAND DESCRIPTION

Two (2) parcels of submerged land situate in the bed of Lake Tahoe, lying adjacent to Lot 6 of fractional Section 33, Township 16 North, Range 17 East, MDM., as shown on Official Government Township Plat approved November 10, 1865, County of Placer, State of California, and more particularly described as follows:

Two (2) circular parcels of land, being 50 feet in diameter, underlying two (2) existing buoys lying adjacent to that parcel as described in Exhibit "A" of that Grant Deed recorded July 21, 2006 in Document Number 2006-0077911 of Official Records of said County.

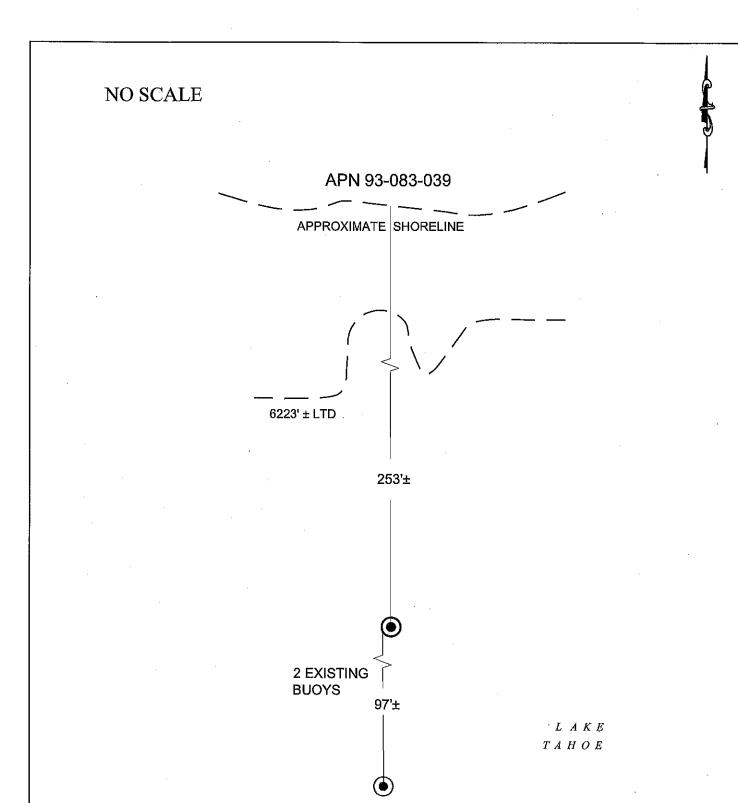
EXCEPTING THEREFROM any portions lying landward of elevation 6223 feet LTD on the shoreline of said Lake Tahoe.

Accompanying plat is hereby made part of this description.

#### **END OF DESCRIPTION**

Prepared June 10, 2019 by the California State Lands Commission Boundary Unit.





## **EXHIBIT A**

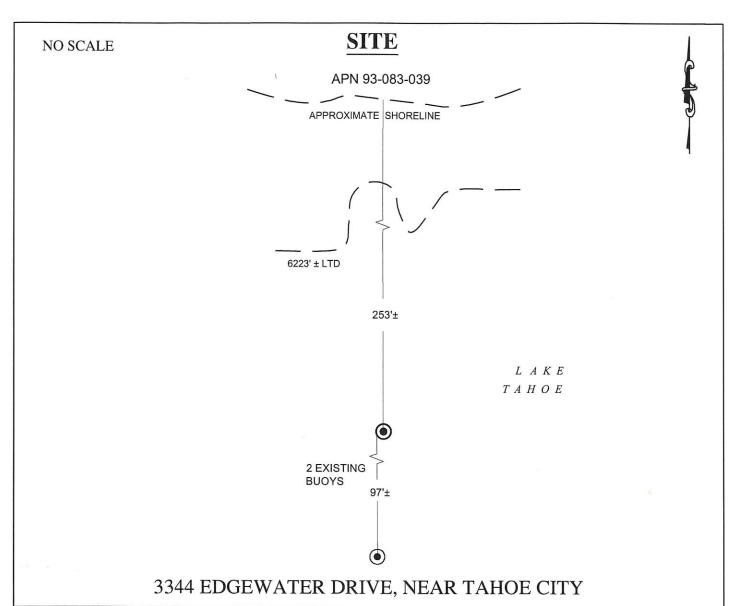
Page 2 of 2

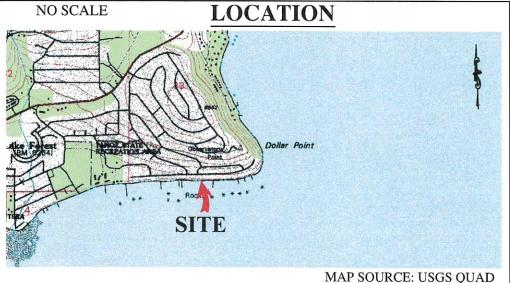
MJJ 6/06/19

LAND DESCRIPTION PLAT PRC 8308.1, COMBS TRUSTEES PLACER COUNTY

CALIFORNIA STATE LANDS COMMISSION







This Exhibit is solely for purposes of generally defining the lease premises, is based on unverified information provided by the Lessee or other parties and is not intended to be, nor shall it be construed as, a waiver or limitation of any State interest in the subject or any other property.

## **Exhibit B**

PRC 8308.1 COMBS TRUSTEES APN 093-083-039 GENERAL LEASE -RECREATIONAL USE PLACER COUNTY

