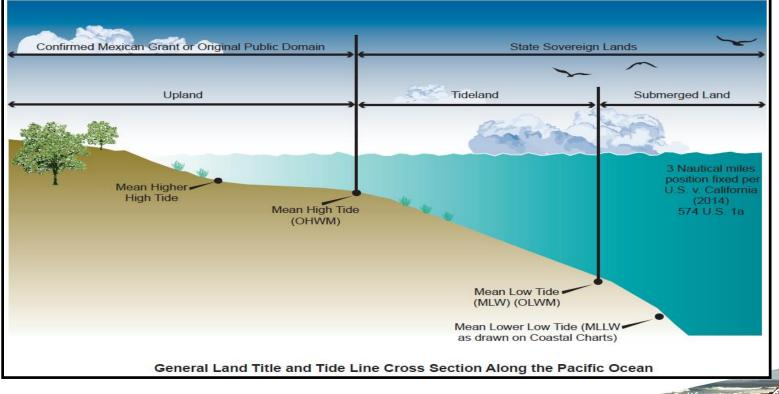
MHTL Survey HOLLISTER RANCH

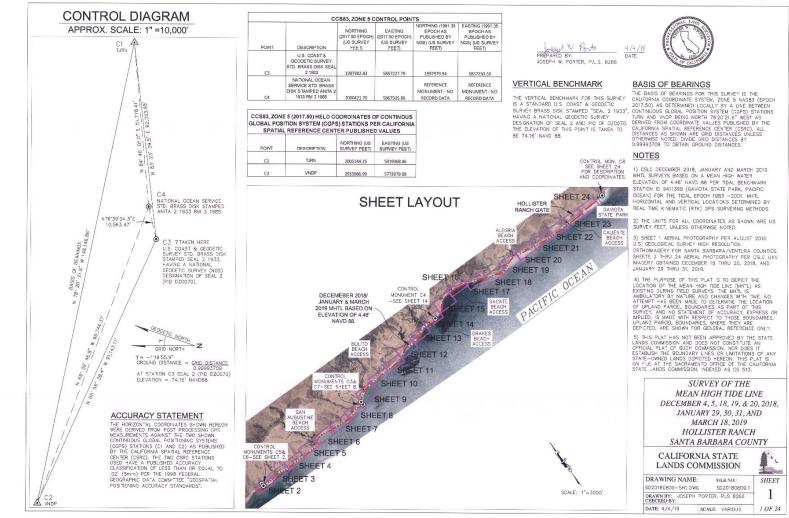
MADERA, CA| 04.05.19
CALIFORNIA STATE LANDS COMMISSION

and the stand

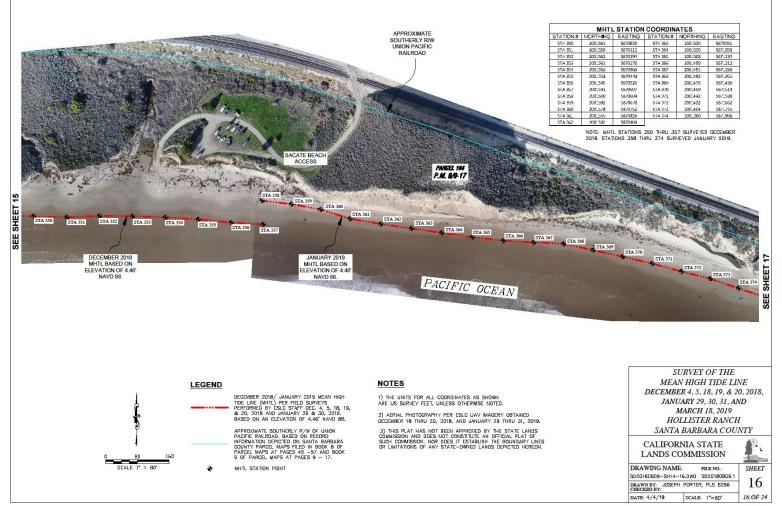
Water Boundaries and Ownership



California State Lands Commission



CS 513



CS 513

Data Collected - Raw Images





Image Detail



California State Lands Commission

6

Data Products – Image Mosaic



Data Products – 3D Model



Data Products – 3D Model with Mean High Tide Line



Video – Project Overview





10

THANK YOU

Joseph Porter Land Management Division Joseph.Porter@slc.ca.gov 916.574.1849 Philip Schlatter Information Services Division Philip.Schlatter@slc.ca.gov 916.574.2328

@CAStateLands www.slc.ca.gov

