E 12: Line 406/407 Piological Assessment
E-12: Line 406/407 Biological Assessment

# Biological Assessment for the Pacific Gas and Electric Company Line 406 and Line 407 Pipeline Project

Yolo, Sutter, Sacramento, and Placer Counties, California

May 2008



## Prepared for:



Pacific Gas and Electric Company 2730 Gateway Oaks Drive, Suite 220 Sacramento, CA 95833

Prepared by:



80 Stone Pine Road, Suite 200 Half Moon Bay, CA 94019 650-726-8320

## **TABLE OF CONTENTS**

1.	INTRODUCTION	1
2.	PROJECT DESCRIPTION	1
	PROJECT LOCATION AND REGIONAL CONTEXT	1
	PROJECT COMPONENTS	2
	GENERAL CONSTRUCTION METHODS	6
	CONSTRUCTION SCHEDULE	18
	OPERATIONS AND MAINTENANCE	19
3.	DESCRIPTION OF ACTION AREA	19
	VEGETATION COMMUNITIES AND HABITAT TYPES	20
4.	STUDY METHODS AND SPECIES CONSIDERED	39
	LITERATURE REVIEW	39
	CONSULTATION TO DATE	40
	FIELD SURVEYS	40
5.	SPECIES ACCOUNTS AND STATUS OF SPECIAL-STATUS SPECIES WITH POTENTIAL TO OCCUR IN THE ACTION AREA	58
	SPECIAL-STATUS PLANT SPECIES	58
	SPECIAL-STATUS WILDLIFE SPECIES	59
6.	REGULATORY BACKGROUND	73
	FEDERAL ENDANGERED SPECIES ACT	73
	MIGRATORY BIRD TREATY ACT	73
	MAGNUSON-STEVENS ACT	73
	FEDERAL CLEAN WATER ACT	74
	RECOVERY PLAN FOR VERNAL POOL ECOSYSTEMS OF CALIFORNIA AND SOUTHERN OREGON	74
	RECOVERY PLAN FOR THE SACRAMENTO/SAN JOAQUIN DELTA NATIVE F	
	DRAFT RECOVERY PLAN FOR THE GIANT GARTER SNAKE	
	CONSERVATION BANKS AND PLANS	
7.	EFFECTS ANALYSIS	70
۲.	PLANT COMMUNITIES AND HABITAT TYPES	
	SPECIAL-STATUS PLANT SPECIES	
	SPECIAL-STATUS WILDLIFE SPECIES	
	OF LOIAL-STATOS WILDLIFE SPECIES	

	INTERRELATED AND INTERDEPENDENT EFFECTS	94
	CUMULATIVE EFFECTS	94
	ESSENTIAL FISH HABITAT	95
8.	IMPACT AVOIDANCE AND MINIMIZATION RECOMMENDATIONS	95
9.	CONCLUSIONS AND DETERMINATION STATEMENTS	103
	CONCLUSION	103
	DETERMINATION STATEMENTS	104
10.	REFERENCES	106
LIST	OF FIGURES	
Figui	re 1: Project Overview Map	3
Figui	res 2A-2G: Habitat Characterization Maps	21
Figui	res 3A-3C: CNDDB Record Maps	41
LIST	OF TABLES	
Table	e 1: Water Feature and Road Crossings	11
Table	e 2: Potential Water Sources	19
Table	e 3: Habitat Associations and Assessment Results for Special-Status Species Area	
Table	e 4: Field Surveys	55
Table	e 5: Project Impact Acreages	80

## **LIST OF ATTACHMENTS**

Attachment A: Photo Exhibit

Attachment B: PG&E Best Management Practices Manual

Attachment C: USFWS and CNDDB Records Attachment D: USFWS Comment Letter Attachment E: Field Survey Reports

#### **EXECUTIVE SUMMARY**

Pacific Gas and Electric Company (PG&E) is planning to construct the Line 406 and Line 407 Pipeline Project (project) in California's Central Valley in Yolo, Sutter, Sacramento, and Placer counties to provide greater capacity and service reliability to the existing natural gas transmission and distribution pipeline system and to extend natural gas service to planned residential and commercial developments in the region. This project involves the construction of approximately 40 miles of new 30-inch-diameter and approximately 2.5 miles of 10-inch-diameter natural gas transmission pipeline that will be constructed in three phases: Line 406, Line 407 West, and Line 407 East/Powerline Distribution Feeder Main.

Numerous sensitive and special-status species protected by the Federal Endangered Species Act, the Migratory Bird Treaty Act, and the Natomas Basin Habitat Conservation Plan may exist within the project action area, and may be impacted by project construction activities. Project effects to special-status species and their habitats can be minimized or avoided with the implementation of the recommended construction practices and avoidance measures outlined in this report.

Project construction will result in temporary effects to approximately 455 acres of land including nonnative grasslands, rice fields, irrigated row and field crops, orchards, oak and riparian woodlands, freshwater emergent wetlands, seasonal wetlands and swales, vernal pools and swales, and developed or ornamental habitats. The construction of five permanent structures (pressure limiting, pressure regulating, and metering stations, and main line valve lots) will permanently remove approximately 0.7 acre of grassland habitat and approximately 0.4 acre of agricultural habitat. Approximately 2 acres of orchards will be permanently affected where a 30-foot-wide permanent easement centered on the pipeline will be maintained by PG&E to keep the area free of deep-rooted vegetation for safety purposes. Orchard trees will not be allowed to be replanted in this area. All other project effects will be temporary and all disturbed areas will be restored to preconstruction conditions following installation of the pipeline.

The following determinations have been made for federally listed species, critical habitat, and Essential Fish Habitat with the potential to occur in the project action area:

- Conservancy fairy shrimp (*Branchinecta conservatio*): The proposed project may affect but is not likely to adversely affect the federally endangered Conservancy fairy shrimp.
- Vernal pool fairy shrimp (*Branchinecta lynchi*): The proposed project may affect but is not likely to adversely affect the federally threatened vernal pool fairy shrimp.
- Valley elderberry longhorn beetle (*Desmocerus californicus dimorphus*): The proposed project may affect but is not likely to adversely affect the federally threatened valley elderberry longhorn beetle.
- Vernal pool tadpole shrimp (*Lepidurus packardi*): The proposed project may affect but is not likely to adversely affect the federally endangered vernal pool tadpole shrimp.

- Green sturgeon (*Acipenser medirostris*): The proposed project may affect but is not likely to adversely affect the federally threatened green sturgeon.
- California Central Valley steelhead (*Oncorhynchus mykiss*): The proposed project may affect but is not likely to adversely affect the federally threatened California Central Valley steelhead.
- Critical habitat for the California Central Valley steelhead: The proposed project may affect but is not likely to adversely affect critical habitat for the California Central Valley steelhead.
- Central Valley spring-run chinook (*Oncorhynchus tshawytcha*): The proposed project may affect but is not likely to adversely affect the federally threatened Central Valley spring-run chinook.
- Critical habitat for the Central Valley spring-run chinook: The proposed project may affect but is not likely to adversely affect critical habitat for the Central Valley spring-run chinook.
- Sacramento River winter-run chinook (*Oncorhynchus tshawytcha*): The proposed project may affect but is not likely to adversely affect the federally endangered Sacramento River winter-run chinook.
- Critical habitat for the Sacramento River winter-run chinook: The proposed project may affect but is not likely to adversely affect critical habitat for the Sacramento River winter-run chinook.
- Essential Fish Habitat for chinook salmon: The proposed project may affect but is not likely to adversely affect Essential Fish Habitat for chinook salmon.
- California tiger salamander (*Ambystoma californiense*): The proposed project is likely to adversely affect the federally threatened California tiger salamander.
- Giant garter snake (*Thamnophis gigas*): The proposed project is likely to adversely affect the federally threatened giant garter snake.
- Western yellow-billed cuckoo (*Coccyzus americanus occidentalis*): The proposed project may affect but is not likely to adversely affect the candidate for federal listing western yellow-billed cuckoo.
- Bald eagle (*Haliaeetus leucocephalus*): The proposed project may affect but is not likely to adversely affect the federally de-listed bald eagle.

## 1. INTRODUCTION

Pacific Gas and Electric Company (PG&E) has identified the need for additional natural gas supply to meet load growth from existing customers and new development planned in California's Central Valley within Placer, Sutter, Sacramento, and Yolo counties. To meet this demand, PG&E is planning to construct the Line 406 and Line 407 Pipeline Project (project). This project involves construction of a new natural gas transmission pipeline that will connect PG&E's existing Lines 400 and 401 in Yolo County and existing Line 123 in Placer County, and a new distribution feeder main that will supply natural gas to developments in northern Sacramento County. The project will consist of three main segments: Line 406, Line 407 West, and Line 407 East/Powerline Distribution Feeder Main (DFM).

On behalf of PG&E, TRC prepared this Biological Assessment (BA) to determine to what extent the proposed action may affect any of the federally threatened, endangered, proposed, candidate, or special-status species, critical habitat, Essential Fish Habitat (EFH), or other species protected by the Natomas Basin Habitat Conservation Plan that may occur in the project action area (the project action area is defined in detail in Section 3 below). The purpose of this BA is to review existing resource information; to summarize the results of the field surveys performed in the project area; to determine if species or their habitats addressed in this BA are likely to be adversely affected by construction, operation, or maintenance of the project; and to describe impact avoidance and minimization measures that would reduce or avoid potential adverse project effects to these species and their habitats. This BA has been prepared according to the legal requirements set forth under Section 7 of the federal Endangered Species Act (FESA) (16 U.S.C. 1536 [c], C.F.R. Sec. 402.12), and presents technical information upon which later determinations regarding project effects will be developed for compliance with the California Environmental Quality Act (CEQA).

Rare plant and wetland delineation surveys were conducted by CH2M HILL and Garcia and Associates (GANDA) for the Line 406 project segment. Gallaway Consulting, Inc. (Gallaway) conducted rare plant, valley elderberry longhorn beetle (*Desmocerus californicus dimorphus*), and wetland delineation surveys in the Line 407 East and West segments. Gallaway conducted wet-season surveys and Brent Helm conducted dry-season surveys for vernal pool invertebrates in the Line 407 East project segment (no suitable habitat was found in other project segments). TRC conducted a habitat assessment for special-status fish species and EFH for all project segments. PG&E biologists conducted reconnaissance-level surveys for amphibian, reptilian, avian, and mammalian species for all project segments. These surveys are described in detail in Section 4 of this report.

### 2. PROJECT DESCRIPTION

#### PROJECT LOCATION AND REGIONAL CONTEXT

The proposed Line 406 and Line 407 Pipeline Project is located in California's Central Valley north of the City of Sacramento, and runs from just north of the town of Esparto east to the City of Roseville. It encompasses a distance of approximately 42 miles within the Esparto, Madison, Woodland, Verona, Grays Bend, Taylor Monument, Rio Linda, Citrus Heights, Pleasant Grove,

and Roseville U.S. Geological Survey (USGS) 7.5-minute quadrangles. Land use in the area is predominantly agricultural, though a number of new residential and commercial developments are planned for construction in close proximity to the project. The project area includes Sections 10-12 of Township (T) 10N, Range (R) 1W; Sections 1-3 and 7-10 of T10N, R1E; Section 1 of T10N, R3E; Section 6 of T10N, R4E; Section 36 of T11N, R3E; Sections 31-36 of T11N, R4E; and Sections 31-36 of T11N, R5E (see Figure 1).

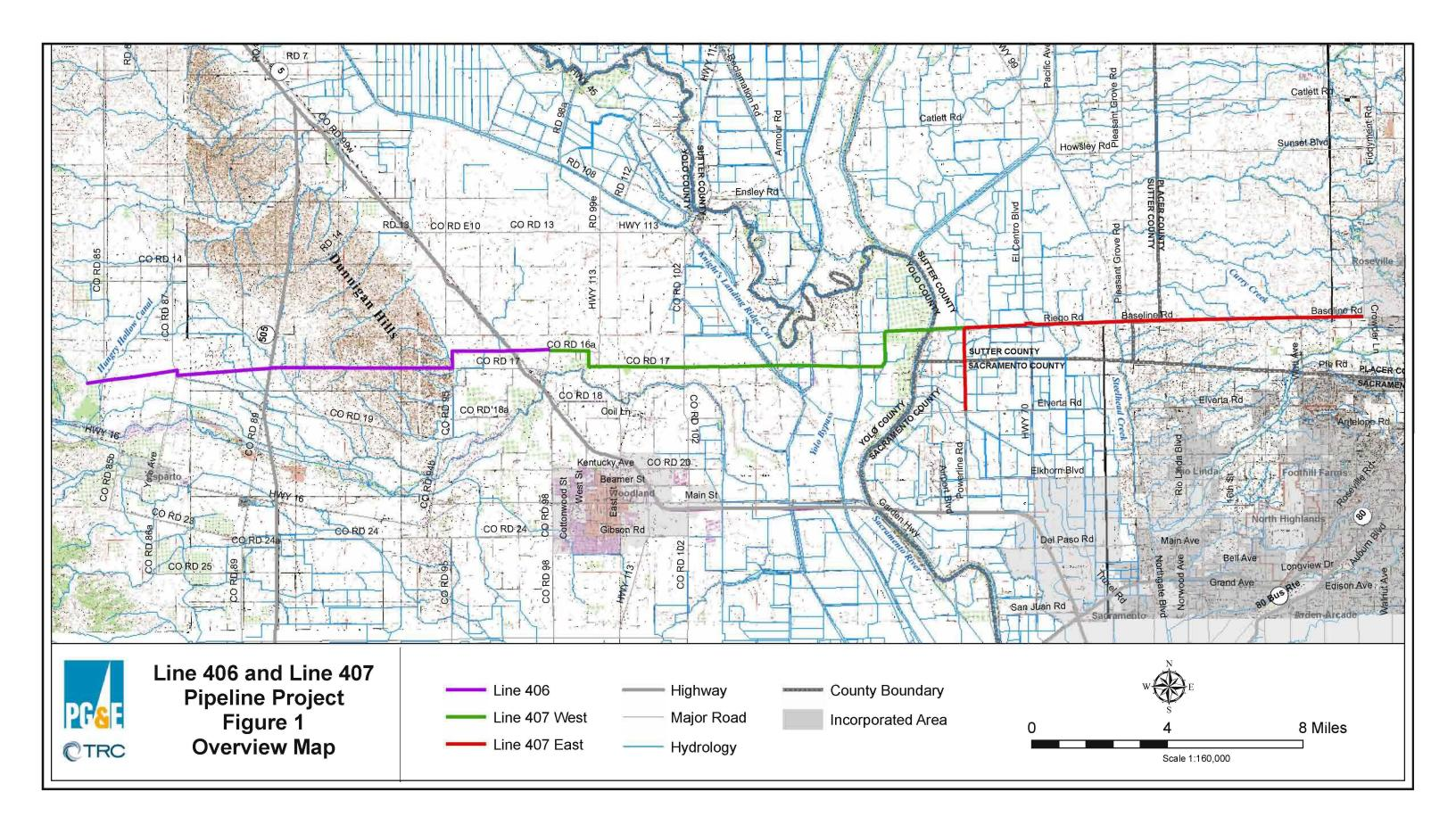
The project area ranges in elevation from approximately 15 - 250 feet, and consists of flat to rolling hill topography (see Attachment A for photos of the project area). The climate in the project area is moderate, with average temperatures ranging seasonally from approximately 33 to 97 degrees Fahrenheit (deg. F), and an average precipitation of approximately 41 inches. The Sacramento River runs north to south through the project area. West of the Sacramento River, row and grain crops, orchards, and annual grasslands in the Dunnigan Hills dominate the landscape, with limited rural development scattered throughout. East of the Sacramento River, the Natomas Basin encompasses an area of agricultural land dominated by rice production. The East Main Drainage Canal (Steelhead Creek) runs along the eastern edge of the Natomas Basin, and separates rice crops to the west from annual grasslands and rural development to the east. Large residential and commercial developments are planned for portions of Sutter County within the Natomas Basin and in the western parts of Placer County that will significantly modify a landscape currently dominated by agricultural use and nonnative annual grasslands.

#### PROJECT COMPONENTS

The project will consist of approximately 40 miles of 30-inch-diameter pipeline and approximately 2.5 miles of 10-inch-diameter pipeline, and will be constructed in three phases. Line 406 will be approximately 14 miles long and will connect existing Lines 400 and 401 with existing Line 172A in Yolo County. Line 407 West will be approximately 13.5 miles long and will connect Line 172A with future Line 407 East near the junction of Powerline Road and Riego Road in Sutter County. Line 407 East will be approximately 12 miles long and will connect Line 407 West with existing Line 123 in Placer County. The Powerline Road DFM will consist of approximately 2.5 miles of 10-inch-diameter pipeline that will extend south from the connection of Lines 407 East and 407 West down Powerline Road to West Elverta Road. This DFM will supply planned development in northern Sacramento County and will be constructed in conjunction with Line 407 East. These pipeline segments are described in more detail below.

### **Line 406**

The Line 406 project area consists of nonnative grasslands and agricultural lands comprised predominantly of row crops and orchards. The topography of this segment is generally flat with the exception of approximately 4 miles through the Dunnigan Hills, where the topography consists of rolling nonnative grassland hills with a maximum elevation of 250 feet. There are no major rivers that will be crossed by the Line 406 segment, though this segment will cross Hungry Hollow Canal, Goodnow Slough, Acacia Canal, and other smaller irrigation canals and ditches that run perpendicular to the alignment. Scattered oak (*Quercus* spp.) and eucalyptus (*Eucalyptus globulus*) trees that exist in this segment may provide nesting habitat for avian species such as



## BACK PAGE OF FIGURE 1

the Swainson's hawk (*Buteo swainsoni*) that are known to occur in the project area from California Natural Diversity Database (CNDDB) records and field surveys.

#### Line 407 West

The Line 407 West project segment will span agricultural land made up of row crops and orchards, and will cross three large waterways, including Knights Landing Ridge Cut, the Yolo Bypass, and the Sacramento River. Two conservation areas are also crossed by this segment: the River Ranch Conservation Bank and the Natomas Basin Conservancy. The topography of this segment is flat.

The Yolo Bypass is a flood-control system that covers approximately 93 square miles of land along the west bank of the Sacramento River. This bypass was designed to manage floodwaters from the Sacramento River over a broad floodplain, and shifts annually with the seasons between agricultural production and carrying Sacramento River overflow. The Sacramento River and Yolo Bypass provide important habitat for numerous federally and state-listed fish species, including California Central Valley steelhead (*Oncorhynchus mykiss*), Central Valley fall- and late-fall-run chinook (*Oncorhynchus tshawytscha*), Central Valley spring-run chinook, and Sacramento River winter-run chinook. Some of these species may occasionally stray into Knights Landing Ridge Cut, which connects the Sacramento River and Yolo Bypass, especially during high flows. Additionally, riparian habitat adjacent to these larger waterways may provide nesting and foraging opportunities for avian species such as Swainson's hawk, northern harrier (*Circus cyaneus*), and western yellow-billed cuckoo (*Coccyzus americanus occidentalis*).

### Line 407 East and Powerline Road DFM

The Line 407 East project segment will cross agricultural land and nonnative grassland, and will also include the Powerline Road DFM that will run entirely through rice fields. These segments are located in Sutter, Sacramento, and Placer counties, and will cross numerous irrigation canals. Additionally, Line 407 East will cross two small intermittent waterways, Steelhead Creek, and Curry Creek.

The Line 407 East segment will be constructed in an area that is planned for major business, industrial, and residential development, including the Sutter Pointe Specific Plan area and the Placer Vineyards Specific Plan, and portions of the line will be constructed in a future landscape buffer adjacent to Riego Road and Baseline Road. Vernal pools in the grasslands of Line 407 East may provide habitat for the Conservancy fairy shrimp (*Branchinecta conservatio*), vernal pool fairy shrimp (*Branchinecta lynchi*), vernal pool tadpole shrimp (*Lapidurus packardi*), and western spadefoot toad (*Spea hammondii*).

Rice fields are located within the Natomas Basin in the western portion of the Line 407 East segment and along the Powerline Road DFM segment, and provide important habitat for the giant garter snake (*Thamnophis gigas*) (GGS) and avian species such as the white-faced ibis (*Plegadis chihi*) that may utilize rice fields for nesting and foraging. Irrigation canals in this project segment may provide basking and foraging habitat for the northwestern pond turtle (*Clemmys marmorata marmorata*).

## **Additional Project Components**

The project will include the construction of additional appurtenances necessary for operation of the four pipeline segments. Five fenced, aboveground pressure limiting, pressure regulating, metering, and main line valve stations will be constructed along Line 406 and Line 407 to ensure that proper pressures are maintained in the transmission system and to reduce the pressure of the gas before delivering it to the distribution pipeline system. These stations will consist of the following:

- The Capay Metering Station will be constructed at the connection of Lines 400 and 401 and Line 406, and will have four sides of approximately 134 feet, 142 feet, 209 feet, and 285 feet in length.
- The Yolo Junction Pressure Limiting Station will be constructed at the connection of Line 406 and Line 172A near Interstate 5 (I-5), and will cover an area of approximately 100 feet by 127 feet.
- The Riego Road Regulating Station will be constructed within a yard measuring approximately 100 feet by 100 feet at the intersection of Riego and Powerline roads.
- The Powerline Road Pressure Regulating Station, near the corner of Powerline Road and West Elverta Road along the Powerline Road DFM, will be constructed in a yard measuring approximately 40 feet by 102 feet.
- The Baseline Road Pressure Limiting Station will be constructed at the connection of Line 407 and Line 123 at Baseline Road and Watt Avenue and will be approximately 84 feet by 145 feet.

Other components necessary to the operation of the pipeline include aboveground line markers and electrolysis test stations.

#### GENERAL CONSTRUCTION METHODS

## Right-of-Way

The 30-inch-diameter pipeline will be constructed within a 100-foot-wide right-of-way (ROW). The ROW will consist of 50 feet of temporary construction workspace and 50 feet of permanent easement. The 10-inch-diameter DFM will be constructed in a 60-foot-wide ROW. The DFM ROW will consist of 25 feet of temporary construction workspace and 35 feet of permanent easement. These rights-of-way will typically provide sufficient space for trenching, pipe stringing, and welding operations, and a passing lane for construction vehicles to pass ongoing construction operations without leaving the ROW. Additional workspace may be required in some places as described below. In certain areas where sensitive environmental or land-use issues are determined to exist, the ROW will be narrowed to avoid these features.

The permanent ROW will be allowed to return to its previous land use following restoration of the workspace in all areas except in a small area of orchard where a 30-foot-wide swath centered on the pipeline will be kept clear of deep-rooted vegetation (such as orchard trees) for safety purposes.

## **Pipeline Construction**

The natural gas pipeline will be designed to comply with all applicable regulations and ordinances—most notably, California Public Utilities Commission General Order 112E, which incorporates, in its entirety, Department of Transportation (DOT) Code of Federal Regulations (CFR) 49 part 192, "Transportation of Natural or Other Gas by Pipeline: Minimum Federal Safety Standards." Guidelines will be prepared to assist the contractor in the installation of the pipeline and provide quality assurance measures for inspections. All aspects of construction, commissioning, and acceptance testing will be inspected by professional pipeline inspectors. The pipeline installation procedure is a sequence of the following seven operations, described in chronological order.

## Clearing and Grading

Clearing and grading operations involve preparation of the ROW, including vegetation removal, debris disposal, and land leveling. Limited grading is anticipated because of the level topography of most of the project area. PG&E will typically strip and salvage topsoil from the entire ROW. Erosion controls will be installed as needed immediately following initial disturbance of the soils and will be maintained throughout construction to contain excavated material within the approved temporary use areas. Methods from PG&E's Water Quality Construction Best Management Practices Manual (Attachment B) will be used in construction and maintenance of erosion control and grading activities.

### Trenching

Trenching will be accomplished with either a bucket-wheel ditching machine or conventional track-mounted excavators, beginning with removing the topsoil and segregating it on the edge of the ROW for replacement following construction. The excavated subsoil will be maintained in a separate windrow, or linear pile, to be used as trench backfill following installation of the pipe. The trench will be approximately 8 feet deep and typically 4 feet wide in order to maintain a typical minimum of 4 to 5 feet (typically 5 feet in agricultural areas) of cover over the pipe.

### Stringing

Stringing operations involve trucking lengths of pipe (joints) to the ROW and positioning the pipe along the ROW with a crane or sideboom, parallel to the centerline of the trench. Temporary gaps in the strung pipe will be maintained for access, as needed.

## Pipe Installation

Pipe installation operations involve bending, welding, joint coating, and lowering-in of the pipe. Once bent (if necessary), the pipe joints will be welded together as continuous segments next to the trench. Each weld will be visually inspected and radiographically tested. Prior to lowering-in, the pipe coating will be electronically tested to confirm that it is intact, and will be repaired as

necessary. The excavated trench bottom will be filled with select fine material (fines) to provide bedding for the pipe. Sideboom tractors will be used to lower the welded pipe segments into the trench. Inspections will be made to ensure that the trench is deep enough, the bottom is free of damaging debris, the pipe is properly placed, all bends conform to the trench, and that the external coating is not damaged.

### Backfilling

Backfilling the trench involves replacing the excavated subsoil into the trench and re-spreading the topsoil to return the surface to its original grade. In non-agricultural areas, the topsoil may be mounded slightly over the trench to accommodate any future settling of the trench backfill. Backfilling will typically occur within 72 hours of pipeline installation to minimize potential impacts to wildlife that may fall into the trench. At the conclusion of each day's trenching activity, the end of the trench will be left ramped at an approximate 2 to 1 slope to allow any wildlife that may have gotten into the trench to escape. Since bores are done by different crews than the trenching, and on separate schedules, a short portion of the trench will be left open at these and other tie-in locations until work by both crews is complete. A similar wildlife escape ramp will be maintained at these bore sites until all crews have completed their work.

The trench will be backfilled using the material originally excavated from the trench. In rocky areas, a padding machine will be used to sift the fines from the trench spoil windrow. In locations where the originally excavated material is not suitable, granular backfill material from approved borrow sites may be required. All disturbed sites will be restored to original or future grade, with allowance for settling. The criteria for determining potential settling will be based on soil texture, coarse fragment content, and relative compaction.

### Hydrostatic Testing

The new pipeline will be strength tested by means of a hydrostatic test. The pipeline will be filled with water pressurized to approximately 1.5 times the operating pressure and held for a minimum of eight hours. Following testing, the pipe is typically flushed to remove dirt and other debris. Test water intake and discharge will be performed in accordance with all applicable regulations and permit requirements. Test water will be discharged at a rate or in a manner that minimizes erosion, using an appropriate energy dissipater.

#### Restoration

The permanent easement and temporary use areas will be restored. All construction material and debris will be removed and disposed of at appropriate permitted landfills. All work areas will be graded and restored to as close to preconstruction contours as is feasible. PG&E will prepare and implement a postconstruction erosion control and ROW restoration plan.

#### **Additional Construction Considerations**

#### Construction in Rice Fields

Pipeline construction is planned through approximately 7 miles of rice fields in the Natomas Basin, which provide habitat for the federally threatened GGS. Construction in rice fields can

pose significant scheduling challenges because of the active period of the GGS and the flooding regime necessary for rice production. The construction window in GGS habitat set by the U.S. Fish and Wildlife Service (USFWS) is May 1 through October 1, while rice fields are frequently flooded by May 1 or shortly thereafter and may not be harvested until the end of September. To construct the pipeline in the rice fields during the active farming period, the ROW will need to be isolated from the adjacent fields and not flooded. This will be achieved by constructing temporary earthen isolation berms to segregate the active rice fields from the ROW. Ideally, installation of the berms would be performed by the farmers during normal field-preparation activities around late March or early April to avoid disturbance of rice farming activities after the fields have been laid out for the growing season. However, this timing is likely to be prior to the authorized construction season for giant garter snake. Depending on the weather, harvest timing, and property owner cooperation, construction of the berms may be split into two parts to address this scheduling challenge, as described in the following sections.

### **Fall ROW Isolation**

The ROW may be isolated after rice harvest in the fall prior to construction (i.e., September and early October prior to construction the following May) to resolve the scheduling challenge. The edge of the pipeline ROW through rice fields will be adjacent to field edges or canals. The berms may be constructed by pushing up soil from adjacent areas, as is traditionally done, or by using the topsoil removed from the ROW to form them. Where irrigation flows must be maintained across the ROW, rigid culverts will be installed across the full width of the ROW as part of the preconstruction work. Sand bags will be used to seal around the ends of the culvert, thereby isolating the flowing water from the work area while the crossing is trenched.

By having the ROW isolated the prior fall, pipeline construction can begin on May 1 (or as soon as the field is sufficiently dry) without interfering with the rice field preparation, planting, and flooding schedule.

#### Spring ROW Isolation

If it is not feasible to isolate the ROW in the fall prior to construction, PG&E will work with the farmers to install the berms during their normal field preparation in the spring. If the farmers are not willing or able to install the berms prior to May 1, PG&E may request that they delay field flooding until the berms are installed, or PG&E may request special authorization from the USFWS to have the construction contractor install berms prior to May 1.

All temporary isolation berms and rigid culverts installed to segregate the ROW from flooded rice fields will be removed after the fields have been drained in late August or September following construction.

#### Dewatering

The portion of the project east of the Sacramento River runs through the Natomas Basin, which has a relatively high water table, and construction activities in this portion of the project are likely to encounter groundwater. Additionally, numerous water features surround the project in the form of irrigation ditches, canals, and creeks, which will require boring or drilling to cross

them with minimal impact. Dewatering will be performed in compliance with the Central Valley Regional Water Quality Control Board General Order for Dewatering and Other Low Threat Discharges to Surface Waters.

### Waterbody and Road Crossing Procedures

Specific crossing methods have been identified for most of the water features and roads that will be crossed by Lines 406 and 407. Where water features are open cut, PG&E will employ drycrossing techniques (flumed or dam and pump around) where water is present. Where feasible and warranted to avoid impacts to resources, bore or horizontal directional drilling (HDD) techniques will be employed (these methods are described in detail below). Table 1 outlines the crossings that will be required for the project.

Major crossings include Interstate Highway 505 (I-505), I-5, Knights Landing Ridge Cut, the two levees of the Yolo Bypass, the Sacramento River, State Route (SR) 70/99, Steelhead Creek/East Levee Road/Western Pacific Railroad, Curry Creek, and sensitive vernal pool complexes in western Placer County. All of these major crossings will be horizontally directionally drilled. Smaller features such as roads, irrigation ditches, canals, creeks, vernal pools, and other natural wetland features will be crossed using conventional open cut or bore techniques, as described in more detail below.

#### Open Cut

For crossings where it is feasible and all required permits have been obtained, PG&E plans to open cut features such as county roads and smaller irrigation ditches and canals. When water is flowing, water features that are open cut will likely require a dam-and-pump-around setup where the workspace to be trenched is kept dry during construction and water is pumped around the workspace. Open-cut crossings will be trenched, the pipe installed, and the trench backfilled in one day where possible. If open-cut construction of a county road cannot be completed in one day, the trench will be covered with plates during non-working hours until construction is complete.

If construction in a waterway is to take place after May 1 in GGS habitat, workspaces are typically required by the USFWS to remain dry for a minimum of 15 consecutive days prior to excavation or fill, and preconstruction surveys for the snake are typically required before construction can begin.

#### Bores

Traditional bores are used for crossing short distances (approximately 300 feet maximum) under roadways or smaller waterways. They involve digging a bore pit on one side of the crossing and a receiving pit on the other. The bore pit is excavated to a depth equal to the required depth of the pipeline. A boring machine is then lowered to the bottom of the bore pit and placed on tracks or similar supports. The boring machine cuts a shaft under the crossing using a cutting head mounted on an auger. The auger typically rotates in a casing, or oversized section of pipe, and removes the cuttings of the bore into the bore pit. Once the bore is complete, the pipeline is then pushed through the casing and tied into the other segments of trenched pipeline.

**Table 1: Water Feature and Road Crossings** 

Feature Name or Type <sup>1</sup>	Project Segment/ Crossing #	Proposed Crossing Method <sup>2</sup>	Wetland Feature #/ Wetland Map #
Hungry Hollow Canal	Line 406/#1	Open Cut	Hungry Hollow Canal/ L406 Map 3A
County Road (CR) 85	Line 406/#2	Open Cut	n/a
CR 87	Line 406/#3	Open Cut	n/a
CR 88A	Line 406/#4	Open Cut	n/a
Unnamed Drainage Canal	Line 406/#5	Open Cut	Unnamed Canal 1/ L406 Map 3D
Unnamed Drainage Canal	Line 406/#6	Open Cut	Unnamed Canal 2/ L406 Map 3E
Interstate 505/ CR 90A/ Unnamed Drainage Canal	Line 406/#7	Horizontal directional drill (HDD)	Unnamed Canal 3/ L406 Map 3E
Goodnow Slough	Line 406/#8	Open Cut	Goodnow Slough/ L406 Map 3F
Seasonal Wetland Swale/ Erosional Channel	Line 406/#9	Open Cut	Seasonal Wetland Swale #2/ L406 Map 3H
CR 17	Line 406/#10	Open Cut	n/a
CR 96/ Acacia Canal	Line 406/#11	Open Cut	Acacia Canal/ L406 Map 3K
CR 97F/ Interstate 5/ CR 99W/ Railroad	Line 406/#12	HDD	n/a
CR 97	Line 406/#13	Open Cut	n/a
CR 98	Line 407 West/#1	Open Cut	n/a

Feature Name or Type <sup>1</sup>	Project Segment/ Crossing #	Proposed Crossing Method <sup>2</sup>	Wetland Feature #/ Wetland Map #
CR 16A	Line 407 West/#2	Open Cut	n/a
State Route (SR) 113	Line 407 West/#3	Bore	n/a
CR 100	Line 407 West/#4	Open Cut	n/a
CR 101	Line 407 West/#5	Open Cut	n/a
CR 102	Line 407 West/#6	Bore	n/a
CR 17	Line 407 West/#7	Open Cut	n/a
Knights Landing Ridge Cut/ Riparian Wetland/ Unnamed Drainage Canal	Line 407 West/#8	HDD	OW08, OW07, WF121w, OW01/ L407 Map 14
West Levee Yolo Bypass/ Unnamed Irrigation Canal	Line 407 West/#9	HDD	OW19, OW06/ L407 Map 16
East Levee Yolo Bypass/ Tule Canal	Line 407 West/#10	HDD	OW05/ L407 Map 18
Unnamed Drainage Canal in Farm Field	Line 407 West/#11	Open Cut	OW13/ L407 Map 22
Unnamed Drainage Canal at CR 16	Line 407 West/#12	Open Cut	OW14/ L407 Map 23
Unnamed Drainage Canal at CR 16	Line 407 West/#13	Open Cut	OW15/ L407 Map 23
Sacramento River	Line 407 West/#14	HDD	OW22/ L407 Map 25
Riego Road	Line 407 West/#15	Open Cut	n/a
Unnamed Drainage Canal at Riego Rd.	Line 407 West/#16	Open Cut	NJ04/ L407 Map 26

Feature Name or Type <sup>1</sup>	Project Segment/ Crossing #	Proposed Crossing Method <sup>2</sup>	Wetland Feature #/ Wetland Map #
Powerline Road/ Unnamed Irrigation Canal	Line 407 West/#17	Bore	OW46/ L407 Map 27
Riego Road/ Unnamed Drainage Canal	Powerline Road Distribution Feeder Main (DFM)/#1	Bore	OW122/ L407 Map 27
North Drainage Canal	Powerline Road DFM/#2	HDD	OW44/ L407 Map 28
Unnamed Irrigation Canal at Powerline Road	Powerline Road DFM/#3	Bore	OW38/ L407 Maps 29,30
Unnamed Drainage Canal at Powerline Road	Powerline Road DFM/#4	Open Cut	OW134/ L407 Map 31
Unnamed Irrigation Canal at Powerline Road	Powerline Road DFM/#5	Bore	OW31/ L407 Map 33
West Elverta Road	Powerline Road DFM/#6	Bore	n/a
Unnamed Irrigation Canal at Riego Road	Line 407 East/#1	Bore	OW120/ L407 Map 36
North Drainage Canal	Line 407 East/#2	Bore	OW131/ L407 Map 36
Unnamed Irrigation Canal at Riego Road	Line 407 East/#3	Bore	OW110/ L407 Map 37
SR 70/99/ Unnamed Drainage Canals	Line 407 East/#4	HDD	OW104, OW101/ L407 Map 38
North Main Canal	Line 407 East/#5	Bore	OW129/ L407 Map 39
Pacific Avenue	Line 407 East/#6	Open Cut	n/a

Feature Name or Type <sup>1</sup>	Project Segment/ Crossing #	Proposed Crossing Method <sup>2</sup>	Wetland Feature #/ Wetland Map #
Unnamed Drainage Canal at Riego Road	Line 407 East/#7	Open Cut	OW128/ L407 Map 40
Unnamed Drainage Ditch at Riego Road	Line 407 East/#8	Open Cut	OW127/ L407 Map 41
Seasonal Wetlands	Line 407 East/#9	Open Cut	WF164e, WF162e, WF161e, WF160e, WF159e, WF158e, WF166e, WF157e/ L407 Maps 41, 42
East Levee Road/ Steelhead Creek/ Western Pacific Railroad/ Seasonal Wetland	Line 407 East/#10	HDD	OW176, WF094e/ L407 Maps 42, 43
Seasonal Wetland	Line 407 East/#11	Open Cut	WF155e/ L407 Map 43
Pleasant Grove Road	Line 407 East/#12	Open Cut	n/a
Vernal Pool/ Vernal Swale	Line 407 East/#13	Bore	WF120e, WF119e/ L407 Map 43
Seasonal Wetland	Line 407 East/#14	Open Cut	WF154e/ L407 Map 44
Locust Road	Line 407 East/#15	Open Cut	n/a
Seasonal Wetland	Line 407 East/#16	Open Cut	WF060e/ L407 Map 45
Seasonal Wetland	Line 407 East/#17	Open Cut	WF061e/ L407 Map 45
Seasonal Wetland	Line 407 East/#18	Open Cut	WF062e/ L407 Map 46
Seasonal Wetland	Line 407 East #19	Open Cut	WF179e/ L407 Map 46
Seasonal Wetland	Line 407 East/#20	Open Cut	WF059e/ L407 Map 46
Brewer Road/ Seasonal Wetland	Line 407 East #21	Bore	WF057e/ L407 Map 46

Feature Name or Type <sup>1</sup>	Project Segment/ Crossing #	Proposed Crossing Method <sup>2</sup>	Wetland Feature #/ Wetland Map #
Seasonal Swale	Line 407 East/#22	Open Cut	WF114e/ L407 Map 47
Seasonal Wetland	Line 407 East/#23	Open Cut	WF144e/ L407 Map 47
Riparian Wetland	Line 407 East/#24	Open Cut	WF054e/ L407 Maps 47, 48
Seasonal Swale	Line 407 East/#25	Open Cut	WF050e/ L407 Map 49
Venal Swale/ Seasonal Swale/ Seasonal Wetland/ Vernal Pool	Line 407 East/#26	HDD	WF118e, WF141e, WF048e, WF043e/ L407 Map 49
Seasonal Wetland	Line 407 East/#27	Open Cut	WF048e/ L407 Map 50
Seasonal Wetland/ Seasonal Swale	Line 407 East/#28	Open Cut	WF029e, WF030e/ L407 Map 51
Curry Creek/ Vernal Pool/Vernal Swale	Line 407 East/#29	HDD	OW55, WF180e, WF032e, WF033e/ L407 Map 52
Seasonal Swales	Line 407 East/#30	Open Cut	WF174e, WF173e/ L407 Map 53
Vernal Pool	Line 407 East/#31	Narrow ROW to Avoid	WF167e/ L407 Map 53
Curry Creek/ Vernal Pool Complex	Line 407 East/#32	HDD	WF009e, WF018de, WF011e, WF017e, WF182e, WF183e, WF012e, WF014e/ L407 Maps 53, 54
Seasonal Swale	Line 407 East/#33	Open Cut	WF002e/ L407 Map 54
Seasonal Wetland	Line 407 East/#34	Open Cut	WF007e/ L407 Map 55

<sup>&</sup>lt;sup>1</sup> Final crossing locations subject to change prior to construction.

<sup>&</sup>lt;sup>2</sup> Crossing methods will be finalized in coordination with landowners and the appropriate agencies and all permits and easements will be obtained prior to construction. Proposed crossing methods are subject to change if permits cannot be obtained to open cut features.

Jacking is similar to boring except that an open-ended casing is forced, or jacked through, as opposed to drilling. Soils are then removed from the casing. The remainder of the installation procedure is identical to that described for boring.

#### Horizontal Directional Drill

HDD utilizes a hydraulically powered horizontal drilling rig mounted on a portable steel skid. Support equipment includes a drilling mud tank and a power unit for the hydraulic pumps and mud pumps. The variable-angle drilling unit is adjusted to the proper design angle for the particular bore, and the first and smallest of the cutting heads begins the bore at the surveyed entry point in a small pit on the surface. The first section of drill stem has an articulating joint near the drill cutting head that can be controlled by the bore operator. Successive drill stem sections are added as the drill head makes its way under the crossing. Once the drill head reaches the midpoint and deepest point of the crossing, the drill head is articulated slightly by the operator to begin its upward climb toward the exit point. Once through, a succession of larger cutting heads and reamers are pulled and pushed through the bore hole until it is the appropriate size for the pipeline.

During the HDD, drilling mud is pumped under high pressure through the drill stem to rotate the cutting head and return the soil cuttings to the small pit at the surface entry point. The mud is pumped from this small pit to a processing unit where the cuttings are removed and the mud reused. In certain areas, the geologic strata above the bore may be weak and/or unconsolidated and the high pressure of the drilling mud may result in a fracture of these strata, allowing drilling mud to rise to the surface. The boring operation is stopped immediately when this occurs. This situation is termed a "frac-out" and is usually resolved by reducing the mud system pressure or increasing the mud viscosity.

While the bore is occurring, special armor-coated pipe sections to be pulled through the crossing are strung on pipe supports in the extra workspace along the edge of the ROW, welded, and the joints are coated. Once the bore hole is the correct diameter, a pulling head is welded on the end of this pipeline section, and the pipe is pulled through the bore until it surfaces on the other side. Bulldozers with sidebooms and slings support the pipe as it is slowly pulled through the bore hole. The completed bored crossing is then connected to the trenched pipeline, and the trench tie-in sites are backfilled.

#### Project Access

The main travel routes that will be used for construction access along Line 406 will include County Road (CR) 85, CR 87, CR 88A, CR 17, CR 19, and assorted smaller roads on the east side of I-5. Travel routes that will be used for construction access along Line 407 will include CR 16, CR 16A, CR 17, Baseline Road, Riego Road, and Powerline Road. Streets and roads perpendicular to these main routes that may also be used to access the project area include Watt Avenue, West Elverta Road, Walerga Road, SR 70/99, and SR 113. Access to the Yolo Bypass may be available from CR 16 adjacent to Grays Bend and the western Yolo Bypass levee road. The primary access for equipment will be along the PG&E ROW or via temporary bridges across canals or other water features. No new roads are expected to be required for the project, though

improvements may need to be made to some of the approaches at road or waterbody crossings such as blading or gravelling.

Short-duration traffic control and small-segment lane closures may occur along Baseline Road, Riego Road, and Powerline Road. The California DOT and the counties of Placer, Sutter, Sacramento, and Yolo will be consulted and all required approvals secured prior to construction activities occurring within any roadways.

## Staging Areas

The primary staging areas for vehicles, equipment, materials, and other supplies required for the construction of the pipeline and regulator stations will be on the project ROW within the temporary and permanent easements. If the construction contractors choose to stage materials and/or equipment off of the ROW, they will be responsible for securing suitable space in a commercial yard. While these areas have not been identified, it is expected that staging would require a space of approximately 300 feet by 200 feet. Identification of staging areas will include any necessary environmental reviews and surveys, and notifications to and approvals from all required regulatory agencies.

## Additional Work Space

Additional ROW space may be required in areas such as directionally drilled crossings, bore locations, ROW access roads, and as needed for laydown of project materials. During HDD operations, up to 125 feet of additional space is typically needed on the drill entry side, adjacent to the ROW, for a length of 200 feet for the rig setup, mud tanks, and power units. On the exit side of the crossing, an additional 50-foot-wide strip, approximately 1.2 times the length of the crossing, is typically needed to string, weld, and coat the pipe section to be pulled through the drilled crossing. Extra workspaces will be shown on design drawings prior to construction. Based on draft design drawings, acreages of the proposed extra workspaces have been calculated and are included in the summary of temporary impacts in this report (see Section 7). Procedures for identifying and approving additional extra workspace that may be requested by the pipeline contractor will include any necessary environmental reviews and surveys, and notifications to and approvals from all required regulatory agencies.

### Pipe Storage Yards

Pending successful negotiations, two locations have been identified for potential pipe storage yards. The Arbuckle Yard (owned and operated by Northern Truck and Crane, Inc.) is south of the town of Arbuckle near the intersection of Old Highway 99W and Eddy Road, and the Woodland Yard is north of the City of Woodland near the intersection of Best Ranch Road and CR 100B. The yards were selected based upon their proximity to the project, major highways, and railroad spurs. Both potential pipe storage yards have rail access and consist of active storage yards or previously disturbed areas that were used for equipment storage or factory operations. Pipe will be delivered by rail to these pipe storage yards in 80-foot joints. The Woodland yard will require grading and fencing prior to use. Soil contamination tests will be performed prior to utilizing the yards as necessary to establish a baseline. The Arbuckle Yard is currently in use as a commercial pipe storage yard and will not need any improvements.

The Arbuckle Yard will be utilized during the Line 406 project and is required from January 2009 to June 2010. The total square footage to be temporarily impacted by the Arbuckle yard is 181,962 square feet. The Woodland yard will be utilized from the Line 407 East and West projects and is required from January 2010 to June 2013. The total square footage to be temporarily impacted by the Woodland yard is 277,049 square feet.

## Water Sources and Disposal

Water will be used for HDD operations, hydrostatic testing, and dust control. Traditional sources include public/private water systems via fire hydrants, waterways (canals, creeks, or rivers), or water brought in by truck or storage tanks. Potential sources have been identified and are provided in Table 2. Final sources will be determined after design drawings are completed and hydro test procedures are detailed.

Water utilized in hydrostatic testing will be disposed of using one or more of the following methods: Discharge into sanitary sewer systems, storm drains, drainage ditches, creeks, or rivers (carbon filtering or other form of water conditioning may be required). The method used will be determined by the availability and capacity of the systems in the area, requirements of governing agencies, and condition of the water after hydrostatic testing.

#### **CONSTRUCTION SCHEDULE**

Construction of the Line 406 and Line 407 Pipeline Project is scheduled to begin in spring 2009, and may continue through 2012, depending on load growth in the project area. Line 406 will be constructed in 2009. The Line 407 East, Line 407 West, and Powerline Road DFM segments are scheduled to be constructed as dictated by the added load on the transmission system. Current projections are that Line 407 East and the Powerline Road DFM will be constructed between 2009 and 2010. Line 407 West is projected to be constructed between 2010 and 2012.

In the Line 407 East and Powerline Road DFM segments where rice fields provide habitat for the GGS, construction will be conducted between May 1 and October 1, within the work windows outlined by the USFWS. If sensitive environmental resources such as nesting birds are encountered in preconstruction surveys or during construction, construction scheduling in those identified portions of the project may be modified to prevent impacts to sensitive species or sensitive habitat. With the exception of the HDD, construction is expected to be conducted 10 hours per day, 6 days per week, depending on the schedule for the particular phases of construction. HDD operations typically run 24 hours per day to avoid stoppages that may result in the collapse of the hole.

**Table 2: Potential Water Sources** 

Water Source	Location	Line Segment
Natural waterway	Knights Landing Ridge Cut	407 West
Natural waterway	Yolo Bypass	407 West
Natural waterway	Yolo Bypass	407 West
Natural waterway	Sacramento River	407 West
Fire hydrant	Near intersection of Fiddyment and Baseline roads	407 East
Irrigation canal	Northeast corner of West Elverta and Powerline roads	407 East
Irrigation canal	Northeast corner of West Elverta and Powerline roads	Powerline Road Distribution Feeder main
Irrigation canal	Near tie-in of Line 400/401 and Line 406; runs perpendicular to right-of-way	Line 406

#### OPERATIONS AND MAINTENANCE

Routine maintenance along the majority of the pipeline will consist of quarterly to annual patrolling (e.g., foot or aerial patrol), cathodic protection, and surveys. PG&E will maintain a 50-foot-wide permanent easement along the length of the project, with the exception of the Powerline Road DFM, which will have a 35-foot-wide permanent easement. Vegetation maintenance will be performed as needed to maintain a 30-foot-wide corridor centered on the pipe that is free of deep-rooted plants. Because the majority of the route is grassland and row crops or rice fields, very few areas are expected to require vegetation maintenance by PG&E.

## 3. DESCRIPTION OF ACTION AREA

The project action area includes the ROW and the full extent of additional space that may be directly or indirectly affected by project construction. This includes a 100-foot ROW consisting of 50 feet of temporary construction workspace and 50 feet of permanent easement for the 30-inch segments of pipeline, and a 60-foot ROW consisting of 25 feet of temporary construction workspace and 35 feet of permanent easement for the 10-inch segment of pipeline, in addition to all extra workspace areas necessary for laydown of materials, maneuvering of construction vehicles, and access to and from the ROW. The action area also includes areas outside of the ROW that support special-status species that could potentially be affected by project construction activities if significant amounts of contaminants, sedimentation, noise, or air pollution are carried beyond the ROW. These areas include nesting trees within 0.25 mile (1320 ft.) of the ROW, vernal pools within 250 ft. of the ROW, GGS upland habitat within 250 ft. of the ROW, and water up to 1000 ft. downstream of the project ROW that has the potential to support special-

status fish, critical habitat, or EFH for chinook salmon. It is not anticipated that direct or indirect effects resulting from project construction or operation will extend beyond this action area.

To delineate the project action area, local topography, hydrology, special-status species populations, and potential project effects were considered. The topography of the project area is relatively flat with the exception of the Dunnigan Hills, which have rolling hills. Water features in the project area that extend the action area beyond the ROW include the Sacramento River, the Yolo Bypass and Tule Canal, Knights Landing Ridge Cut, Goodnow Slough, Hungry Hollow Canal, Steelhead Creek, Curry Creek, a large matrix of irrigation canals in the Line 407 East and Line 407 West project segments, seasonal wetland features in the Dunnigan Hills, and vernal pools and swales in the Line 407 East project segment.

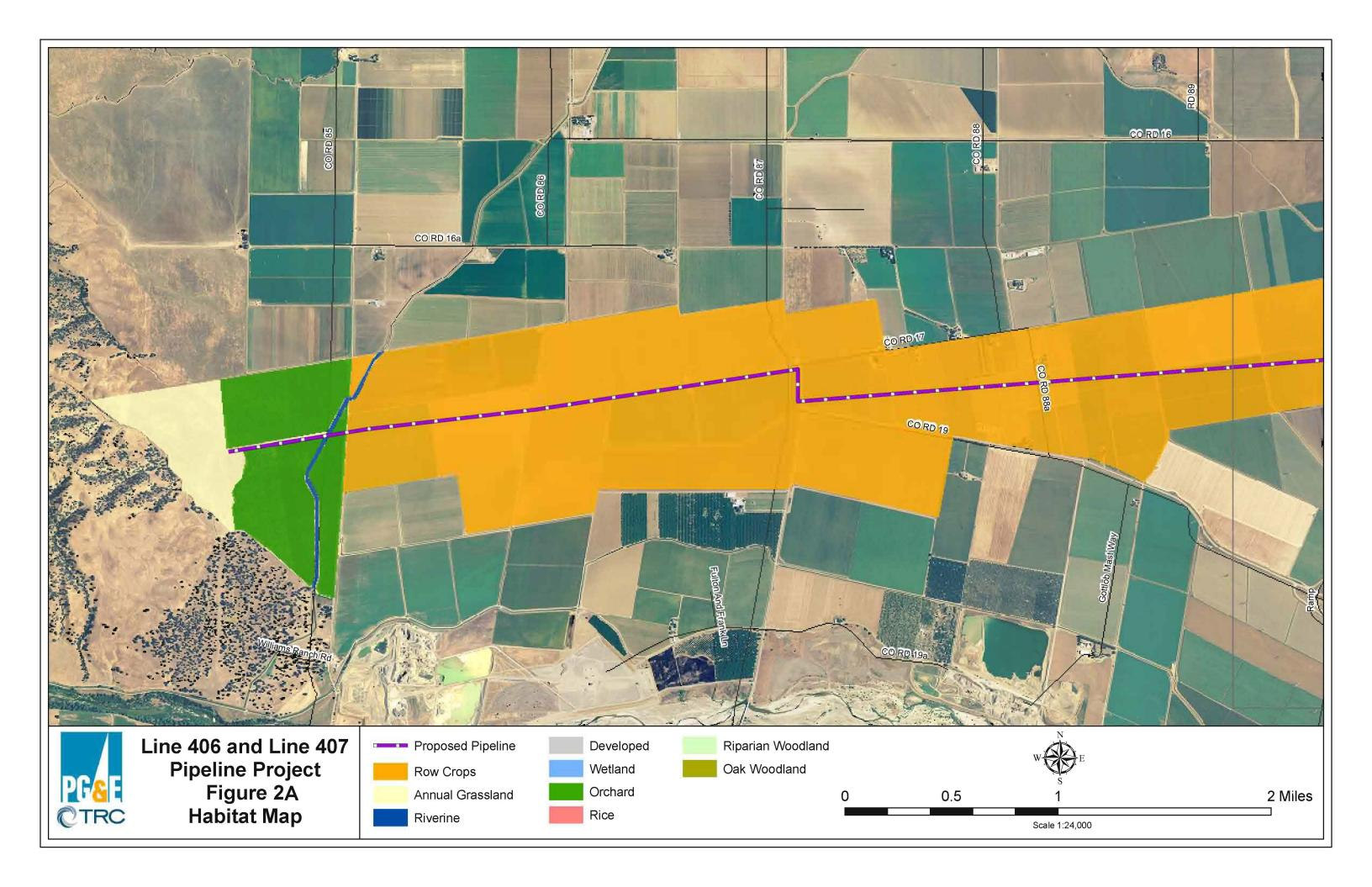
#### **VEGETATION COMMUNITIES AND HABITAT TYPES**

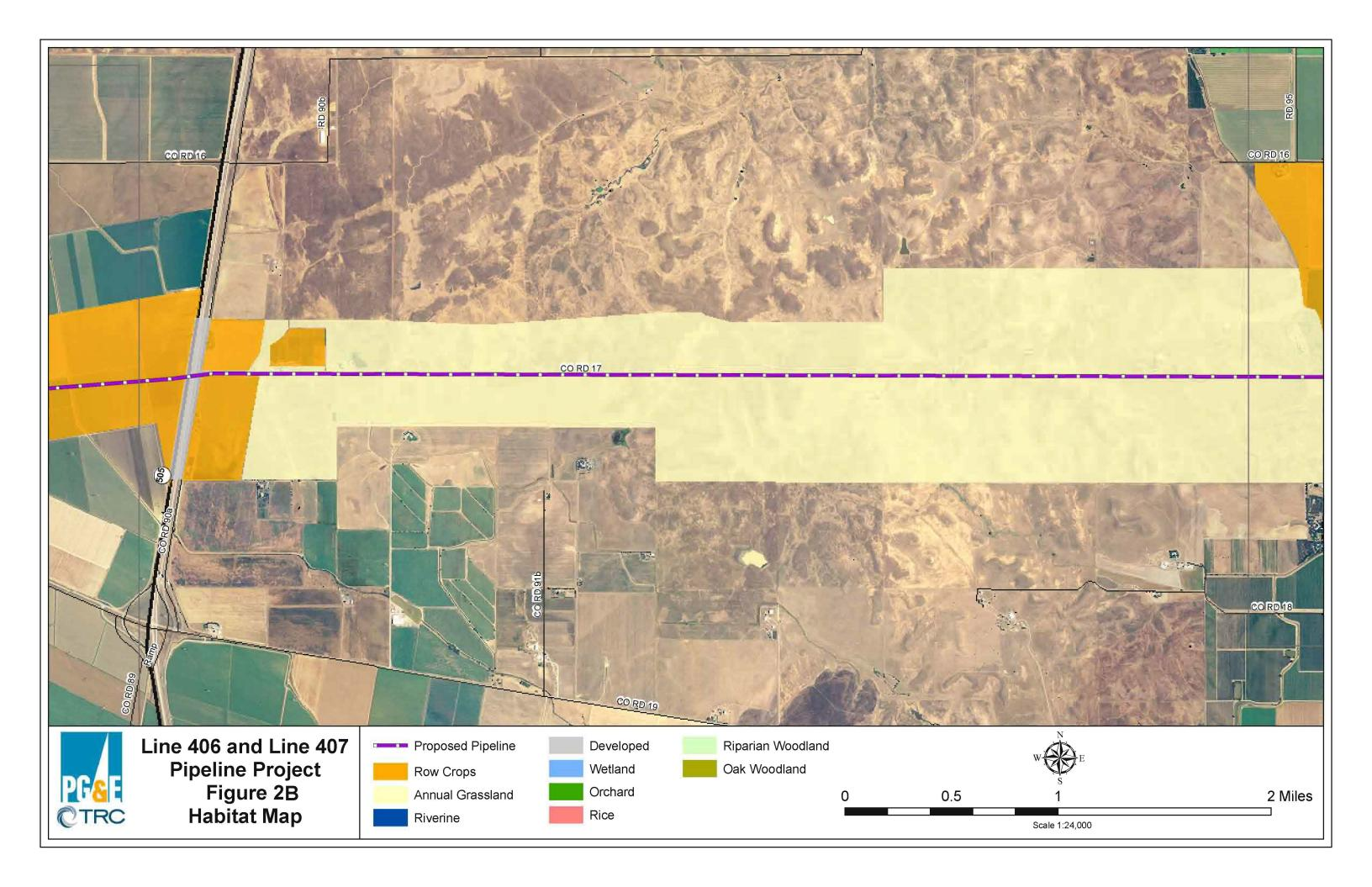
Plant communities and habitat types were mapped within a 1,000-foot study area centered on the proposed alignment of the pipeline. This study area was intended to cover all ROW adjustments, extra workspaces, and minor alignment modifications. Preconstruction surveys may be required to identify the location of special-status species habitat outside of the 1,000-foot study area but within the action area (e.g., nesting trees with active nests). Figures 2A-2G show the habitat characterization of the study area. The habitat types that were identified in the study area are described in detail below, based on Holland's *Preliminary Descriptions of the Terrestrial Natural Communities of California* (1986) and the California Department of Fish and Game's *California Wildlife Habitat Relationship System* (2006b).

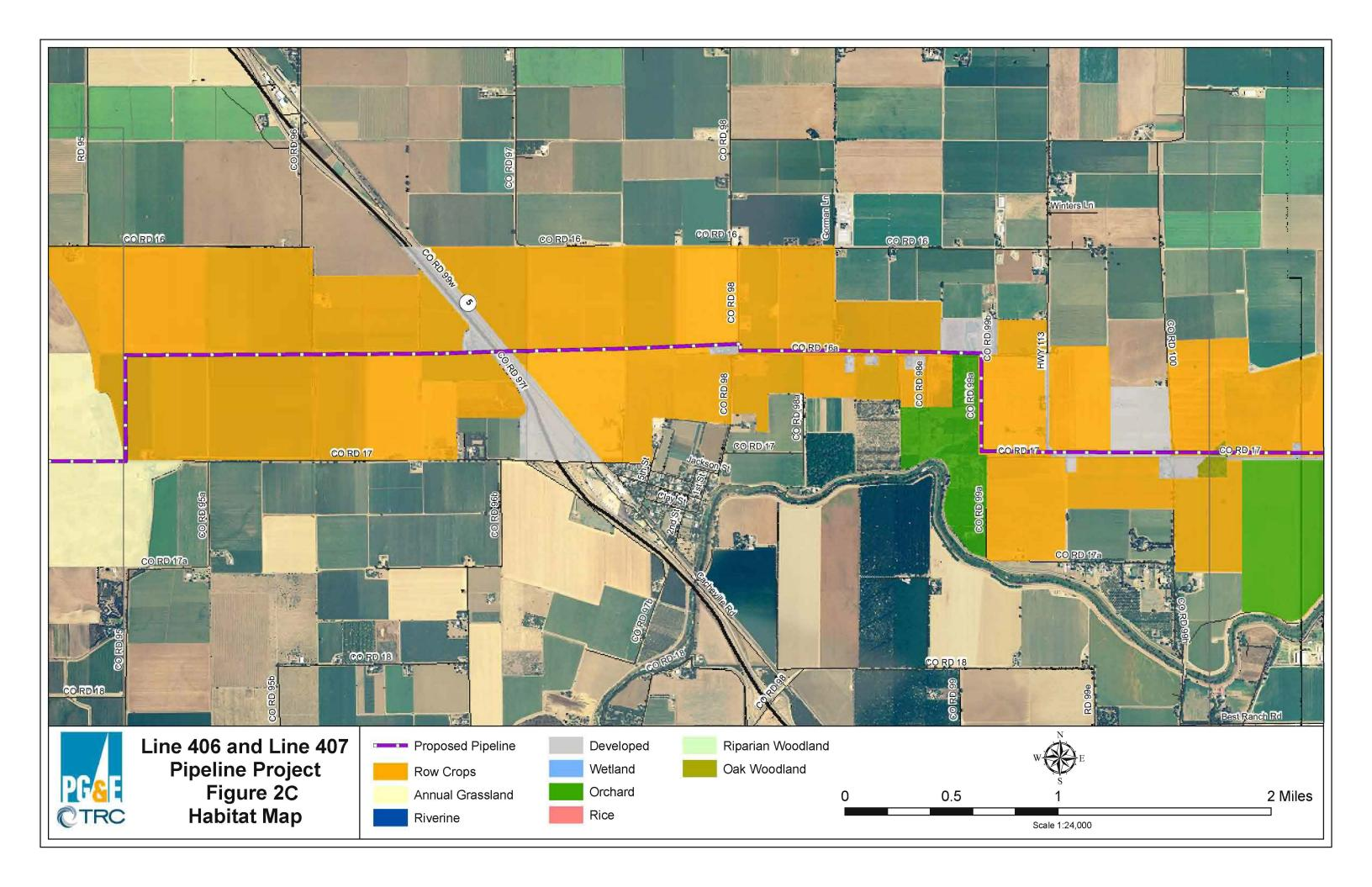
## **Agricultural Lands**

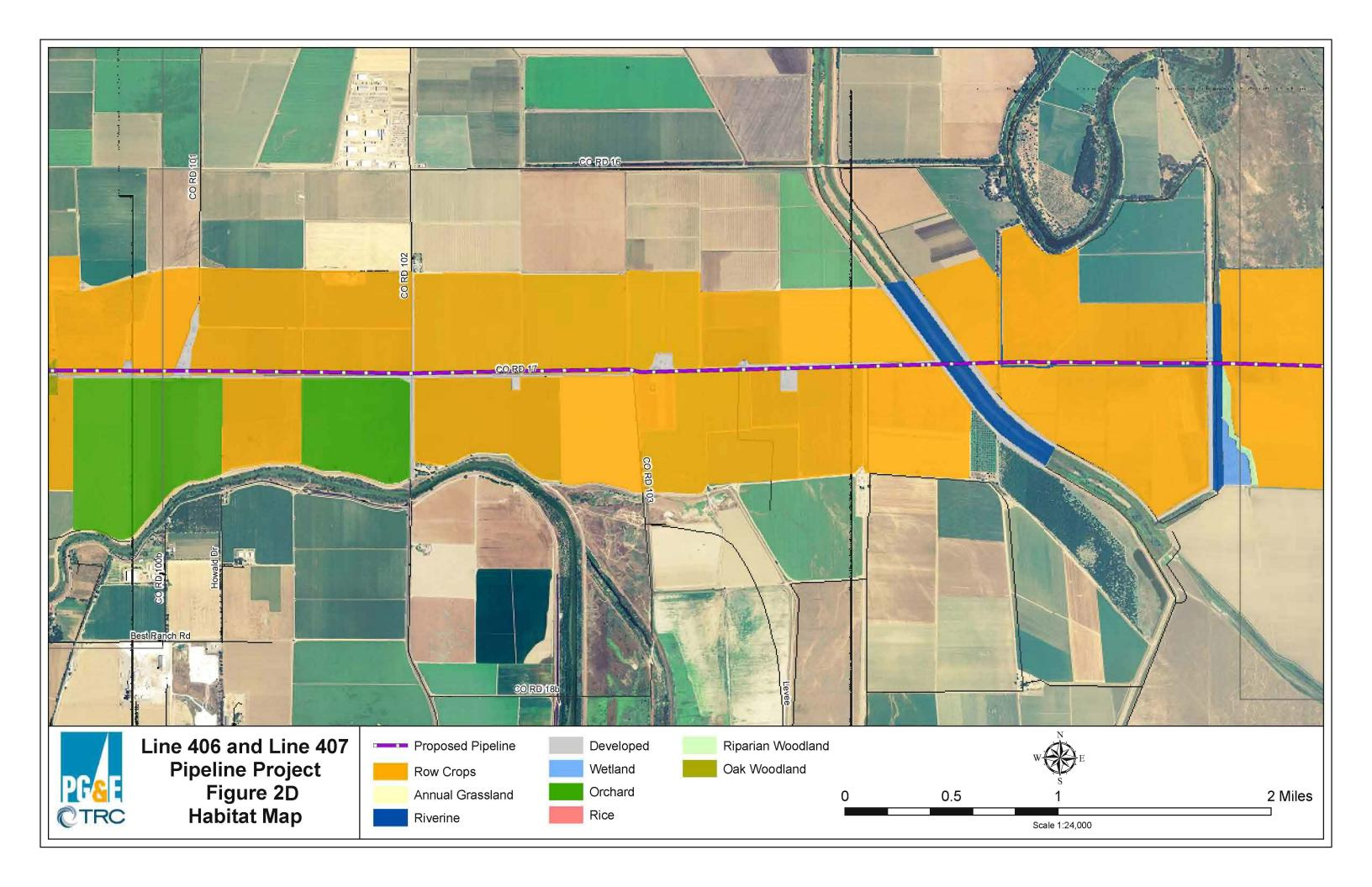
Agricultural production in the project area includes orchards, row crops, and rice fields. Orchards can be found in the western portion of the Line 406 segment west of I-505, and in the Line 407 West segment west of the Sacramento River. Row crops exist predominantly in the Line 406 and Line 407 West segments, though small plots of row crops can also be found in the Line 407 East segment. Rice fields exist in the Line 407 West and Line 407 East/Powerline Road DFM segments within the Natomas Basin between the Sacramento River and Steelhead Creek.

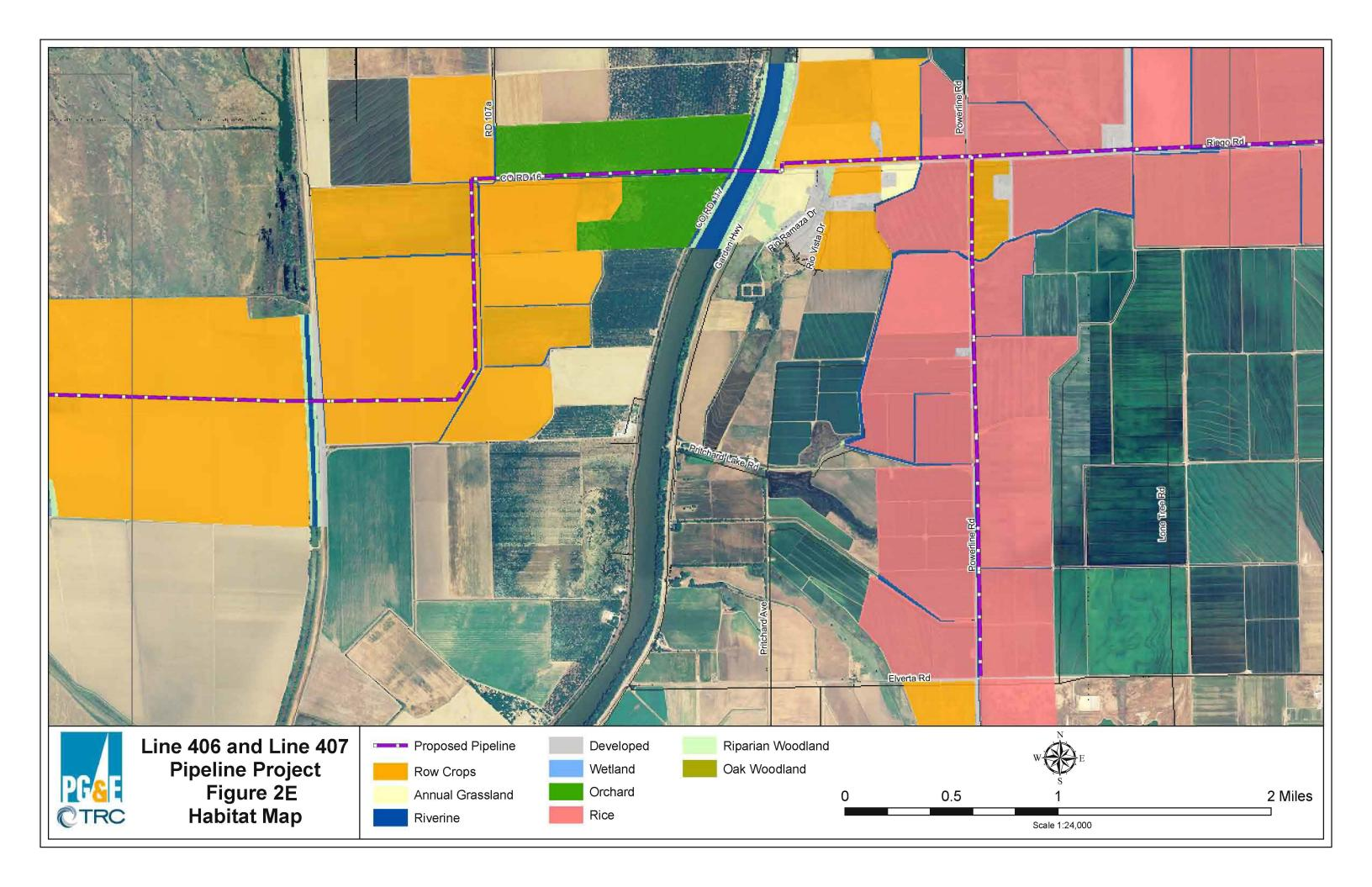
Agricultural fields provide habitat for a number of special-status species that have become accustomed to the consistent disturbance associated with farming. Swainson's hawk and other raptor species utilize agricultural fields for foraging and may nest in adjacent trees where prey is abundant. There are numerous CNDDB records for Swainson's hawk within 0.25 mile of the Line 406 and Line 407 project alignment. Mountain plovers (*Charadrius montanus*) often utilize freshly plowed fields for foraging, and northern harriers have been observed foraging over agricultural fields in the project area. Other resident and migratory avian species also forage and nest in or adjacent to agricultural areas. Canals associated with agriculture and other aquatic habitat such as that found in rice provide foraging, breeding, cover, and basking habitat for the GGS.

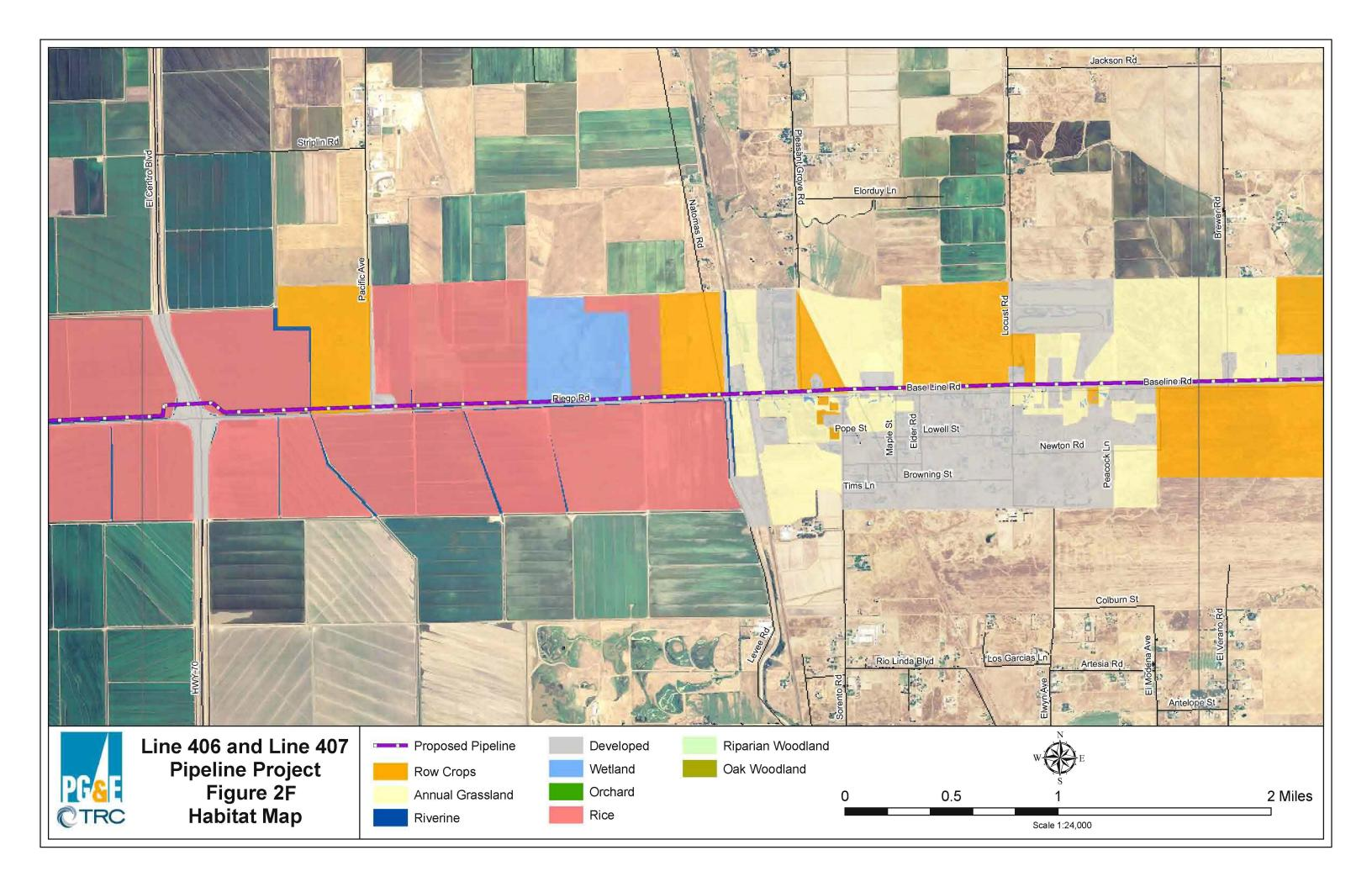


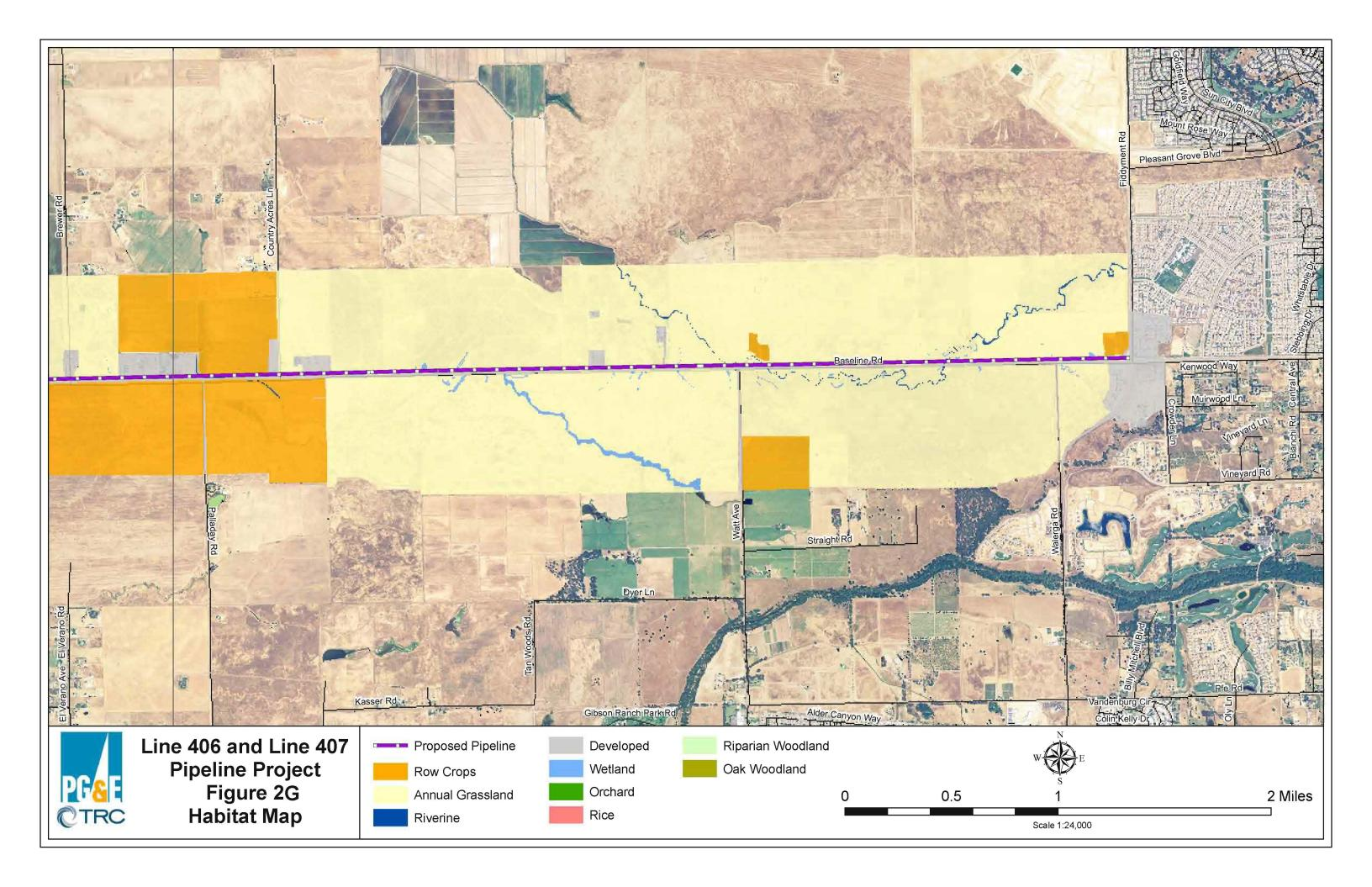












#### **Annual Grasslands**

Grasslands in California are characterized by a diverse composition of native and introduced species of grasses, native wildflowers, and weedy annual forbs. In central California, grasslands occur on coastal terraces, valleys, and hillsides in areas where soil moisture is adequate in spring to support grasses and other shallow-rooted plants but generally becomes too dry in the summer to support woodlands. Characteristic species of annual grassland habitat include wild oat (*Avena spp.*), soft chess (*Bromus mollis*), wild rye (*Lolium perenne*), lupine (*Lupinus spp.*), owl's clover (*Orthocarpus densiflorus*), redstem filaree (*Erodium cicutarium*), and burclover (*Medicago hispida*).

Plant species inhabiting the annual grassland within the study area include silver European hairgrass (*Aira caryophyllea*), annual oatgrass, star-thistle (*Centaurea solstitialis*), bindweed (*Convolvulus arvensis*), nit grass (*Gastridium ventricosum*), gumplant (*Grindelia* spp.), Fitch's tarweed (*Hemizonia fitchii*), soft chess, Medusa-head grass (*Taeniatherum caput-medusae*), and vinegar weed (*Trichostema lanceolatum*). Much of the grassland has been disced, plowed, and/or graded for various agricultural uses, or has been disturbed as a consequence of urbanization.

Grasslands often provide important habitat for a variety of wildlife species. Raptors, including red-tailed hawk (*Buteo jamaicensis*), Swainson's hawk, white-tailed kite (*Elanus leucurus*), barn owl (*Tyto alba*), American kestrel (*Falco sparverius*), northern harriers, and others commonly use open grassland areas for foraging purposes, while species such as western meadowlark (*Sturnella neglecta*) and burrowing owl (*Athene cunicularia*) use open grassland areas for nesting. Reptiles that commonly breed within grassland habitat include western fence lizard (*Sceloporus occidentalis*), gopher snake (*Pituophis melanoleucus*), and western rattlesnake (*Crotalus viridis*). Mammals in grassland include the coyote (*Canis latrans*) and California ground squirrel (*Spermophilus beecheyi*).

Annual grasslands exist in the Dunnigan Hills area in the Line 406 project segment and in the Line 407 East project segment east of Steelhead Creek. Grasslands with ephemeral creeks in the Dunnigan Hills may provide habitat for the American badger (*Taxidea taxus*), California tiger salamander (*Ambystoma californiense*) (CTS), and western spadefoot toad, in addition to a number of sensitive raptor species that forage for lagomorphs and other small mammals in the area. Burrowing owls may utilize the extensive network of ground squirrel burrows in the Dunnigan Hills for nesting and rearing of young. Grasslands in the eastern portion of Line 407 East include numerous seasonal wetland features that may support listed vernal pool invertebrate species, but are not likely to support large numbers of burrowing mammals or the avian species that forage on them or utilize their burrows due to a hardpan soil layer that underlies the area and makes burrowing difficult.

#### **Developed/Ornamental**

Developed/ornamental habitat includes commercial and residential development and associated infrastructure, and is commonly landscaped with nonnative ornamental species. Though this habitat type does not typically host many native species, a number of wildlife species commonly utilize developed/ornamental habitat for foraging and roosting, and may even nest in ornamental

trees or under bridges and other urban structures. Species typically associated with the urban environment include scrub jay (Aphelocoma californica), raccoon (Procyon lotor), European starling (Sturnus vulgaris), mockingbird (Mimus polyglottos), house finch (Carpodacus mexicanus), striped skunk (Mephitis mephitis), opossum (Didelphis virginiana), and rock dove (Columba livia). Other bird and bat species may also utilize developed/ornamental habitats for foraging, roosting, and/or nesting.

Developed/ornamental habitat exists throughout the project area, but is concentrated most heavily east of Steelhead Creek where houses and small businesses line Riego and Baseline roads. Developed/ornamental habitat in the rest of the project area is limited to scattered rural development and agricultural structures.

#### Oak Woodland

Oak woodlands can range from very open savanna-type woodlands to oak forests with nearly complete canopies. Denser stands typically grow in valley soils along natural drainages. Tree density decreases with the transition from lowlands to the less fertile soils of drier uplands. Forested oak woodlands usually have thick duff layers, and understory vegetation is often largely absent or typified by deciduous shrubs and herbaceous species.

This woodland type is dominated by a variety of trees, including valley oak (*Quercus lobata*), California sycamore (Platanus racemosa), Hinds black walnut (Juglans hidsii), boxelder (Acer negundo), and blue oak (Quercus douglasii). The understory is dominated by California rose (Rosa californica), poison oak (Toxicodendron diversilobum), everlasting (Gnaphalium spp.), snowberry (Symphoricarpus spp.), and toyon (Heteromeles arbutifolia). Various sorts of wild oats, brome (Bromus spp.), barley (Hordeum vulgare), ryegrass (Lolium spp.), and needlegrass (Nassella spp.) dominate the ground cover.

Oak woodlands in the Central Valley are often found below 2,000 feet adjacent to annual grasslands or agricultural lands. Oaks provide food, cover, and nesting habitat for many species of wildlife. Typical bird species that utilize oak woodlands include European starling, California quail (Callipepla californica), oak titmouse (Baeolophus inornatus), California towhee (Pipilo crissalis), scrub jay, acorn woodpecker (Melanerpes formicivorus), nuthatches (Sitta spp.), western bluebird (Sialia mexicana), red-shouldered hawk (Buteo lineatus), Swainson's hawk, and other raptors. Typical mammals found in oak woodlands include western gray squirrel (Sciurus griseus), bats, mule deer (Odocoileus hemionus), and California ground squirrel.

Two small stands of oak woodland exist in the Line 407 West project segment west of Knights Landing Ridge Cut along CR 17.

## Riparian Woodland

Riparian habitat supports a great diversity of natural communities that provide foraging and nesting opportunities for special-status species, and is often associated with areas that experience flooding from the adjacent waterways. Trees and shrubs in riparian communities are tolerant of these seasonal flooding and high groundwater conditions, and include valley oak and Fremont

cottonwood (*Populus fremontii*) within the project area. Understory conditions are highly variable, but can include annual grasses or emergent wetland vegetation. Understory shrubs may include assorted willow (*Salix* spp.), poison oak, California blackberry (*Rubus ursinus*), Himalayan blackberry (*Rubus discolor*), California rose, and elderberry shrubs, the host plant of the valley elderberry longhorn beetle (*Desmocerus californicus dimorphus*) (VELB).

Riparian woodlands provide abundant food, cover, and breeding sites for wildlife in close proximity to water. These factors and the structural diversity of riparian woodland are largely responsible for the high productivity of this habitat. Bird species commonly found in this habitat include black phoebe (*Sayornis nigricans*), California quail, mourning dove (*Zenaida macroura*), western wood-pewee (*Contopus sordidulus*), California towhee, and song sparrow (*Melospiza melodia*). Riparian woodlands also provide important feeding, resting, and nesting habitat for neotropical migrant songbirds, such as grosbeak (*Pheucticus* spp.), vireo (*Vireo* spp.), warbler (*Phylloscopus* spp.), and flycatcher (*Empidonax* spp.).

Amphibians and reptiles likely to occur in this community include western fence lizard, Pacific tree frog (*Hyla regilla*), California king snake (*Lampropeltis getula californiae*), valley garter snake (*Thamnophis sirtalis fitchi*), and Gilbert's skink (*Eumeces gilberti*). Mammals that are typically found within riparian woodland habitat may include opossum, raccoon, deer mouse (*Peromyscus maniculatus*), broad-footed mole (*Scapanus latimanus*), striped skunk, and gray fox (*Urocyon cinereoargenteus*).

Riparian woodland is primarily found adjacent to the Sacramento River, Yolo Bypass, Knights Landing Ridge Cut, and other larger waterways in the project action area.

## Riverine

The riverine classification includes rivers and canals where water flows continually, as well as intermittently flowing creeks and canals. Riverine habitats tend to occur with contiguous wetlands and upland habitats, and have the potential to support special-status aquatic species, including fish, amphibians, and reptiles. They also provide foraging habitat for a variety of waterfowl, and numerous other species rely on these areas for drinking water. Tricolored blackbird (*Agelaius tricolor*), bank swallow, and burrowing owl may nest along the banks of riverine habitats.

Riverine habitat exists in the Sacramento River, Tule Canal, Knights Landing Ridge Cut, Spangler Canal, Steelhead Creek, Curry Creek, and in several small, unnamed intermittent channels within the project area. Much of the riverine habitat in the project action area experiences seasonal flow, including Knights Landing Ridge Cut, Tule Canal (and Yolo Bypass), Steelhead Creek, and Curry Creek. Riverine habitat with limited seasonal flows is not likely to support special-status fish during the proposed construction periods for the project due to poor water quality and high temperatures, though special-status fish species may occur in these areas during wet months when flows allow the fish access to the project area and water quality is suitable to their survival.

## Wetlands

Wetland habitat in the project area consists of freshwater emergent wetlands, seasonal wetlands and swales, and vernal pools and swales. These different wetland types are described below.

## Freshwater Emergent Wetlands

Many of the irrigation and drainage canals in the project area support freshwater emergent wetlands along their edges, which include species such as cattail (*Typha* spp.), vervain (*Verbena* spp.), yellow nutsedge (*Cyperus esculentus*), tall cyperus (*Cyperus eragrostis*), and floating primrose willow (*Ludwigia peploides*). Steelhead and Curry creeks also support small, narrow bands of freshwater emergent wetland, which become especially apparent in the dry season when water flows subside and only ponded sections of water remain. Canals and freshwater emergent wetlands may support nesting and foraging activities of numerous special-status species, including the northwestern pond turtle, GGS, tricolored blackbird, greater sandhill crane, white-faced ibis, and bank swallow (*Riparia riparia*).

#### Seasonal Wetlands and Swales

Seasonal wetlands and swales are shallow depressions that include three defining characteristics: hydrophytic vegetation, hydric soils, and hydrology (i.e., ponding). These features allow water to pond for a long enough period of time to support hydrophytic vegetation and hydric soils, but do not typically pond water for prolonged periods of time due to permeable soils. Seasonal wetlands in the project area support a number of hydrophytic vegetative species, including iris-leaved rush (*Juncus xiphioides*), Italian ryegrass (*Lolium multiflorum*), yellow nutsedge, dove weed (*Eremocarpus setigerus*), and rabbit's-foot grass (*Polypogon monspeliensis*). These wetland features may provide important reproductive or aestivation habitat for the CTS and the western spadefoot toad, and were delineated in the Line 406 and Line 407 East project segments.

#### Vernal Pools and Swales

Vernal pools and swales are seasonal wetlands that convey and pond water during fall and winter rains, but that do not drain like other seasonal wetland features. They are typically associated with low topographic depressions and soils with an impermeable layer of clay and/or an iron-silica cemented hardpan. Winter rainfall does not penetrate the hardpan layer, causing a pool to form. Germination and growth of annual herbs and grasses begins with the onset of winter rains, and continues as pools fill with water. In the spring, water in the pools begins to evaporate, often leaving behind concentric rings of flowers that encircle the pool.

Vernal pools and swales were delineated within annual grasslands in the Line 407 East project segment, yet support a community distinct from the surrounding grassland community. They provide unique habitats for several endemic California plants and invertebrates, as well as amphibians. Plant species inhabiting vernal pools within the study area include annual hairgrass (Deschampsia danthonioides), dwarf downingia (Downingia pusilla), dove weed, coyote thistle (Eryngium castrense), bractless hedge hyssop (Gratiola ebracteata), toad rush (Juncus bufonius), tidy tips (Layia spp.), white-flowered navarretia (Navarretia leucocephala), American pillwort (Pilularia americana), stalked popcorn flower (Plagiobothrys stipitatus var. micranthus), Sacramento Valley pogogyne (Pogogyne zizyphoroides), and common knotweed

(*Polygonum arenastrum*). Vernal pool invertebrates that may occur in the project area include the vernal pool fairy shrimp, Conservancy fairy shrimp, and vernal pool tadpole shrimp. Vernal pools and swales may also provide habitat for the western spadefoot toad.

## 4. STUDY METHODS AND SPECIES CONSIDERED

## LITERATURE REVIEW

Special-status species lists from the USFWS (USFWS, 2007a and 2008a), National Oceanic and Atmospheric Administration National Marine Fisheries Service (NMFS) (NMFS, 2007a), CNDDB (CDFG, 2007), and any applicable habitat conservation plans including the Natomas Basin Habitat Conservation Plan (NBHCP) were referenced to compile a master list of special-status and sensitive species that could potentially occur in the project action area (see Attachment C for special-status species lists). Aerial photography and geographic information system (GIS) maps were then used to assess the potential for sensitive habitats in the project area. In order to encompass the full extent of the project action area, species lists were compiled for the following USGS 7.5-minute quadrangles (quads):

• Esparto

Bird Valley

Madison

• Zamora

Woodland

Eldorado Bend

Gravs Bend

Knights Landing

• Taylor Monument

Verona

Rio Linda

Pleasant Grove

Citrus Heights

Roseville

Special-status species that were considered include all federally listed threatened and endangered species, candidates for listing, species proposed for listing, species delisted within the last five years, species of concern (NMFS), and species covered by the NBHCP. A special-status species was considered a potential inhabitant of the project action area if its known geographical distribution encompassed any of the 14 quads and its general habitat requirements (e.g., roosting, nesting, or foraging habitat; specific soil type; permanent water source) were present. A list of special-status species with the potential to occur was compiled, and the habitat requirements of each species were considered during focused field surveys and habitat assessments. Figures 3A to 3C show the locations of CNDDB records near the project action area. Table 3 lists the special-status species identified in the literature review, their listing status, habitat association, and potential to occur in the project action area.

A total of eight special-status plant species were found in record searches for the 14 quads that were reviewed and in the NBHCP. Of these, all eight species listed below were ruled out from potentially occurring in the project action area because the action area is out of the species' known range, suitable habitat is absent from the project area, and/or they were not found during focused rare plant surveys of the project area:

- Palmate-bracted bird's-beak (Cordylanthus palmatus), federally listed endangered
- Boggs Lake hedge-hyssop (Gratiola heterosepala), covered by NBHCP

- Delta tule pea (Lathyrus jepsonii spp. jepsonii), covered by NBHCP
- Legenere (Legenere limosa), covered by NBHCP
- Colusa grass (Neostapfia colusana), federally listed threatened, and covered by NBHCP
- Slender Orcutt grass (Orcuttia temuis), federally listed threatened, and covered by NBHCP
- Sacramento Orcutt grass (Orcuttia viscida), federally listed endangered, and covered by NBHCP
- Sanford's arrowhead (Sagittaria sandfordii), covered by NBHCP

Twenty-six special-status wildlife species (or distinct populations of species) were found in record searches within the 14 quads (refer to Table 3). Of these, the following five species were ruled out from potentially occurring in the project action area because the action area is out of the species' known range, suitable habitat is absent from the project area, and/or they were not found during focused surveys of the project area:

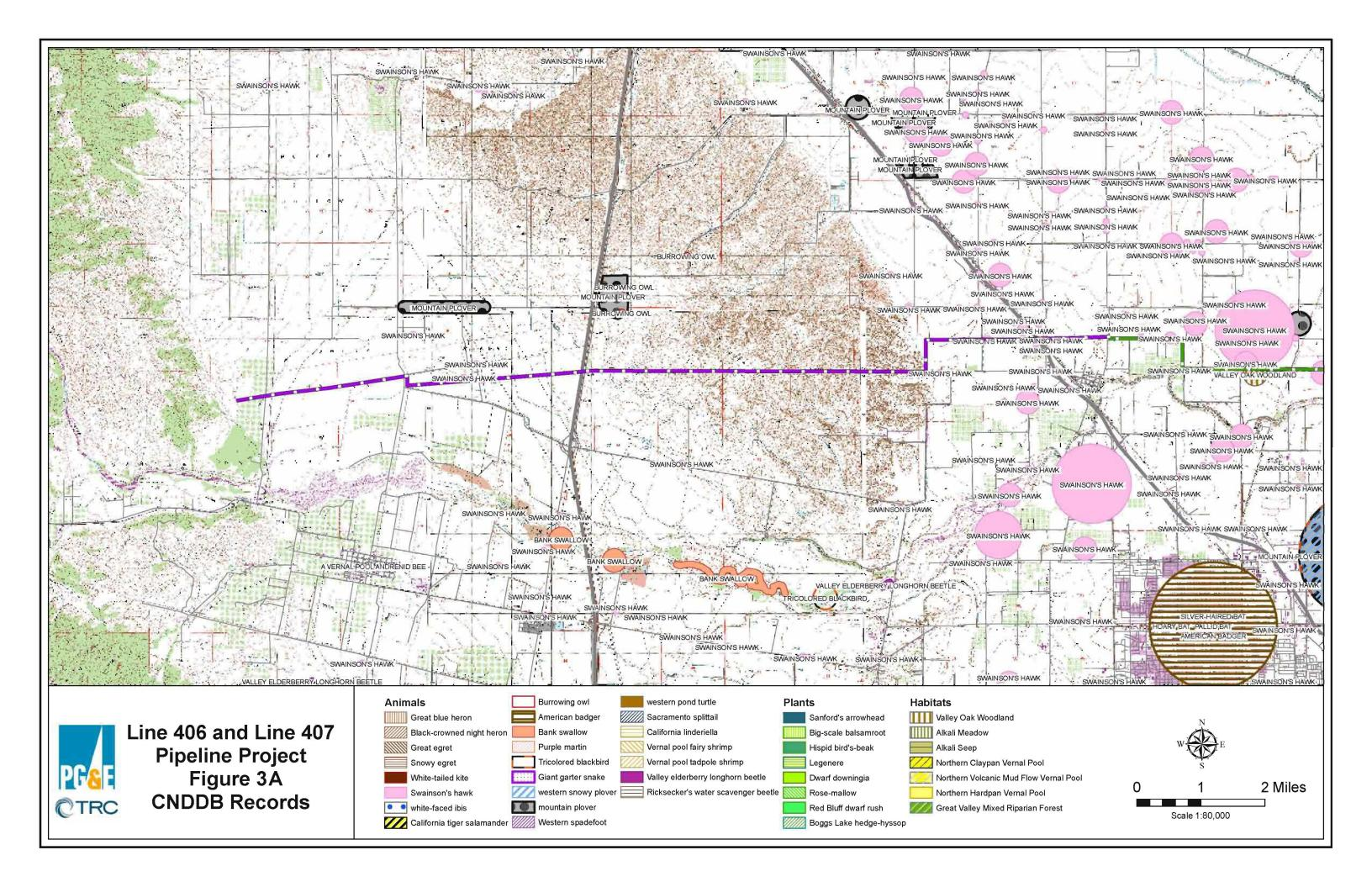
- Midvalley fairy shrimp (Branchinecta mesovallensis), covered by NBHCP
- Delta green ground beetle (*Elaphrus viridis*), federally listed threatened
- California freshwater shrimp (Syncaris pacifica), federally listed endangered
- Delta smelt (Hypomesus transpacificus), federally listed threatened
- California red-legged frog (Rana aurora draynonii), federally listed threatened

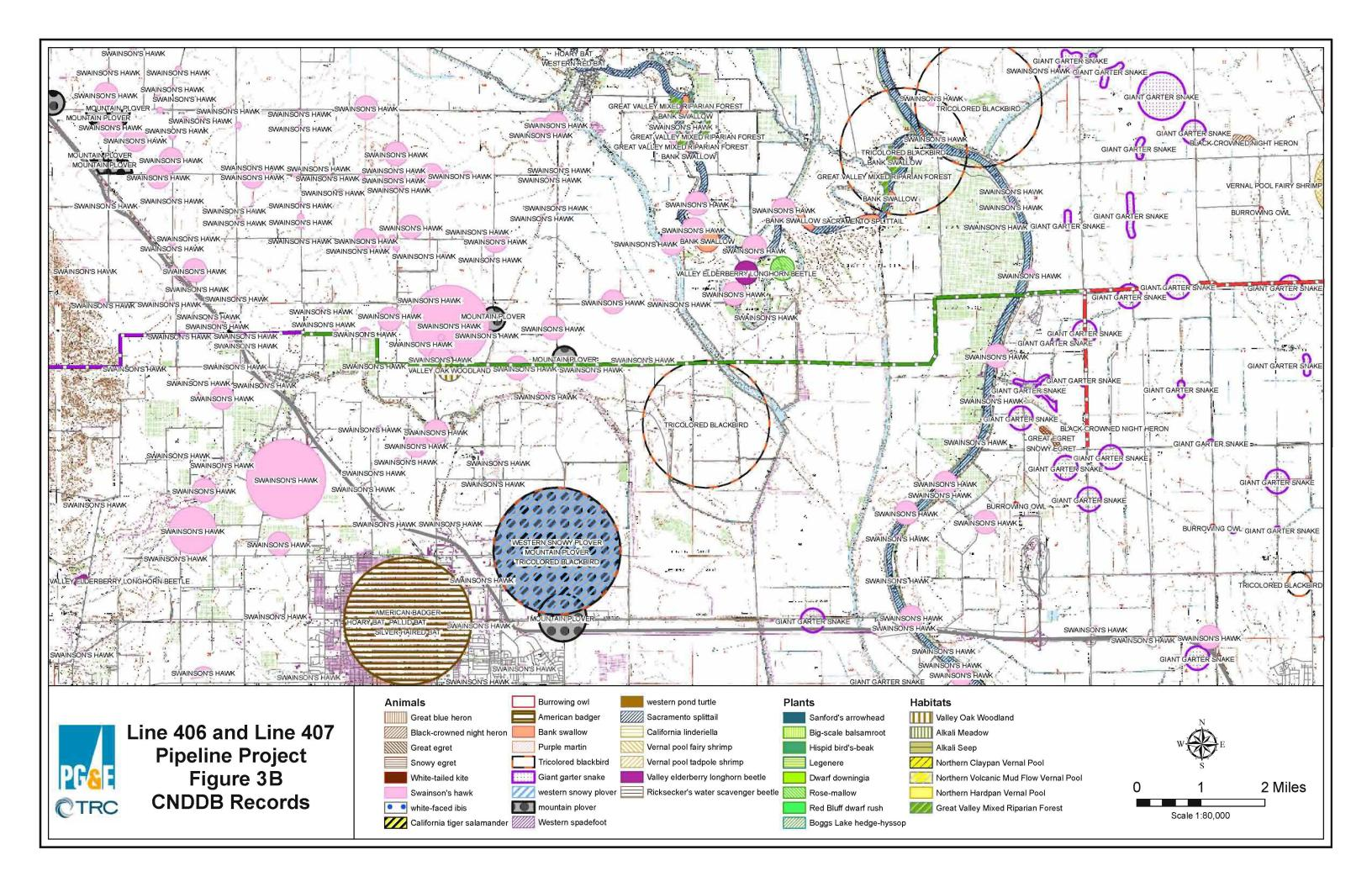
## **CONSULTATION TO DATE**

John Baker of the NMFS Sacramento Area Office was contacted by Benjamin Hart of TRC on August 17 and 24, 2006 in regard to special-status fish species with the potential to exist in the project action area, critical habitat designations, and EFH. Jeff Stuart of the NMFS was contacted by Benjamin Hart of TRC on December 5 and 26, 2007 to verify that the species considered potential inhabitants of the project action area had not changed since the August 2006 discussions with Mr. Baker. Jana Milliken of the USFWS Sacramento Office was contacted by Benjamin Hart of TRC on October 24, 2007 to discuss the 2006 wet-season branchiopod survey completed by Gallaway and potential for listed vernal pool invertebrates to exist in the project area. A letter dated October 29, 2007 was received from the Sacramento Fish and Wildlife Office of the USFWS in response to the Notice of Preparation of a Draft Environmental Impact Report and Notice of Public Scoping Meeting for the Line 406 and Line 407 Project. The letter included a list of species of primary concern to the USFWS, and other projects in the area that may potentially affect species or habitat under their jurisdiction (see Attachment D for a copy of the letter). PG&E and its consultants met with Jana Milliken of the USFWS on January 14, 2008 to discuss the project and concerns of the USFWS in detail.

## FIELD SURVEYS

Preliminary site visits to the project area were conducted to identify sensitive resources in proximity to the project and consisted primarily of driving all accessible roads adjacent to the project route. After initial site visits, biological surveys were conducted in the Line 406 and Line 407 segments within a 1,000-foot survey corridor (approximately 500 feet on either side of the proposed alignment) by PG&E, CH2M HILL, GANDA, TRC, Gallaway, and Helm Biological Consulting.





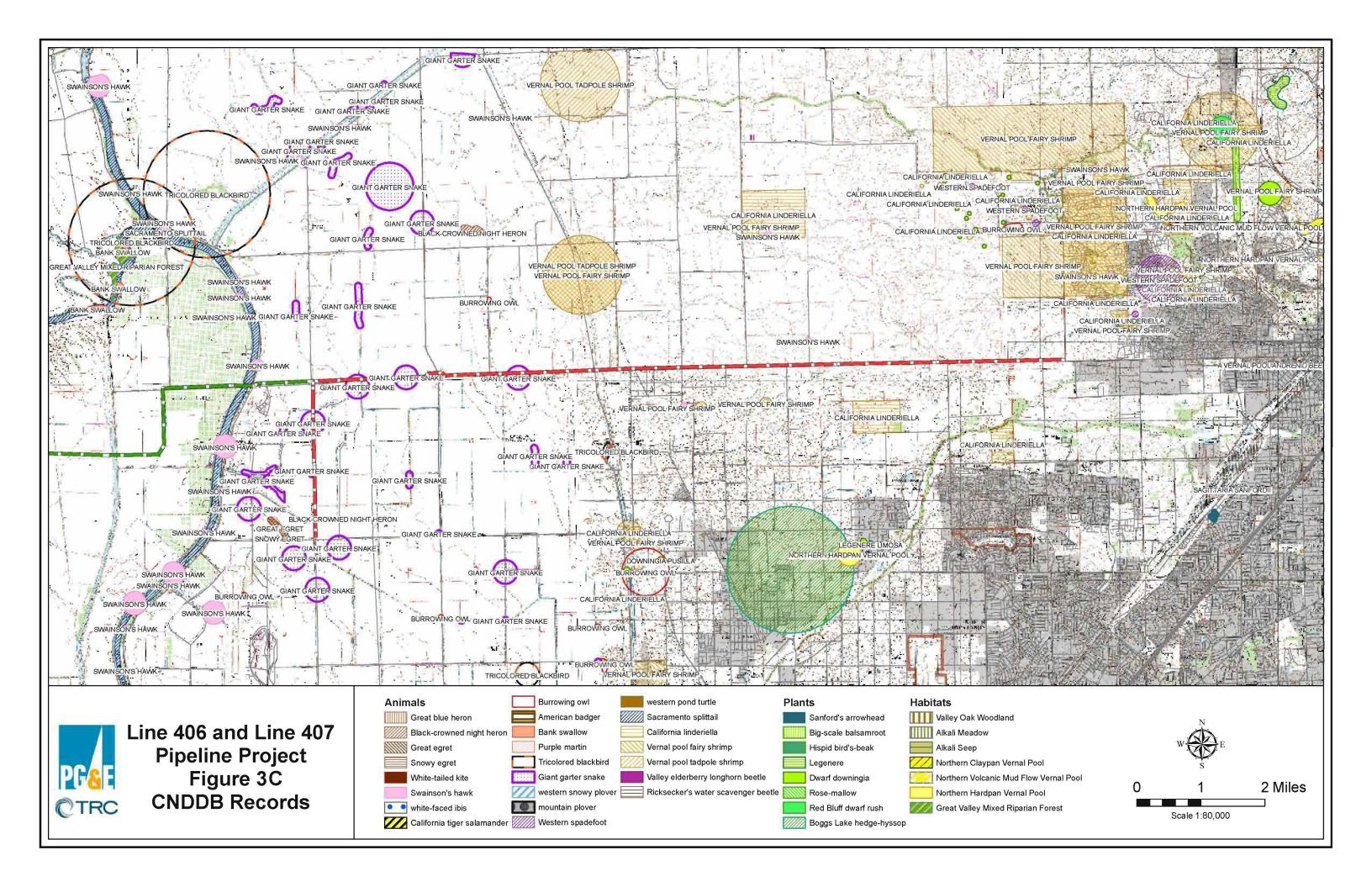


 Table 3: Habitat Associations and Assessment Results for Special-Status Species in the Action Area

Species Listing Status <sup>1</sup>		Habitat Association	Potential to Occur	
Plants				
palmate-bracted bird's-beak (Cordylanthus palmatus)	FE	Chenopod scrub/valley and foothill grassland/alkaline soils	No potential to occur. Was not found during protocol-level surveys.	
Boggs Lake hedge-hyssop (Gratiola heterosepala)	NBHCP	Marshes and swamps/vernal pools/clay	No potential to occur. Was not found during protocol-level surveys.	
delta tule pea (Lathyrus jepsonii spp. jepsonii)	NBHCP	Freshwater and brackish marshes and swamps	No potential to occur. Was not found during protocol-level surveys.	
legenere (Legenere limosa)	NBHCP	Vernal pools	No potential to occur. Was not found during protocol-level surveys.	
Colusa grass (Neostapfia colusana)	FT NBHCP	Large adobe vernal pools	No potential to occur. Was not found during protocol-level surveys.	
slender Orcutt grass (Orcuttia tenuis)	FT NBHCP	Vernal pools	No potential to occur. Was not found during protocol-level surveys.	
Sacramento Orcutt grass (Orcuttia viscida)	FE NBHCP	Vernal pools	No potential to occur. Was not found during protocol-level surveys.	
Sanford's arrowhead (Sagittaria sandfordii)	NBHCP	Marshes and swamps (assorted shallow freshwater)	No potential to occur. Was not found during protocol-level surveys.	
Invertebrates				
conservancy fairy shrimp (Branchinecta conservatio)	FE	Conservancy fairy shrimp inhabit rather large, cool-water vernal pools with moderately turbid water (Eriksen and Belk, 1999) that generally last until June. Populations are known in only eight locations, none of which is in the project action area.	Suitable habitat may exist in eastern portion of Line 407 East. Not found in initial vernal pool invertebrate surveys of project area. <sup>2</sup>	
vernal pool fairy shrimp (Branchinecta lynchi)	FT NBHCP	Habitats vary from small, clear, sandstone rock pools to large, turbid, alkaline, grassland valley floor pools. Most often found in pools measuring less than 0.05 acre, in grass or mud bottomed swales, or basalt flow depression pools in unplowed grasslands.	Suitable habitat exists in eastern portion of Line 407 East. Not found in initial vernal pool invertebrate surveys of project area. <sup>2</sup>	

Species	Listing Status <sup>1</sup>	Habitat Association	Potential to Occur
midvalley fairy shrimp (Branchinecta mesovallensis)	NBHCP	Midvalley fairy shrimp have been found in shallow vernal pools, vernal swales, and various artificial ephemeral wetland habitats in the following California counties: Sacramento, Solano, Yolo, Contra Costa, San Joaquin, Madera, Merced, and Fresno.	Project action area is out of known range of the midvalley fairy shrimp. Not likely to occur.
valley elderberry longhorn beetle (Desmocerus californicus dimorphus)	FT NBHCP	Riparian forests and adjacent upland habitats of California's Central Valley where elderberry shrubs with a diameter of 1 inch at ground level are prevalent.	Elderberry shrubs with valley elderberry longhorn beetle exit holes were observed in the Line 407 West project area during focused surveys. Likely to occur.
delta green ground beetle (Elaphrus viridis)	FT	Preferred habitat is not well understood. Species may prefer more open habitats in the grassland-playa pool matrix where the beetle is found, such as edges of pools, trails, roads, and ditches. Adults may also occur in surrounding grasslands. Larvae may hide under dense vegetation or in cracks in the ground, making them hard to see. To date, the delta green ground beetle has only been found in the greater Jepson Prairie area in south-central Solano County, California.	Project action area is out of known range of the delta green ground beetle. Not likely to occur.
vernal pool tadpole shrimp (Lepidurus packardi)	FE NBHCP	Inhabits vernal pools containing clear to highly turbid water, ranging in size from 54 square feet in the former Mather Air Force Base area of Sacramento County to the 89-acre Olcott Lake at Jepson Prairie.	Suitable habitat exists in eastern portion of Line 407 East. Not found in initial vernal pool invertebrate surveys of project area. <sup>2</sup>
California freshwater shrimp (Syncaris pacifica)	FE	Found only in low-elevation (less than 380 feet) and low-gradient (generally less than 1 percent) streams. Excellent habitat conditions include streams of 12 to 36 inches in depth with exposed live roots of trees such as alder and willow, undercut banks greater than 6 inches with overhanging woody debris or stream vegetation and vines such as stinging nettles, grasses, vine maple, and mint. Historically, the shrimp was probably common in low elevation, perennial freshwater streams in Marin, Sonoma, and Napa counties. Today, it is found in 16 stream segments within these counties.	Project action area is out of range of the species and suitable habitat conditions do not exist in the project action area. Not likely to occur.

Species	Listing Status <sup>1</sup>	Habitat Association	Potential to Occur
Fish			
green sturgeon (southern Distinct Population Segment) (Acipenser medirostris)	FT	Inhabits marine waters for majority of life; spawning takes place in deep, fast-moving water with temperatures between 46 and 57 degrees Fahrenheit (deg. F). Juveniles typically migrate out to sea before the end of their second year, primarily during summer and fall.	Moderate potential to occur in project action area in the Sacramento River.
delta smelt (Hypomesus transpacificus)	FT	Estuarine waters with temperatures ranging from 43 to 82 deg. F, and salinities between 2 and 7 parts per thousand (ppt), but rarely above 18 ppt. Delta smelt spawn in fresh water at temperatures from about 45 to 59 deg. F between February and June. Spawning takes place in dead-end sloughs and shallow edge waters of channels in the western Delta.	While delta smelt are known to occur in the tidally influenced (brackish) lower portions of the Sacramento River and Yolo Bypass approximately 11 miles downstream of the project, suitable habitat conditions are not present in the action area and the action area is out of the species known range. Not likely to occur.
California Central Valley steelhead (Oncorhynchus mykiss)	FT CH	Spawning takes place in fresh water in clean gravel within tributaries to mainstem rivers with temperatures in the range of 59 to 64 deg. F, rarely below 34 or above 81 deg. F. Juvenile steelhead utilize cool, clear, fast-moving permanent streams and rivers where there is ample cover of riparian vegetation or undercut banks, and where invertebrate life is abundant. Juvenile steelhead spend between one and three years in fresh water before smolting and migrating to sea. Adults spend between one and four years at sea before returning to spawn. Critical habitat for steelhead has been designated in lower Steelhead Creek and Dry Creek.	Likely to occur in the project action area within the Sacramento River year-round, in the Yolo Bypass during wet months, and in Steelhead Creek downstream of the project action area (species could stray into project action area during wet months).
Central Valley fall- and late-fall- run chinook (Oncorhynchus tshawytscha)	FSC EFH	Cool, clear year-round flowing water with temperatures between 41 and 66 deg. F. At around 72 to 73.5 deg. F, major mortality is experienced in wild populations. Adults require clean gravel bars and cool, well-oxygenated fresh water for spawning. Juveniles require in-stream structures such as undercut banks, log structures, boulders, etc., for optimal rearing habitat in streams, and plentiful invertebrate life for feeding.	Likely to occur in the project action area within the Sacramento River year-round, in the Yolo Bypass during wet months, and in Steelhead Creek downstream of the project action area (species could stray into project action area during wet months).

Species	Listing Status <sup>1</sup>	Habitat Association	Potential to Occur	
Central Valley spring-run chinook (Oncorhynchus tshawytscha)	FT CH EFH	Cool, clear year-round flowing water with temperatures between 41 and 66 deg. F. At around 72 to 73.5 deg. F, major mortality is experienced in wild populations. Adults require clean gravel bars and cool, well-oxygenated fresh water for spawning. Juveniles require in-stream structures such as undercut banks, log structures, and boulders for optimal rearing habitat in streams, and plentiful invertebrate life for feeding. Critical habitat for Central Valley spring-run chinook has been designated in the Sacramento River and Yolo Bypass.	Likely to occur in the project action area within the Sacramento River year-round, in the Yolo Bypass during wet months.	
Sacramento River winter-run chinook (Oncorhynchus tshawytcha)	FE CH EFH	Cool, clear year-round flowing water with temperatures between 41 and 66 deg. F. At around 72 to 73.5 deg. F, major mortality is experienced in wild populations. Adults require clean gravel bars and cool, well-oxygenated water for spawning. Juveniles require in-stream structures such as undercut banks, log structures, and boulders for optimal rearing habitat in streams, and plentiful invertebrate life for feeding. Critical habitat for Sacramento River winter-run chinook has been designated in the Sacramento River.	Likely to occur in the project action area within the Sacramento River year-round, in the Yolo Bypass during wet months.	
Amphibians				
California tiger salamander (Ambystoma californiense)			Likely to occur in project action area.	
California red-legged frog (Rana aurora draytonii)	FT	Believed to either never have occurred or to have been extirpated from valley floor. Inhabits lowlands and foothills in or near permanent deep water with dense growth of emergent and woody riparian vegetation bordering permanent and semi-permanent ponds, ponded streams, marshes, and springs. Upland habitat surrounding breeding areas is important for shelter during dispersal and aestivation.	Project action area is out of species' known range. Not likely to occur.	

Species Listing Habitat As		Habitat Association	Potential to Occur	
western spadefoot toad (Spea hammondii)	NBHCP	Inhabits lowlands in open areas with sandy or gravelly soils in a variety of habitats, including mixed woodlands, grasslands, chaparral, sandy washes, river floodplains, alluvial fans, playas, alkali flats, foothills, and mountains. Breeds in temporary pools and quiet streams.	Likely to occur in project action area.	
Reptiles				
northwestern pond turtle (Clemmys marmorata marmorata)	NBHCP	Can be found throughout the state inhabiting woodland, grassland, and open forest habitats that contain ponds, permanent pools along intermittent drainages, lakes, marshes, rivers, streams, or irrigation ditches with rocky or muddy bottoms and emergent or aquatic vegetation.	Likely to occur in project action area.	
giant garter snake (Thamnophis gigas)	FT NBHCP	Inhabits freshwater marshes, wetlands, slow-moving streams, drainage ditches, irrigation canals, and rice fields of the Central Valley. Requires emergent or riparian vegetation for cover and foraging and basking and upland habitat for retreat and hibernation activities.	Likely to occur in project action area	
Birds				
tricolored blackbird (Agelaius tricolor)	NBHCP	Colonial nester that requires a protected nesting substrate of tall emergent or shrubby vegetation over or near open water. Foraging habitat includes annual grasslands, seasonal wetlands, agricultural fields, riparian areas, and cattle dairies.	Likely to occur in project action area.	
burrowing owl (Athene cunicularia)	NBHCP	Open, dry, low-growing vegetation, grasslands (annual or perennial), deserts, scrublands, agricultural, and rangelands. Suitable habitat may contain trees and shrubs if overall canopy closure is low (less than 30 percent). Subterranean nester associated with burrowing mammals, but may use manmade structures and debris piles.	Likely to occur in project action area.	
Swainson's Hawk ( <i>Buteo swainsonî</i> )	NBHCP	Nesting habitat consists of open areas with stands of few, dense- topped trees in juniper-sage flats, riparian areas, and oak savannas. Foraging habitat consists of open grasslands, grain, and alfalfa fields (supporting rodent populations) adjacent to nesting opportunities.	Likely to occur in the project action area.	

Species	Listing Status <sup>1</sup>	Habitat Association	Potential to Occur
western yellow-billed cuckoo (Coccyzus americanus occidentalis)	FC	Nests in riparian forests along broad, lower floodplains of large river systems. Requires broad, well-developed, low-elevation riparian woodlands of primarily mature cottonwoods and willows.	Moderate potential to occur in riparian habitat along project action area waterways.
bald eagle (Haliaeetus leucocephalus)	FD	Nests in the upper canopy of towering mature trees with open branches or on cliffs near large rivers, lakes, bays, and coastlines. Migrants arrive late in fall and winter among dense conifer stands. Wintering areas include large rivers, lakes, reservoirs, and additional habitats along migration routes.	Moderate potential to occur in project action area as a migrant during winter.
loggerhead shrike ( <i>Lanius ludovicianus</i> )	NBHCP	Grasslands interspersed with scattered trees and shrubs. Breeding territories may encompass cultivated cropland, transportation rights-of-way, and shelterbelts. Typically located in scrub deserts, shrub-steppe habitats, western oak savanna, and agricultural landscapes. Shrikes typically hunt from dead trees, tall shrubs, utility wires, and fence posts, and impale prey on sharp twigs, thorns, or barbed wire.	Moderate potential to occur in project action area.
white-faced ibis ( <i>Plegadis chihi</i> )	NBHCP	Feeds in emergent wetlands (often fresh water), wet meadows, flooded pastures, or croplands. Nest sites are located in dense emergent wetlands. Nests are constructed as a deep cup of wetland plants slightly raised on a mound or platform within tall vegetation.	Likely to occur in project action area.
bank swallow ( <i>Riparia riparia</i> )	NBHCP	Historically found along large, lowland rivers, and along the coast in southern California. Inhabits riparian lowlands and nests in colonies. Requires vertical cliffs or soft banks with finetextured soils near streams, rivers, lakes, and oceans for nesting.	Likely to occur in project action area.

Sources: CNDDB, 2007; NBHCP, 2003; NMFS, 2007a; USFWS, 2007

## <sup>1</sup>Listing Status

#### U.S. Fish and Wildlife Service

FE	Federally listed endangered	FD	Federally de-listed; to be monitored for five years	
----	-----------------------------	----	---	--

FT Federally listed threatened FSC Federal Species of Concern (NMFS)

FC Candidate for federal listing CH Critical habitat designated in project action area

EFH Essential fish habitat designated in project action area

#### **Natomas Basin Habitat Conservation Plan**

NBHCP Covered species under the Natomas Basin Habitat Conservation Plan

<sup>&</sup>lt;sup>2</sup>The 2006 dry-season survey for federally listed large branchiopods found cysts belonging to the genus *Branchinecta*, but these cysts were not identified to species. Wet-season surveys for vernal pool invertebrates did not identify live specimens of conservancy fairy shrimp, vernal pool fairy shrimp, midvalley fairy shrimp, or vernal pool tadpole shrimp; however, the 2006 wet-season survey was determined by the U.S. Fish and Wildlife Service (USFWS) Sacramento Office to be insufficient to determine presence or absence of the species due to poor rainfall and branchiopod growth conditions. A supplemental survey is being performed in the wet season of 2007/2008 and survey results will be provided to the USFWS as a supplement to this report upon completion.

These surveys were conducted to identify and map habitat boundaries, to identify special-status species within the project area, and to locate and delineate water features with the potential to support special-status species (see Attachment E for complete field survey reports). Table 4 lists the field surveys, their dates, and the company associations of the surveyors who performed them.

## **Habitat Types**

Habitat types in the project area were mapped based on aerial photos and field surveys conducted in 2006 and 2007 (refer to Figures 2A-2G). Wetland delineations were conducted by CH2M HILL for the Line 406 project segment, and by Gallaway for the Line 407 project segments in 2006 and 2007. The wetland delineation surveys involved an examination of botanical resources, soils, hydrological features, and determination of wetland characteristics based on the United States Army Corps of Engineers (USACE) Wetlands Delineation Manual (1987), the Interim Regional Supplement to the Corps of Engineers Wetland Delineation Manual: Arid West Region (2006), and the USACE Jurisdictional Determination Form Instructional Guidebook (2007).

# **Special-status Plant Species**

Rare plant surveys were conducted by GANDA and CH2M HILL in the Line 406 project area and by Gallaway in the Line 407 project area during spring and summer 2006 and 2007. Rare plants that were considered in these surveys included all federally and state-listed threatened and endangered species, candidates for listing, plant species proposed for listing, plants covered under the NBHCP, plants that meet the definitions of rare or endangered under the CEQA, and plant species listed by the California Native Plant Society (CNPS) as 1A (presumed extinct in California, but may occur or be rediscovered), 1B (plants rare, threatened, or endangered in California or elsewhere), or 2 (plants rare, threatened, or endangered in California, but more common elsewhere).

Surveys were conducted during the appropriate blooming periods of the species that were identified in the literature review and for which suitable habitat was determined to exist in the project area. All plants observed in the field surveys were identified to the extent necessary to determine their status as rare, threatened, or endangered. Prior to conducting rare plant surveys, known reference populations of the plants were visited to ensure that the flowering periods of the species were active. The locations of all special-status plant species observed in the project area were clearly designated on USGS 7.5-minute topographic maps.

No plant species under the jurisdiction of the USFWS were found in surveys of the project area. One rare plant, the dwarf downingia (CNPS List 2), was observed in the Line 407 East survey area. This species was observed on the opposite side of the road from the proposed alignment, but the occurrence was within the project action area (see Figure 3 of the Line 407 East Rare Plant Survey Report in Attachment E). No other special-status or rare plants were found in surveys of the Line 406 and Line 407 project area.

**Table 4: Field Surveys** 

Survey	Survey Date(s)	Surveyor Association(s)
Special-status/Rare Plants	• May 5 and 12, and July 21, 24, and 26, 2006, and May 14, 2007 (Line 407 East)	Gallaway Line 407 East and Line 407 West)
	• May 3, 8, and 14, 2007 (Line 407 West)	GANDA/CH2M HILL (Line 406)
	• May 31 and June 1, 2007 (Line 406)	
Valley Elderberry Longhorn	• May 8 and 14, 2007 (Line 407 West)	Gallaway and GANDA/CH2M HILL (Line
Beetle	May 31 and June 1, 2007 (Line 406; conducted during rare plant surveys)	406)
Vernal Pool Invertebrate Surveys (Line 407 East project	• November 5, 6, and 18, 2006, October 7, 2007 (Dry-season survey)	Helm Biological Consulting (Dry-season survey)
segment)	December 21, 2006 through May 18, 2007 (Wet-season survey)	Gallaway (Wet-season survey)
Fish Habitat Assessment	• July 20, 2006 and June 21, 2007 (all project segments)	TRC
Special-status Amphibian and	• June 12 and 13, 2006 (Line 407 East)	PG&E
Reptile Habitat Assessment	• November 30 and December 5 and 7, 2006 (Line 406)	
	• June 29, 2007 (Line 407 West)	
Special-status Avian and	• June 12 and 13, 2006 (Line 407 East)	PG&E
Mammalian Species Habitat	• November 30 and December 5 and 7, 2006 (Line 406)	
Assessment	• June 29, 2007 (Line 407 West)	
Delineation of Waters of the United States	• July 21 and 24 to 28, and August 10 and 25, 2006 (Line 407 East)	Gallaway Line 407 East and Line 407 West)
	• May 3, 8, and 14, June 21, and July 31, 2007 (Line 407 West)	CH2M HILL (Line 406)
	• April 4 and 5, 2007 (Line 406)	

## Special-status Wildlife Species

Special-status wildlife species that were considered in surveys of the project area included all federally listed threatened and endangered wildlife species, candidates for listing, species proposed for listing, species of concern (NMFS), and species covered by the NBHCP. A special-status species was considered a potential inhabitant of the project area if its known geographical range occurs in any of the USGS 7.5-minute quadrangles within the project action area, and its general habitat requirements (e.g., roosting, nesting, foraging habitat; specific soil type; permanent water source; etc.) are present. These habitat requirements were considered during the surveys, as described in detail below.

#### Invertebrates

## Valley Elderberry Longhorn Beetle

Gallaway performed surveys for the VELB in the Line 407 project area during rare plant surveys conducted in April, May, and August 2006, and May 2007. CH2M HILL performed surveys for VELB in the Line 406 area in November 2006 and May and June 2007. During these surveys, Gallaway and CH2M HILL searched for the VELB's host plants, elderberry (*Sambucus* spp.), in accordance with the USFWS Conservation Guidelines for the Valley Elderberry Longhorn Beetle (1999).

Surveys focused on identifying elderberry shrubs within the 1,000-foot survey corridor and classifying the number of elderberry stems measuring greater than or equal to 1 inch at ground height. The survey also focused on the detection of emergence holes on elderberry shrubs that would indicate the presence of VELB.

Elderberry was observed in the Line 407 West project segment survey area, but no elderberry was identified during the Line 406 or Line 407 East rare plant surveys. Within the Line 407 West survey area, elderberry was found in riparian habitat along a canal adjacent to CR 16 near the west bank of the Sacramento River, and in upland habitat near the junction of CR 99A and CR 17 (see Figure 2 of the VELB Survey Report in Attachment E). All elderberry shrubs identified in field surveys were mapped using a sub-meter global positioning system unit. Adult beetles were not observed during the surveys; however, emergence holes were detected on 10 of the 23 elderberry shrubs mapped within the study area.

## Vernal Pool Invertebrates

Wetland delineations in the Line 406 and Line 407 project segments revealed that suitable habitat for special-status vernal pool invertebrates only exists in the Line 407 East project segment, and thus, surveys for these species focused only on this segment. One full dry-season survey and one full wet-season survey were completed for special-status vernal pool invertebrates in the Line 407 East area. All surveys were conducted by 10(a)-permitted staff in accordance with the USFWS protocols contained in the Interim Survey Guidelines to Permittees for Recovery Permits under Section 10(a)(1)(A) of the Endangered Species Act for Listed Vernal Pool Branchiopods (USFWS, 1996a).

Helm Biological Consulting performed protocol-level dry-season vernal pool invertebrate sampling in the Line 407 East segment in November 2006 and October 2007. The October 2007 survey consisted of supplemental sampling of pools that were inaccessible during the 2006 survey due to landowner access issues. Dry-season sampling was completed before rains began and before any wetland feature with the potential to host vernal pool invertebrates was inundated with water. Cysts belonging to the genus *Branchinecta* were observed during dry-season sampling in soils collected from 41 basins within the study area. Within those basins, 13 are within the proposed project ROW, and 9 are within 250 feet of the project ROW and may have hydrological connectivity to the project ROW. Cysts belonging to the California fairy shrimp (*Linderiella occidentalis*) were observed in soils collected from 21 basins in the study area. While the California fairy shrimp is not federally listed, it commonly occurs in pools along with other listed vernal pool species. The dry-season survey report and supplement are included in Attachment E.

Gallaway performed protocol-level wet-season vernal pool invertebrate sampling in the Line 407 East area between December 2006 and May 2007. Vernal pools, vernal swales, seasonal wetlands, seasonal swales, and roadside ditches were sampled in efforts to determine the presence of federally listed vernal pool invertebrates. Wet-season surveys of the site revealed the presence of the California fairy shrimp in five pools within the site; however, surveyors found no presence of federally listed vernal pool invertebrates despite the dry-season sampling findings. The wet-season survey report is included in Attachment E.

Precipitation levels for the winter of 2006-2007 were below average, and thus ,ponding of the suitable habitat in the project area was limited as compared to normal precipitation years. This may have led to reduced hatching and growth to maturity of listed vernal pool invertebrates that may occur in the project area. Discussions with the USFWS (USFWS, 2007b) revealed that the USFWS was not going to accept the 2006-2007 Line 407 East wet-season survey to satisfy the requirements of the protocol due to poor winter conditions; therefore, the survey will be repeated by Gallaway during the winter season of 2007-2008. Upon completion, the 2007-2008 wet-season survey report will be submitted to the USFWS for review as a supplement to this BA.

## Fish

TRC conducted a literature review to identify and compile a list of special-status fish species with the potential to exist in the project area. Eight species (or distinct runs of species) were identified, some of which are Pacific salmon with designated EFH or critical habitat within the Sacramento River, Yolo Bypass, and associated creeks and canals in the project action area.

TRC conducted field reconnaissance surveys on July 20, 2006 and June 21, 2007 to identify any waterways in the survey area that may provide suitable habitat for special-status fish species. Conditions that were considered included seasonal flow and water quality characteristics, riparian cover, substrate composition, and accessibility of the waterway to species, including instream structures that may create barriers to fish passage. See Attachment E for the Line 406 and Line 407 Fish Habitat Assessment.

## Amphibians and Reptiles

PG&E biologists performed amphibian and reptile surveys for Line 406 and Line 407. Aerial photography and GIS maps, in conjunction with ground-reconnaissance surveys, were used to assess the potential for sensitive herpetological species and their habitats to occur within the project survey corridor. Reconnaissance-level field surveys of the project alignment were performed on June 12 and 13, 2006 for Line 407 East; November 30 and December 5 and 7, 2006 for Line 406; and June 29, 2007 for Line 407 West. The purpose of these surveys was to assess site conditions, habitat types present, and to note any special-status reptile and amphibian species and habitats that may be present. The survey corridor was assessed by driving available roads and walking representative portions of the habitat within the survey area along the pipeline alignment, thus allowing a close-up inspection of the habitat. Observable habitat characteristics were noted. The only amphibians documented during surveys were nonnative bullfrogs (*Rana catesbeiana*). Both tadpole and juvenile life stages were observed (adults were not observed). See Attachment E for the Line 406 and Line 407 Amphibian and Reptile Report.

#### Birds and Mammals

PG&E biologists performed an avian and mammalian habitat assessment for Line 406 and Line 407 within the 1,000-foot survey corridor. In the case of arboreal nesting raptors, a 0.25-mile survey area centered on the proposed alignment was assessed (0.5-mile survey corridor). Aerial photography, GIS maps, and ground-reconnaissance surveys were used to note site conditions, habitat types (nesting, foraging, cover, roosting, maternity, or wintering), and any special-status avian or mammalian species that may be present. Reconnaissance-level field surveys were performed on June 12 and 13, 2006 for Line 407 East; November 30 and December 5 and 7, 2006 for Line 406; and June 29, 2007 for Line 407 West. See Attachment E for the Line 406 and Line 407 Avian and Mammalian Survey Report.

Additional surveys may be required for pipeline construction activities that involve significant vegetation removal and/or that occur near suitable nesting, roosting, or maternity habitats during sensitive wildlife temporal windows. Appropriate nesting bird and bat roosting/maternity surveys will be conducted as needed or required prior to commencement of construction activities. These surveys will identify active nests or roosting areas within any applicable species-specific buffers and will allow for proper mitigation or avoidance of impacts.

# 5. SPECIES ACCOUNTS AND STATUS OF SPECIAL-STATUS SPECIES WITH POTENTIAL TO OCCUR IN THE ACTION AREA

#### SPECIAL-STATUS PLANT SPECIES

Suitable habitat for the eight special-status plant species identified in preliminary research for this analysis may exist in the project action area in the form of vernal pools, freshwater emergent wetlands, or grasslands. However, none of these eight species was found in protocol-level surveys within the 1,000-foot study area. Potential effects to special-status plant species that may occur out of the ROW and/or study area, but potentially within other portions of the action area, are discussed in Section 7 of this report.

## SPECIAL-STATUS WILDLIFE SPECIES

The following section contains descriptions of special-status wildlife species that may occur in the project action area. Critical habitat has been designated for many of these species, but is not mentioned in the species descriptions below unless it occurs within the project action area.

# Conservancy Fairy Shrimp (Branchinecta conservatio)

The Conservancy fairy shrimp is federally listed as endangered. It is included in the *Recovery Plan for Vernal Pool Ecosystems of California and Southern Oregon* (USFWS, 2005b). It ranges in size from about 0.5 to 1 inch long. Fairy shrimp feed on algae, bacteria, protozoa, rotifers, and bits of detritus (USFWS, 2007c). Conservancy fairy shrimp inhabit rather large, cool-water vernal pools with moderately turbid water (Eriksen and Belk, 1999). The pools generally last until June. However, live shrimp are usually found between November and April.

Female fairy shrimp carry their eggs in a brood sac. When they are mature, the eggs either are dropped to the pool bottom or remain in the brood sac until the mother dies and sinks. When the pool dries out, so do the eggs. They remain in the dry pool bed until rains and other environmental stimuli hatch them. Resting fairy shrimp eggs are known as cysts. They are capable of withstanding heat, cold, and prolonged desiccation. When the pools refill, some, but not all, of the cysts may hatch. The cyst bank in the soil may contain cysts from several years of breeding. Hatching can begin within the same week that a pool starts to fill. Average time to maturity is 49 days. In warmer pools, it can be as little as 19 days (USFWS, 2007c).

As of October 15, 2007, the USFWS was aware of eight populations of Conservancy fairy shrimp, none of which is within the project action area. However, one Conservancy fairy shrimp was found in recent surveys in a pool in western Placer County north of the project alignment (USFWS, 2007c). Thus, the USFWS has requested that Conservancy fairy shrimp be considered in this BA and in wet-season vernal pool invertebrate surveys of the project area.

Conservancy fairy shrimp, vernal pool fairy shrimp, and vernal pool tadpole shrimp occupy the same vernal pool ecosystems and are threatened by similar factors. The loss, fragmentation, and isolation of functional vernal pool ecosystems have threatened the continued existence of these species. Primarily, habitat loss is the result of urbanization, agricultural conversion, and mining. Included in habitat loss is habitat alteration and degradation as a result of changes to natural hydrology, invasive species, incompatible grazing regimes, infrastructure projects (e.g., roads, water storage and conveyance, and utilities), recreational activities (e.g., off-highway vehicles and hiking), erosion, climatic and environmental change, and contamination. As previously described, habitat fragmentation includes those activities associated with habitat loss that contribute to the isolation and fragmentation of vernal pool habitats (USFWS, 2005b).

Conservancy fairy shrimp may occur in vernal features in the Line 407 East project segment. Wet-season surveys during the winter of 2007-2008 will determine if these species are present in the area. Results of the survey will be provided to the USFWS upon completion.

# Vernal Pool Fairy Shrimp (Branchinecta lynchi)

The vernal pool fairy shrimp is federally listed as threatened and is covered by the NBHCP. It is also included in the *Recovery Plan for Vernal Pool Ecosystems of California and Southern Oregon*. This small crustacean ranges in size from 0.5 to 1 inch long. The life history of the vernal pool fairy shrimp is very similar to that of the Conservancy fairy shrimp.

Vernal pool fairy shrimp occupy a variety of vernal pool habitats, from small, clear, sandstone rock pools to large, turbid, alkaline, grassland valley floor pools. Although the species has been collected from large vernal pools, including one exceeding 25 acres, it tends to occur in smaller pools. It is most frequently found in pools measuring less than 0.05 acre. This species is most commonly found in grass or mud-bottomed swales, or basalt-flow depression pools in unplowed grasslands. Vernal pool fairy shrimp have been collected from early December to early May (USFWS, 2006b).

The breeding cycle of vernal pool fairy shrimp is similar to that of Conservancy fairy shrimp. After the cysts hatch, the average time to maturity for the vernal pool fairy shrimp is 41 days. In warmer pools, maturity can be reached in as little as 18 days (Eriksen and Belk, 1999).

Vernal pool fairy shrimp occupy the same vernal pool ecosystems as Conservancy fairy shrimp and are threatened by similar factors. Thus, details of habitat loss, fragmentation, isolation, alteration, and degradation provided in the conservancy fairy shrimp description are not repeated here. However, specific threats to the vernal pool fairy shrimp are provided below.

Most of the known occurrences of the vernal pool fairy shrimp in the Northeastern Sacramento Valley Vernal Pool Region are located on Caltrans rights-of-way and are threatened by various future road improvement projects, particularly the future expansion of Highway 99. In the northwestern region, some occurrences may be threatened by agricultural conversion or development, and in the southeastern region, the shrimp are threatened by urban development. As a result, both Sacramento and Placer Counties are currently developing Habitat Conservation Plans to address growth in the region (USFWS, 2005b).

Vernal pool fairy shrimp may occur in vernal features in the Line 407 East project segment. Wetseason surveys during the winter of 2007-2008 will determine if these species are present in the area. Results of the survey will be provided to the USFWS upon completion.

# Valley Elderberry Longhorn Beetle (Desmocerus californicus dimorphus)

The valley elderberry longhorn beetle is federally listed as threatened and is covered by the NBHCP. VELB are characterized by elongate, cylindrical bodies with long antennae, often more than two thirds of the body length. VELB are stout-bodied. Males range in length from about 0.5 to nearly 1 inch, with antennae about as long as their bodies. Females are slightly more robust than males, measuring approximately 0.75 to 1 inch, with somewhat shorter antennae (USFWS, 2007d).

There are four stages in the VELB's life: egg, larva, pupa, and adult. The species is nearly always found on or close to its host plant, elderberry. In order to serve as habitat, elderberry

shrubs must have stems that are 1 inch or greater in diameter at ground level. Females lay their eggs on the bark. Larvae hatch and burrow into the stems. The larval stage may last two years, after which the larvae enter the pupal stage and transform into adults. Adults actively feed and mate from March to June (USFWS, 2007d).

Extensive destruction of California's Central Valley riparian forests is due to agricultural and urban development, resulting in widespread alteration and fragmentation of riparian habitats, and to a lesser extent, upland habitats, which support the beetle. These primary threats include loss and alteration of habitat by agricultural conversion; inappropriate grazing; levee construction; stream and river channelization; removal of riparian vegetation and rip-rapping of shoreline; predation by nonnative animals such as the Argentine ant; and recreational, industrial, and urban development. Other factors include insecticide and herbicide use in agricultural areas and along road rights-of-way that limit the beetle's distribution. The age and quality of individual shrubs and elderberry stands as a food plant for the beetle may also be a factor in its limited distribution (USFWS, 2007d).

VELB may occur in the Line 407 West project segment west of the Sacramento River where elderberry shrubs were identified during 2007 surveys (see Attachment E for the VELB survey report).

## Vernal Pool Tadpole Shrimp (Lepidurus packardi)

The vernal pool tadpole shrimp is federally listed as endangered and is covered by the NBHCP. It is also included in the *Recovery Plan for Vernal Pool Ecosystems of California and Southern Oregon*. Vernal pool tadpole shrimp adults reach a length of 2 inches. Tadpole shrimp climb or scramble over objects, as well as plow along or within bottom sediments. Their diet consists of organic debris and living organisms, such as fairy shrimp and other invertebrates. This animal inhabits vernal pools containing clear to highly turbid water ranging in size from 54 square feet to 89 acres (USFWS, 2006c).

The life history of the vernal pool tadpole shrimp is linked to the seasonal cycle of the vernal pool, and is similar to that of the Conservancy and vernal pool fairy shrimp described above. The vernal pool tadpole shrimp has a patchy distribution across the Central Valley of California, from Shasta County southward to northwestern Tulare County, with isolated occurrences in Alameda and Contra Costa counties. Although vernal pool tadpole shrimp are spread over a wide geographic range, their habitat is highly fragmented and they are uncommon where they are found (USFWS, 2006c).

Vernal pool tadpole shrimp are threatened by the same habitat loss, fragmentation, and isolation as Conservancy fairy shrimp and vernal pool fairy shrimp previously described. Specifically, vernal pool tadpole shrimp in the northeastern Sacramento Valley region, where most of the known occurrences are on Caltrans rights of way, are threatened by road improvement projects related to general urban growth. In the northwestern region, the shrimp are threatened by development on the few sites on private land where it is known to occur, and in the southeastern region, extant populations are threatened by continued extensive urban development (USFWS, 2005b).

Vernal pool tadpole shrimp may occur in vernal features in the Line 407 East project segment. Wet-season surveys during the winter of 2007-2008 will determine if these species are present in the area. Results of the survey will be provided to the USFWS upon completion.

## Green Sturgeon (Acipenser medirostris)

The southern distinct population segment of green sturgeon is federally listed as threatened. The green sturgeon is the most marine of the sturgeon species, coming into rivers mainly to spawn. This species may remain in fresh water for up to two years in its early life stages. Spawning takes place in deep, fast-moving water with temperatures between 46 and 57 deg. F. Larval and juvenile green sturgeon remain near estuaries in early life stages, but they migrate considerable distances as they grow. Juveniles typically migrate out to sea before the end of their second year, primarily during summer and fall (Moyle, 2002).

A principal factor in the decline of the Southern Distinct Population Segment (DPS) of green sturgeon is the reduction of the limited spawning area in the Sacramento River. This small concentration of spawning adults increases the risk of extirpation due to catastrophic events. Other threats include insufficient freshwater flow rates in spawning areas, contaminants, bycatch of green sturgeon in fisheries, poaching, impassable barriers, entrainment by water projects, influence of exotic species, and elevated water temperatures (NMFS, 2006e).

Green sturgeon may occur in the Sacramento River within the Line 407 West project segment.

# California Central Valley Steelhead (Oncorhynchus mykiss)

The Central Valley steelhead is federally listed as threatened and critical habitat has been designated in Steelhead Creek approximately 6 miles downstream of the project, in the Yolo Bypass and the Sacramento River (NMFS, 2005a). They are anadromous (born in fresh water, migrate to the ocean where most of their growth occurs, and return to fresh water to spawn). Unlike Pacific salmon, steelhead are iteroparous (i.e., can spawn more than once). Repeat spawning rates are generally low, however, and vary considerably among populations (Moyle, 2002).

In California, peak spawning occurs from December through April in small streams and tributaries with cool, well-oxygenated water. Steelhead eggs hatch in about 30 days at 51 deg. F. Fry (newly-hatched steelhead) usually emerge from the gravel four to six weeks after hatching. Juvenile steelhead spend between one and three years in fresh water before migrating to the ocean. Once at sea, they spend between one and four years before returning to spawn (McEwan, 2001).

California Central Valley steelhead are considered "winter" steelhead, entering streams between August and October and hold in fresh water until flows in tributaries are high enough to enter them for spawning. Steelhead typically spawn shortly after reaching spawning grounds, often traveling long distances to reach ideal spawning habitat (Moyle, 2002).

Inaccessibility to spawning and rearing habitat due to impassable dams is the primary threat to the California Central Valley Steelhead DPS. Where steelhead are still extant, natural populations are subject to habitat degradation and various impacts from water development (e.g., water storage, withdrawal, conveyance, and diversions for agriculture, flood control, and domestic and hydropower purposes) and land use activities. While not completely assessed, stocking of hatchery fish may have deleterious effects on native wild trout populations. Furthermore, it is likely many of the threats affecting Chinook salmon are also negatively impacting steelhead, such as inadequately screened water diversions, high water temperatures, and predation by nonnative species (NMFS, 2007b).

California Central Valley steelhead may occur in Steelhead Creek (wet season only) in the Line 407 East project segment, or in the Sacramento River or Yolo Bypass in the Line 407 West project segment.

# Central Valley Fall- and Late-fall-Run Chinook (Oncorhynchus tshawytscha)

Chinook salmon, the largest of the salmon species, is one of eight species of Pacific salmonids in the genus *Oncorhynchus*. Chinook salmon are anadromous and semelparous (i.e., spawn only once and then die). Central Valley fall- and late-fall-run chinook salmon are NMFS Species of Concern.

EFH has been designated for all species of chinook salmon managed by the NMFS and the Pacific Fisheries Management Council under the Pacific Coast Salmon Plan of 1997, and Amendment 14 to the Pacific Coast Salmon Plan of 2000. Within the project area, EFH includes all watercourses accessible to chinook salmon, including Steelhead Creek, the Sacramento River, and the Yolo Bypass (NMFS, 2006d).

During spawning, adult female chinook will prepare a redd in a stream area with suitable gravel composition, water depth, and water velocity. Suitable substrate for spawning usually consists of a mixture of gravel and cobble with low silt content. The adult female chinook may deposit eggs in four to five "nesting pockets" within a single redd. After spawning, adult chinook guard the redd from 4 to 25 days before dying. Chinook salmon eggs hatch between 90 and 150 days after deposition, depending upon water temperatures. Eggs are deposited at a time to ensure that young salmon fry emerge during the following spring when the river or estuary productivity is sufficient for juvenile survival and growth (NMFS, 2006c).

Juvenile chinook may spend from three months to two years in fresh water after emergence and before migrating to estuarine areas as smolts, and then into the ocean to feed and mature. Chinook salmon remain at sea for one to six years, although they typically remain for two to four years, with the exception of a small proportion of yearling males (jack salmon), which either mature in fresh water or return after spending two to three months in saltwater (Moyle, 2002).

The Central Valley fall- and late-fall-run chinook designation consists of two distinct migrations of chinook. Fall-run chinook are adapted for spawning in lowland reaches of large rivers and their tributaries. They migrate from the ocean in late summer and early fall in mature condition and typically spawn within a few days or weeks of reaching the spawning grounds. Juveniles

emerge in spring and move downstream to rear in mainstem rivers or estuaries before heading out to sea. Late-fall-run chinook typically migrate into rivers between October and April, and hold in the river for one to three months before spawning. They are adapted for spawning and rearing in mainstem rivers such as the upper Sacramento River that remain cold and deep enough in summer for rearing of juveniles. Juveniles grow rapidly and travel to sea after spending between 7 and 13 months in fresh water (Moyle, 2002).

The late-fall-run chinook is included in the Recovery Plan for the Sacramento/San Joaquin Delta Native Fishes, and protection measures outlined by the plan are discussed in Section 6 of this report.

On April 10, 2008, the Pacific Fishery Management Council adopted final regulatory recommendations to close commercial and recreational fishing for fall- and late fall-run chinook. A state of emergency was declared by the governor of California, stating that the fall chinook salmon fishery had collapsed due to poor ocean conditions and other environmental factors. The state of emergency directed the CDFG to work to ensure the protection of the resource and to address the long-term restoration and management of the ESU in ongoing discussions with federal agencies and representatives from conservation and fishing organizations and fishing communities (Schwarzenegger, 2008).

Threats to the species are similar to those of the spring- and winter-run chinook, including elevated water temperatures and impacted water quality, water diversions and dams, and loss of suitable spawning and rearing habitat, though other factors that may have contributed to this recent decline in population could include high predation and low abundance of food in the ocean that are thought to have occurred in 2005 when the juveniles were heading out sea.

Central Valley fall- and late-fall-run chinook may occur in the Sacramento River or Yolo bypass in the Line 407 West project segment. Additionally, these fish are known to occur in Steelhead Creek approximately 6 miles downstream of the project and could potentially stray into the Line 407 East project area during wet months.

# Central Valley Spring-run Chinook (Oncorhynchus tshawytscha)

Central Valley spring-run chinook are federally listed as threatened. Critical habitat for the species has been designated in the Sacramento River and Yolo Bypass. Central Valley spring-run chinook salmon are similar in many of their life history characteristics to other chinook salmon runs in the Central Valley, with the exception of their run timing, their spawning period, and the amount of time spent in the river by juveniles before migrating out to sea.

Threats to Central Valley spring-run chinook salmon fall into three broad categories: loss of most historical spawning habitat, degradation of remaining habitat, and genetic threats from the Feather River Hatchery spring-run chinook salmon program. Like most spring-run chinook salmon, Central Valley spring-run chinook salmon require cool freshwater while they mature over the summer. In the Central Valley, summer water temperatures are suitable for chinook salmon only above 150- to 500-meter elevations, and most such habitat in the Central Valley is now upstream of impassable dams. Only three wild populations of spring-run chinook salmon

with consistent spawning runs (on Mill, Deer, and Butte creeks, tributaries to the lower Sacramento River draining out of the southern Cascade Mountains) are extant.

In addition to outright loss of habitat, Central Valley spring-run chinook salmon must contend with widespread habitat degradation and modification of rearing and migration habitats in the natal stream, the Sacramento River, and the Sacramento delta. The natal tributaries do not have large impassable dams, like many Central Valley streams, but they do have many small in-stream flows during spring-run migration periods. Problems in the migration corridor include unscreened or inadequately screened water diversions, predation by nonnative species, and excessively high water temperatures (NMFS, 2005b).

The Feather and Yuba rivers contain populations that are thought to be significantly influenced by the Feather River Hatchery spring-run chinook salmon stock. The Feather River Hatchery spring-run chinook salmon program releases its production far downstream of the hatchery, causing high rates of straying. There is concern that fall-run and spring-run chinook salmon have hybridized in the hatchery (CDFG, 2001).

Spring-run chinook salmon enter the Sacramento River as sexually immature fish in spring and early summer, usually between March and September. They move upstream and enter tributary streams, holding in headwater pools until they spawn typically between late August and October. Adults die after spawning. Juveniles typically rear in freshwater for 3 to 15 months. Juveniles emigrate from the tributaries to estuarine waters and the ocean between mid November and June (Moyle, 2002).

Central Valley spring-run chinook may occur in the Sacramento River or Yolo Bypass in the Line 407 West project segment.

# Sacramento River Winter-run Chinook (*Oncorhynchus tshawytcha*)

Winter-run chinook in California are unique to the Sacramento River. They are federally listed as endangered and critical habitat has been designated in the Sacramento River. Winter-run chinook salmon are similar in many of their life history characteristics to other chinook salmon runs in the Central Valley, with the exception of their run timing, their spawning period, and the amount of time spent in the river by juveniles before migrating out to sea.

Winter-run salmon typically migrate upstream as immature fish during winter and spring, then spawn several months later in summer. Most winter-run chinook return to fresh water at three years old, and spawn in the upper Sacramento River in clear, cool water released from Shasta Reservoir. Adults die after spawning. Juveniles remain in fresh water for 5 to 10 months, followed by an intermediate time in estuarine waters before entering the ocean. Optimal temperatures for growth and survival of winter-run chinook salmon range from between 41 and 66 deg. F. At around 72 to 73.5 deg. F, major mortality is experienced in wild populations (Moyle, 2002).

The Shasta and Keswick dams block access to the Sacramento River winter-run chinook Evolutionary Significant Unit's (ESU) historic spawning habitat and is the primary threat to the species. With cold-water releases from Shasta Dam creating spawning habitat and conditions 100 feet below the dam, the species has been able to survive, but has experienced significant impacts. Other threats to the small remaining extant population include vulnerability to drought, adverse flow conditions, high summer water temperatures, entrainment by water diversions, pollution (e.g., Iron Mountain Mine), predation, and unsustainable harvest rates (NMFS, 2007b).

Sacramento River winter-run chinook may occur in the Sacramento River or Yolo Bypass in the Line 407 West project segment.

# California Tiger Salamander (Ambystoma californiense)

The CTS is federally listed as threatened. This salamander is endemic to California, and occurs in low elevations of the Coast Range from Sonoma County to Santa Barbara County, and in the Central Valley from Colusa County to Tulare County. It breeds in long-lasting temporary pools as well as some permanent pools in grasslands and oak woodland habitats. Upland habitats with small-mammal burrows, particularly those of the California ground squirrel, are utilized for aestivation (Jennings and Hayes, 1994). Migration to and from breeding sites typically occurs at night following relatively warm rains from November to March. Juvenile salamanders may spend up to five years traveling farther and farther from breeding pools before finding a suitable pool or returning to their natal pools to breed.

The primary cause of the decline of California tiger salamander populations is the loss and fragmentation of habitat from human activities and the encroachment of nonnative predators. All of the estimated seven genetic populations of this species have been significantly reduced because of urban and agricultural development, land conversion, and other human-caused factors. Reduction of ground squirrel populations to low levels through widespread rodent control programs may reduce availability of burrows and adversely affect the California tiger salamander. Poison typically used on ground squirrels is likely to have a disproportionately adverse effect on California tiger salamanders, which are smaller than the target species and have permeable skins. Use of pesticides such as methoprene in mosquito abatement may have an indirect adverse effect on the California tiger salamander by reducing the availability of prey. Various nonnative subspecies have been introduced and may out-compete the California tiger salamanders, or interbreed with them to create hybrids that may be less adapted to the California climate, or are not reproductively viable. Automobiles and off-road vehicles kill a significant number of migrating California tiger salamanders, and contaminated runoff from roads, highways, and agriculture may adversely affects the species (USFWS, 2008b).

The CTS may occur in the grasslands of the Dunnigan Hills within the Line 406 project segment where mammal burrows are abundant and temporary pools and cattle ponds exist, or in grasslands in the Line 407 East segment where vernal pools are present. However, mammal burrows are not abundant in the Line 407 project area and thus the CTS is less likely to occur in the Line 407 project segment.

# Western Spadefoot Toad (Spea hammondii)

The western spadefoot is covered by the NBHCP and is included in the *Recovery Plan for Vernal Pool Ecosystems of California and Southern Oregon* (2005b). It ranges from the northern end of the Central Valley near Redding, east of the Sierra Nevada range and the deserts, and south into northwest Baja California at elevations from near sea level up to 4,000 feet. Spadefoot toads prefer open areas with sandy or gravelly soils in a variety of habitats, including mixed woodlands, grasslands, chaparral, sandy washes, lowlands, river floodplains, alluvial fans, playas, alkali flats, foothills, and mountains. Spadefoot toads breed from January to May in temporary pools and quiet streams that do not contain bullfrogs (*Rana catesbeiana*), fish, or crayfish (*Procambarus clarkii*). The species burrows into drying pool bottoms or seeks refuge in mammal burrows to pass the dry season (Stebbins, 2003).

The primary cause of the reduction in western spadefoot toad population is habitat loss and fragmentation from urban and agricultural development. Furthermore, most of the remaining suitable rainpool or vernal pool habitats concentrated on valley terraces along the edges of the Central Valley floor are not protected. Livestock grazing can crush or consume egg clusters or directly trample juvenile and adult toads. In addition, cattle herd management (grazing and watering) may change vernal pool hydrology, adversely affecting toad metamorphosis and reducing the population. Roads may cause direct mortality to toads from motor vehicle strikes and can be a barrier to movements, effectively isolating populations and fragmenting habitat. Industrial contaminants and chemicals used on vegetation are toxic to amphibians and their prey, detrimentally impacting the toad populations. Another reason for the population decline and displacement of the toad is the introduction of nonnative predators such as the bullfrog (USFWS, 2005b).

The western spadefoot toad may occur in the Line 407 East project segment east of Steelhead Creek or in the Dunnigan Hills area of the Line 406 project segment where temporary pools or mammal burrows exist.

# Northwestern Pond Turtle (Clemmys marmorata marmorata)

The northwestern pond turtle is covered by the NBHCP. In California, western pond turtles were historically present in most Pacific-slope drainages between the Oregon and Mexican borders (Jennings and Hayes, 1994). The turtle is divided into two subspecies: the northwestern subspecies (*C.m.marmorata*) and the southwestern subspecies (*C.m.pallida*). The northwestern subspecies is the one considered in this assessment, and is most likely to occur in still or slow-moving permanent or nearly permanent aquatic habitats that have access to suitable basking sites (e.g., logs, rocks, or open banks) and nearby upland nesting habitat. Northwestern pond turtles are thoroughly aquatic and can be found inhabiting woodland, grassland, and open forest habitats that contain ponds, permanent pools along intermittent drainages, lakes, marshes, rivers, streams, or irrigation ditches with rocky or muddy bottoms and emergent or aquatic vegetation (Stebbins, 2003).

Factors threatening the northwestern pond turtle include loss, degradation, and fragmentation of habitat; disease; and introduced predators and competitors. Specifically, agricultural activities can destroy turtle nests or cause nests to fail. In addition, cattle may trample and eat aquatic

vegetation that serves as habitat for hatchlings, and may directly crush individuals (Jennings and Hayes, 1994).

The western pond turtle may occur in aquatic habitats such as irrigation canals, creeks, or ponds within the Line 406, Line 407 West, and Line 407 East project segments.

# Giant Garter Snake (Thamnophis gigas)

The GGS is federally listed as threatened and is covered by the NBHCP. A draft recovery plan was proposed for the GGS in 1999. The snake is endemic to valley floor wetlands of the Sacramento and San Joaquin valleys and its current range extends from near Chico in Butte County south to Fresno County. Thirteen known populations are concentrated in portions of the rice production zones in the Butte, Colusa, Sutter, American, Sacramento, and Yolo basins. The species inhabits freshwater marshes, wetlands, slow-moving streams, drainage ditches, irrigation canals, and rice fields in the Central Valley. The GGS requires emergent or riparian vegetation for cover, foraging, and basking, and upland habitat for retreat and hibernation activities. The snake also requires permanent water during its active period of May through October (USFWS, 1993).

The primary causes for the decline of the giant garter snake are habitat loss and fragmentation, flood control activities, agricultural and land management practices, introduced predators, parasites, and pollution. One of the most notable threats has been the high channelization of rivers, resulting in the removal of oxbows and backwater areas providing suitable habitat for the snakes (USFWS, 2007e).

The GGS may occur in rice fields and other associated aquatic and upland habitats in the Line 407 East and Line 407 West project segments east of the Sacramento River.

# Tricolored Blackbird (Agelaius tricolor)

The tricolored blackbird is covered by the NBHCP. The species is a colonial nester that requires a protected nesting substrate of tall emergent or shrubby vegetation over or near open water. Foraging habitat includes annual grasslands, seasonal wetlands, agricultural fields, riparian areas, and cattle dairies. This species may visit lowland areas within mixed species flocks from October through March. Tricolored blackbirds are nearly endemic to California and the vast majority of the breeding population occurs in the Central Valley (and encompasses all valley counties), with populations also occurring in northeastern California and along the central and southern California coast. Nesting colonies are vulnerable to agricultural practices, wetland alteration and destruction, introduced predators, pesticides, and poisons (Hamilton, 2004).

Current threats to the tricolored blackbird population include land conversion of nesting and feeding areas to agriculture and urban development, predation by Black-crowned Night-herons (*Nycticorax nycticorax*), coyotes (*Canis latrans*), raccoons (*Procyon lotor*), and ravens (*Corvus corax*), frequently causing nearly complete loss of nests at colonies, mowing active nesting colonies in grain fields, and fluctuating water levels (USDA, 2005).

The tricolored blackbird may occur in the Line 406, Line 407 West, and Line 407 East project segments where suitable foraging or nesting habitat exists.

# **Burrowing Owl (***Athene cunicularia***)**

The burrowing owl is covered by the NBHCP. Burrowing owls inhabit open, dry, gently rolling to flat grasslands, scrublands, and agricultural lands. Essential habitat characteristics for the burrowing owl are low-growing sparse vegetation and the occurrence of burrowing rodents. Burrowing owls range throughout most of the interior western United States, southern Canada, the Central Valley of California, southern California, throughout Mexico into Central America, and along the western half of Florida. The species is declining, with many populations extirpated due to habitat loss/fragmentation and burrowing-rodent control (Johnsgard, 1988; Klute, et al., 2003).

Habitat loss and degradation from rapid urbanization of farmland in the core areas of the Central and Imperial valleys is the greatest threat to burrowing owls in California. Ongoing urbanization in coastal regions, changes in agricultural practices, and continuing eradication of ground squirrels are also serious threats. Other causes of mortality may include roadkill where owls nest near roadways, pesticide concentration through consumption of contaminated food sources, or West Nile virus which is particularly virulent in raptor species (Gervais et al., 2008).

The burrowing owl is likely to occur in agricultural lands within the Line 406, Line 407 West, and Line 407 East segments, and is found in the Line 406 project segment within the Dunnigan Hills where mammal burrows and rodents are present and suitable nesting and foraging opportunities abound.

# Swainson's Hawk (Buteo swainsoni)

The Swainson's hawk is covered by the NBHCP. Foraging habitat for the species consists of open grasslands, grain, and alfalfa fields (supporting rodent populations) adjacent to nesting opportunities. Nesting habitat consists of open areas with stands of dense-topped trees in junipersage flats, riparian areas, and oak savannas. Swainson's hawks typically nest in stands with only a few trees in the abovementioned habitats, as well as within agricultural areas. Swainson's hawks can become relatively habituated to human presence and activity as they readily occupy habitat within agricultural and rural residential areas, usually along roadsides where suitable nest trees are located, but sudden changes in activity regimes (construction in previously open areas or human intrusion) frequently causes nest abandonment, particularly during certain times of the breeding season (Johnsgard, 1990; Woodbridge, 1998).

The Swainson's hawk's breeding range includes the interior western United States, north-central Mexico, northeastern Alaska, northwestern and south-central Canada, and the Central Valley of California, and it winters primarily in South America. Breeding occurs from March to August.

The loss of agricultural lands to various residential and commercial developments is a serious threat to Swainson's hawks throughout California. Additional threats are habitat loss due to riverbank protection projects; conversion from agricultural crops that provide abundant foraging

opportunities to crops such as vineyards and orchards, which provide fewer foraging opportunities; shooting; pesticide poisoning of prey animals and hawks on wintering grounds; competition from other raptors; and human disturbance at nest sites (CDFG, 1983).

The Swainson's hawk may occur in grasslands, agricultural areas, and the Line 406, Line 407 West, and Line 407 East project segments.

# Western Yellow-billed Cuckoo (Coccyzus americanus occidentalis)

The western yellow-billed cuckoo is a candidate for federal listing. Cuckoos nest in riparian forests along broad, lower floodplains of larger river systems. The cuckoo requires broad, well-developed, low-elevation riparian woodlands of primarily mature cottonwoods and willows in large, contiguous tracts of habitat. Dense understory foliage seems to be an important habitat characteristic in nest-site selection, and cottonwood trees are an important foraging habitat component in California. The species exhibits some degree of nest-site fidelity and can act as a facultative broad parasite (USFWS, 2001).

The breeding range of the western yellow-billed cuckoo formerly included most of North America from southern Canada to the Greater Antilles and northern Mexico. In recent years, the species' distribution in the west has contracted. The northern limit of breeding in the coastal states is now in the Sacramento Valley, and the northern limit of breeding in the western interior states is southern Idaho. The species is threatened by riparian habitat loss and modification, water management and flood control projects, and by the introduction of invasive riparian plant species (Laymon, 1998; USFWS, 2001).

Loss of breeding riparian habitat is the primary threat to the western yellow-billed cuckoo. The principal causes of riparian habitat losses are conversions to agricultural and other uses, dams and river flow management, stream channelization and stabilization, groundwater pumping, replacement of native plants with invasive nonnative plants, and livestock grazing. Overuse by livestock can change plant community structure, species composition, relative abundance, and plant density, thereby degrading and modifying the riparian habitat (USFWS, 2007f).

The western yellow-billed cuckoo may occur along riparian corridors in the Line 407 West project segment.

# Bald Eagle (Haliaeetus leucocephalus)

The bald eagle was de-listed from its former federally threatened listing status on June 28, 2007. Currently, the bald eagle's main California breeding territories are in northern California, but the eagles also nest in scattered locations in the central and southern Sierra Nevada mountains and foothills, in several locations from the central Coast Range to inland southern California, and on Santa Catalina Island. The bald eagle generally winters throughout its breeding range but more frequently along coastal areas. This species nests in large, mature trees and on cliffs near large bodies of water or free-flowing rivers that provide an adequate fish prey base. The bald eagle requires large bodies of water for hunting and fishing, as well as adjacent snags or structures for

perching, and is highly susceptible to human disturbance during nesting activities (Johnsgard, 1990).

Primary threats to the bald eagle population are habitat loss, environmental contaminants (i.e., organophospate pesticides, heavy metals, and oil spills), electrocution by powerlines, and human disturbance. Human activity may disturb roosting or foraging bald eagles to a degree that interferes with breeding, feeding, or sheltering behavior, causing injury, death, or nest abandonment (USFWS, 2008c).

The bald eagle may occur as a winter migrant near suitable habitat along the Sacramento River in the Line 407 West project segment.

# Loggerhead Shrike (Lanius Iudovicianus)

The loggerhead shrike is covered by the NBHCP. The shrike is a common resident and winter visitor in lowlands and foothills throughout California. Loggerhead shrikes prefer open habitats with scattered shrubs, trees, posts, fences, utility lines, or other perches. The highest population densities occur in open-canopied valley foothill hardwood, valley foothill hardwood-conifer, valley foothill riparian, pinyon-juniper, juniper, desert riparian, and Joshua tree habitats, but the species is also found in cropland areas (CDFG, 2006c).

The primary cause of loggerhead shrike population declines is breeding habitat loss and degradation as a result of urbanization, and agricultural conversion. Other threats to the shrikes include pesticides ingested from prey, shootings of perched birds, road kills, and increased predation (County of Sacramento, 2005).

The loggerhead shrike may occur in agricultural, riparian, or developed habitat in the Line 406, Line 407 West, and Line 407 East project segments.

## White-faced lbis (*Plegadis chihi*)

The white-faced ibis is covered by the NBHCP. White-faced ibises feed in fresh emergent wetlands, shallow lacustrine waters, the muddy ground of wet meadows, and irrigated or flooded pastures and croplands. This ibis eats amphibians and small fishes in shallow water or on the water surface, and earthworms, insects, crustaceans, and miscellaneous invertebrates by probing deep in mud with its long bill (CDFG, 2006c).

The species nests and roosts amid dense, freshwater emergent vegetation such as bulrushes, cattails, reeds, or low shrubs over water. It breeds across the western United States northward to Montana, eastward to western Louisiana, and southward to South America. It winters from Southern California and Louisiana southward. It is an uncommon summer resident in sections of Southern California, a rare visitor in the Central Valley, and is more widespread in migration. Formerly more common, especially in the San Joaquin Valley, this species no longer regularly breeds anywhere in California (Remsen, 1978; CDFG, 2006c).

In the Central Valley, the historical threat to the white-faced ibis was the loss of wetlands from reclamation projects, including levee and drainage projects, agricultural conversions, and industrial and urban development. Recently, habitat loss and degradation consists of the conversion from suitable flood-irrigated agriculture crops to pressurized water-delivery systems and urbanization. In addition, traditional breeding areas on refuges are threatened with habitat degradation from lack of water as a result of reduced water allocations. Other threats to the ibis include predation, illegal shooting, and contamination (County of Sacramento, 2005).

The white-faced ibis may occur in wetland habitat within the Line 406, Line 407 West, and Line 407 East project segments.

# Bank Swallow (Riparia riparia)

The bank swallow is covered by the NBHCP. It is a locally common to uncommon resident in northern and central California during its breeding season. Because nesting only occurs in suitable habitat, breeding areas are spread throughout northern and central California in major lowland valleys and coastal areas where alluvial soils exist. Nesting colonies only occur in vertical banks or bluffs of friable soils suitable for burrowing by these small birds. Banks or bluffs are typically at least 3 feet tall to have some predator deterrence values, and some source of continual erosion is almost always present. Breeding habitat vegetation is extremely varied because breeding sites are mostly selected for the suitability of the soils. Throughout California, colonies are mostly located amidst lowland vegetation types, including riparian forests dominated by willow and Fremont cottonwood. Many colonies along the Sacramento and Feather rivers occur under cultivated crops, including deciduous orchards, irrigated row crops, and dryland grain crops. Coastal colonies are located under coastal grassland and coastal scrub communities, while colonies in montane environments in Shasta, Lassen, and Plumas counties occur in coniferous forests where pines (Pinus spp.) and firs (Abies spp.) dominate. Colonies in northeastern California occur under irrigated pasture, riparian forests, and desert shrub habitats (Garrison, 1998).

The major breeding population is confined to the Sacramento and Feather rivers and their major tributaries north of their confluence between Redding in Shasta County, and the Yolo Bypass in Yolo County (Laymon et al., 1988).

The primary threat to the bank swallow population is riparian habitat loss and degradation as a result of stream channelization, and bank protection and stabilization projects with the installation of riprap (CDFG, 2000).

The bank swallow may occur where vertical banks of friable soils exist in the Line 406, Line 407 West, and Line 407 East project segments.

## 6. REGULATORY BACKGROUND

#### FEDERAL ENDANGERED SPECIES ACT

The FESA protects plants and wildlife that are listed as endangered or threatened by the USFWS and the NMFS. Section 9 of the FESA prohibits the take of listed wildlife, where take is defined as "harass, harm, pursue, hunt, shoot, wound, kill, trap, capture, collect, or attempt to engage in such conduct" (50 CFR 17.3). For plants, this statute governs removing, possessing, maliciously damaging, or destroying any listed plant on federal land, and removing, cutting, digging up, damaging, or destroying any listed plant on non-federal land in knowing violation of state law (16USC1538). Under Section 7 of the FESA, federal agencies are required to consult with the USFWS and/or the NMFS if their actions, including permit approvals or funding, could adversely affect a listed plant or wildlife species or its critical habitat. Through consultation and the issuance of a biological opinion, the USFWS and/or the NMFS may issue an incidental take permit allowing take of the species that is incidental to another authorized activity, provided the action will not jeopardize the continued existence of the species. Section 10 of the FESA provides for issuance of incidental take permits to private parties, provided a habitat conservation plan (HCP) is developed.

## **MIGRATORY BIRD TREATY ACT**

The Migratory Bird Treaty Act (MBTA) implements international treaties devised to protect migratory birds and any of their parts, eggs, and nests from activities such as hunting, pursuing, capturing, killing, selling, and shipping, unless expressly authorized in the regulations or by permit. As authorized by the MBTA, the USFWS issues permits to qualified applicants for the following types of activities: falconry, raptor propagation, scientific collecting, special purposes (rehabilitation, education, migratory game bird propagation, and salvage), take of depredating birds, taxidermy, and waterfowl sale and disposal. The regulations governing migratory bird permits are in 50 CFR part 13 General Permit Procedures and 50 CFR part 21 Migratory Bird Permits. The State of California has incorporated the protection of birds of prey in Sections 3800, 3513, and 3503.5 of the Fish and Game Code.

#### MAGNUSON-STEVENS ACT

The Magnuson-Stevens Act, as amended by the Sustainable Fisheries Act of 1996, requires federal agencies to consult with the NMFS on activities that may adversely affect EFH. In addition, the law requires fishery-management councils to include descriptions of EFH and potential threats to EFH in all federal fishery-management plans. The Pacific Fishery Management Council amended the Pacific Coast Salmon Plan in 2000 to include descriptions of EFH for different salmonid species. EFH for chinook salmon was defined for fresh, estuarine, and marine waters.

Freshwater EFH for chinook salmon consists of four major components, including spawning and incubation, juvenile rearing, juvenile migration corridors, and adult migration corridors and holding habitat. Important features of EFH for spawning, rearing, and migration include substrate composition, water quality, water quantity, depth and velocity, channel gradient and

stability, food, cover and habitat complexity, space, access and passage, and floodplain and habitat connectivity.

Chinook salmon EFH includes all streams, lakes, ponds, wetlands, and other waterbodies currently or historically accessible to salmon in Washington, Oregon, Idaho, and California. Salmon EFH excludes areas upstream of longstanding naturally impassible barriers (i.e., natural waterfalls in existence for several hundred years), but includes aquatic areas above all artificial barriers except specifically cited impassible dams.

#### **FEDERAL CLEAN WATER ACT**

The federal Clean Water Act's (CWA) purpose is to "restore and maintain the chemical, physical, and biological integrity of the nation's waters." Section 404 of the CWA prohibits the discharge of dredged or fill material into waters of the United States without a permit from the USACE. The definition of waters of the United States includes rivers, streams, estuaries, the territorial seas, ponds, lakes, and wetlands. Wetlands are defined as those areas "that are inundated or saturated by surface or groundwater at a frequency and duration sufficient to support, and that under normal circumstances do support, a prevalence of vegetation typically adapted for life in saturated soil conditions" (33 CFR 328.3 7b). The U.S. Environmental Protection Agency also has authority over wetlands and may override a USACE permit. Substantial impacts to wetlands may require an individual permit. Projects that only minimally affect wetlands may meet the conditions of one of the existing Nationwide Permits. A Water Quality Certification or Waiver pursuant to Section 401 of the CWA is required for Section 404 permit actions; this certification or waiver is issued by the Regional Water Quality Control Board.

# RECOVERY PLAN FOR VERNAL POOL ECOSYSTEMS OF CALIFORNIA AND SOUTHERN OREGON

This recovery plan prepared by the USFWS (USFWS 2005b) features 33 species of plants and animals that occur exclusively or primarily within vernal pool ecosystems in California and southern Oregon, and that may occur in vernal pool habitat in the Line 407 East project segment. The overall goals of this recovery plan are to:

- achieve and protect in perpetuity self-sustaining populations of each species,
- de-list the 20 federally listed plant and animal species, and
- ensure the long-term conservation of the 13 species of special concern.

Interim goals of this recovery plan are to:

- stabilize and protect populations to prevent further decline of each species,
- conduct research necessary to refine reclassification and recovery criteria, and
- reclassify to threatened status those species listed as endangered.

The overall objectives of this recovery plan are to:

- ameliorate or eliminate the threats that caused the species to be federally listed as endangered
  or threatened, and to ameliorate any newly identified threats in order to be able to de-list or
  down-list these species;
- ameliorate or eliminate the threats that affect the species of special concern and ameliorate any newly identified threats in order to conserve these species;
- confirm the status of bearded popcorn flower (*Plagiobothrys hystriculus*), a species of special concern that is currently presumed extinct (If extant populations are discovered, the ultimate goal would be to ensure the long-term conservation of this species.); and
- promote natural ecosystem processes and functions by protecting and conserving intact vernal pools and vernal pool complexes.

# RECOVERY PLAN FOR THE SACRAMENTO/SAN JOAQUIN DELTA NATIVE FISHES

The Recovery Plan for the Sacramento/San Joaquin Delta Native Fishes (Recovery Plan) was prepared by the USFWS (USFWS 1995) in collaboration with a team of specialists and agencies, and includes recovery and restoration objectives for eight species of fish that utilize the Sacramento/San Joaquin Delta for a significant segment of their life history. The Recovery Plan includes one of the special-status species with the potential to occur near the project area, the Central Valley (Sacramento) late-fall-run chinook salmon.

The objective of the Recovery Plan is to restore wild populations of late-fall-run chinook salmon to optimum levels that can be supported by the remaining holding and spawning habitat in the Sacramento River by improving out-migrant conditions in the Delta. The Recovery Plan delineated actions believed to be necessary for the restoration and recovery of the eight species.

Recovery and restoration actions for the Sacramento late-fall-run chinook salmon include:

- providing passage of adults through the Delta to holding and spawning areas;
- improving spawning success through habitat improvements and protection of adults from harvest on the spawning grounds;
- providing passage flows for out-migrating juveniles;
- providing habitat for juvenile fish in the river;
- improving survival rates through the Delta;
- reducing catch in the ocean and stream fisheries;
- reducing the effects of hatchery fish on wild populations; and
- construction of redds on high terraces during flood events, which are subsequently exposed when flood flows recede.

#### DRAFT RECOVERY PLAN FOR THE GIANT GARTER SNAKE

The draft recovery plan for the federally threatened GGS, prepared by the USFWS (USFWS 1999b), examines loss and fragmentation of wetland habitats inhabited by the GGS within the

Central Valley of California. It also considers several species of special concern that occur in Central Valley wetlands that benefit from actions taken to recover the GGS. These species include the tricolored blackbird, white-faced ibis, northwestern pond turtle, and associated waterfowl.

The GGS inhabits agricultural wetlands and other waterways, such as irrigation and drainage canals, sloughs, ponds, small lakes, low-gradient streams, and adjacent uplands in the Central Valley. Because of the direct loss of natural habitat, the GGS relies heavily on rice fields in the Sacramento Valley, but also uses managed marsh areas in national wildlife refuges and state wildlife areas. Habitat loss and fragmentation, flood-control activities, changes in agricultural and land management practices, predation from introduced species, parasites, and water pollution are continuing threats and the main causes for the decline of this species.

The GGS has been given a recovery priority of 2C (full species, high degree of threat, high recovery potential) by the USFWS. The objective of the recovery plan is to de-list the GGS.

Recovery criteria have been designated in the plan, and include:

- monitoring, which shows that in 17 out of 20 years, 90 percent of the subpopulations in four recovery units contain both adults and young;
- all extant populations within the recovery unit are protected from threats that limit populations;
- supporting habitat within the recovery unit is adaptively managed and monitored;
- subpopulations are well connected by corridors of suitable habitat; and
- repatriation (reintroduction) has been successful at a specified number of suitable sites.

To satisfy these recovery criteria, the following actions have been recommended by the plan:

- Protect existing populations and habitat
- Restore populations to former habitat
- Survey to determine species distributions
- Monitor populations
- Conduct necessary research, including studies on demographics, population genetics, and habitat use
- Develop and implement incentive programs and an outreach and education plan

### **CONSERVATION BANKS AND PLANS**

The PG&E Line 406 and Line 407 Pipeline Project will cross land covered by the following three conservation banks or plans. PG&E will coordinate with the administrators of these three areas and the USFWS to mitigate for temporary impacts to conservation bank or plan lands associated with construction of the pipeline.

#### **River Ranch Conservation Bank**

The River Ranch Conservation Bank, managed by Wildlands, Inc., is an approximately 3,600-acre mitigation bank located west of the Sacramento River in Yolo County. The bank sells conservation credits for VELB, Swainson's hawk, agricultural, and wetland impacts in a primary service area, including all of Sutter, most of Sacramento, and portions of San Joaquin, Amador, Colusa, Yolo, Napa, Solano, El Dorado, Placer, Nevada, and Yuba counties. Extended coverage includes parts of Tehama, Glenn, Butte, Plumas, and Sierra counties. As of May 2008, there were approximately 155 acres of VELB mitigation land comprising up to 3,763 units of VELB habitat, up to 800 acres of Swainson's hawk habitat available for conservation easement, up to 2,000 acres available for agricultural mitigation, and land that will be available for mitigation of jurisdictional seasonal wetland impacts.

#### Natomas Basin Habitat Conservation Plan

The NBHCP covers approximately 53,537 acres of land within the Natomas Basin in northern Sacramento County and southern Sutter County that has historically been utilized for agriculture. The Natomas Basin is bound by Cross Canal on the northwest corner, the Sacramento River on the west, the American River on the south, and the Natomas East Main Drainage Canal (Steelhead Creek) on the east. The Natomas Basin Conservancy acts as the plan operator for the NBHCP, and acquires and manages habitat land for the benefit of the 22 species covered under the plan.

The purpose of the NBHCP is to promote biological conservation in conjunction with economic and urban development in the permit areas. The NBHCP establishes a multi-species conservation program to minimize and mitigate expected take of covered species that could result from development, including GGS and Swainson's hawk. The NBHCP requires mitigation for designated types of development within the NBHCP area boundaries, including public and private utilities. Compliance includes the requirements for land and/or fee dedication, as well as the application of measures to avoid, minimize, and mitigate the take of species covered by the NBHCP.

A portion of the land that will be crossed by the PG&E Line 407 West and Line 407 East project segments is located in an area permitted for development in Sutter County. Projects in this area require that Sutter County issue an Urban Development Permit to allow the work to proceed under the requirements of the NBHCP. Private or public actions that are covered activities under the NBHCP may also be subject to separate Section 7 review if those actions are authorized, carried out, or funded by federal agencies. Incidental take for covered activities carried out by third-party developers acting under the authority of an Urban Development Permit issued by Sutter County will be granted under the Incidental Take Permit issued to Sutter County by the USFWS, and is subject to the take mitigation, minimization, and avoidance measures provided for under the NBHCP. Incidental take coverage for the federal action agency is granted through the incidental take statement issued with the USFWS's Section 7 biological opinion.

# **Draft Placer County Conservation Plan**

In 2000, the Board of Supervisors directed staff to initiate the implementation of the Placer Legacy Program. As part of that direction, staff initiated the preparation of a Natural Community Conservation Plan and Habitat Conservation Plan to comply with the California and Federal Endangered Species Acts and the federal CWA related to wetlands. That effort, now referred to as the proposed Placer County Conservation Plan, is intended to address the impacts associated primarily with unincorporated growth in western Placer County and growth associated with the build out of the City of Lincoln's updated general plan. Development will require the preservation of approximately 54,300 acres of land between now and 2050, and implementation and land protection measures will be managed in perpetuity.

Conservation planning within Placer County is taking place in phases. The first phase is the development of a plan for the western portion of the County. The draft plan (February 2005) specifies the following techniques for minimizing impacts to wetlands and aquatic ecosystems when constructing utility lines.

- Aquatic and Wetland Goal 3: Protect aquatic and wetland ecosystems within reserves from human and livestock disturbances.
- 3.1: Manage vehicle use, utility crossings, and flood control activities within aquatic habitat by minimizing steam crossings that can harm watershed processes by disrupting fish passage, creating sedimentation, modifying channels, and changing drainage patterns.
- 3.1.1: Limit vehicle crossings and utility crossings to specified locations where impacts can be minimized by using bridges instead of culverts, sizing bridges to a minimum width, designing culverts to pass at least the 100-year flood event, and ensuring regular and longterm monitoring and maintenance.

## Pacific Gas and Electric Company VELB Conservation Program

In 2003, PG&E developed a conservation program in consultation with the USFWS to manage mitigation of impacts to VELB resulting from their ongoing maintenance and operation of electric and natural gas transmission and distribution (USFWS, 2003). This conservation program (program) outlines best management practices (BMPs) and avoidance measures intended to minimize impacts to VELB. While the Line 406 and Line 407 Pipeline Project will consist of new construction and will not be considered a maintenance or operation project, many of the measures outlined in the program will be implemented to minimize disturbance of existing elderberry shrubs that provide VELB habitat within or near the project ROW. These avoidance and minimization measures are discussed in detail in Section 8 of this report.

#### 7. EFFECTS ANALYSIS

The following section describes impacts to habitat types, species, and critical habitat that may result from construction of the project. Temporary and permanent impacts are described for all habitats and species. Additionally, direct and indirect impacts are discussed for each species and critical habitat that may be affected by the project. These types of impacts are described below.

• Temporary Impacts: Construction of the Line 406, Line 407 West, and Line 407 East segments of the project will require temporary disturbance of an approximate 100-foot-wide ROW. Construction of the Powerline Road DFM segment will require temporary disturbance to an approximate 60-foot-wide ROW. In certain areas, the ROW may be narrowed to avoid impacts to sensitive habitats and special-status species. In other areas, additional workspace needs may require that the ROW be expanded beyond the 100- or 60-foot widths.

Potential temporary construction impacts may include loss of foraging and/or nesting habitat, decreased habitat value, disturbance of nesting sites, or habitat fragmentation. However, the majority of these impacts will be temporary, as PG&E plans to restore all disturbed habitats within the ROW following construction. Temporary impacts resulting from construction activities will be reduced to less than significant levels with the implementation of the avoidance, minimization, and mitigation measures outlined in Section 8 of this report.

• **Permanent Impacts:** The Line 406 and Line 407 Pipeline Project consists of the construction of an underground natural gas pipeline and approximately five small aboveground yards. Because the pipeline will be installed underground, permanent impacts that may result from project construction are only anticipated where the aboveground yards will permanently convert existing habitat.

Permanent impacts to special-status species may consist of loss of suitable foraging, nesting, roosting, breeding, aestivation, or hibernation habitat. However, permanent impacts will be reduced to less than significant levels by avoiding location of permanent structures in sensitive habitat to the maximum extent feasible, by properly restoring the project ROW and work areas, and by replacing sensitive habitat features such as seasonal wetlands and vernal pools through restoration and compensatory mitigation.

- **Direct Impacts:** Direct impacts are defined in the FESA as effects to species or their critical habitat that occur during the implementation of a project. These impacts are likely to result from construction of the project, but are not likely to continue once construction is complete.
- Indirect Impacts: Indirect impacts are defined in the FESA as effects that occur to species or their critical habitat after implementation of the project is complete. These effects are caused by or result from project activities and are reasonably certain to occur.

# **PLANT COMMUNITIES AND HABITAT TYPES**

Project impact acreages to habitat types are summarized in Table 5.

**Table 5: Project Impact Acreages** 

Habitat Type	Temporary Impact Acreage	Permanent Impact Acreage
Agricultural	307.1	2.5
Rice	57.4	0.2
Row crops	238.4	0.3
Orchards	11.3	2.0
Annual grassland	118.5	1.1
Developed/ornamental	21.3	0.1
Oak woodland	0.7	0.0
Riparian woodland	0.2	0.0
Riverine	0.5	0.0
Wetlands	6.4	0.0
Fresh emergent wetlands	0.0	0.0
Seasonal wetlands and swales	6.4	0.0
Vernal pools and swales	0.0	0.0

# **Agricultural Lands**

# Temporary Impacts

Construction of the project will temporarily impact approximately 307 acres of agricultural lands (approximately 238 acres of row crops, 57 acres of rice fields, and 11 acres of orchards). Impacts may include the temporary loss of portions of agricultural fields where the ROW will be located, or disruption of irrigation flows in row crops. Some trees will be removed from the ROW in the limited orchards in the project area. Following construction, a majority of agricultural lands disturbed during installation of the pipeline will be allowed to return to their previous land use, including replanting trees in orchards. However, some impacts will be permanent, as described below. PG&E will restore the ROW as agreed upon with landowners following completion of

construction activities. Additionally, PG&E will implement the mitigation measures outlined in Section 8 to minimize potential temporary construction impacts to agricultural habitat.

# Permanent Impacts

The construction of the five permanent structures, including pressure limiting, pressure regulating, and metering stations and main line valve lots, and maintenance of the permanent ROW will permanently remove approximately 2.5 acres of agricultural habitat, including 0.2 acre of rice, 0.3 acre of row crops, and 2 acres of orchards. Orchards will be permanently impacted where a 30-foot-wide permanent strip of the permanent ROW centered on the pipeline will be maintained by PG&E to keep the area free of deep-rooted vegetation for safety purposes. Orchards will not be allowed to be replanted in this area.

## **Annual Grasslands**

# Temporary Impacts

Construction of the project will temporarily impact approximately 119 acres of grassland habitat. Grasslands will be cleared and graded as necessary during preparation of the ROW. Sensitive areas located in annual grasslands such as vernal pools and burrowing owl habitat will be avoided or impacts minimized using the mitigation measures outlined in Section 8 of this report.

## Permanent Impacts

The construction of the Capay Metering Station and the Baseline Road Pressure Limiting Station will permanently remove approximately 1.1 acres of grassland habitat.

# **Developed/Ornamental**

#### Temporary Impacts

Construction of the project will temporarily impact approximately 21 acres of developed/ornamental habitat. This habitat type is exposed to a regular regime of modification from landscaping and human influence and does not provide a great amount of habitat value to special-status species, with the exception of larger trees that may provide nesting opportunities for species like the Swainson's hawk. Where possible, clearing of the ROW will avoid removing potential nesting trees from developed/ornamental habitat. The ROW will be restored in accordance with landowner agreements following construction.

# Permanent Impacts

Construction of the project will permanently impact approximately 0.1 acre of developed/ ornamental habitat where the Powerline Road Pressure Regulating Station will be constructed. No other permanent impacts to this habitat type are expected.

#### Oak Woodland

# Temporary Impacts

Impacts to oak woodland habitat resulting from project construction are expected to be minimal as there is not much of this habitat type within the project ROW, and because PG&E plans to route around or under existing trees and to avoid tree removal during construction to the maximum extent feasible. The ROW will cross approximately 0.7 acre of this habitat type. PG&E will work with a certified arborist to determine the best routing options for crossing the small portion of oak woodland habitat in the project ROW, and will comply with all ordinances to replace trees as necessary if damage occurs as a result of construction of the project. In some cases, trimming and treatment of roots and branches may be necessary to install the pipeline where the ROW crosses near existing trees. PG&E will monitor the survival of any trees that require trimming and will replace any trees that do not survive according to the methods outlined in the Restoration and Monitoring Plan to be prepared by PG&E prior to construction in coordination with the appropriate agencies.

Oak trees exist within the project ROW in other habitat types besides oak woodland, and it is possible that a few select oak trees may need to be trimmed or removed to facilitate safe installation of the pipeline. PG&E will replace any trees that are removed or that do not survive trimming as a result of pipeline construction according to the methods outlined in the Restoration and Monitoring Plan.

## Permanent Impacts

Permanent impacts to oak woodland are not expected to result from the project because no aboveground facilities will be located in this habitat type. While it is not anticipated, PG&E will replace and monitor the survival of any oak trees that are damaged or removed as a result of the project, according to the replacement ratios to be outlined in the Restoration and Monitoring Plan.

# Riparian Woodland

### **Temporary Impacts**

Riparian woodland is located adjacent to the Sacramento River, the Yolo Bypass, and some of the other larger waterways in the project area. Temporary workspace is planned in approximately 0.2 acre of riparian woodland adjacent to a canal just west of the Sacramento River along CR 16, and near the east levee of the Sacramento River where the bore pit will be located for the HDD of the river. No nesting trees are located in these areas, though elderberry shrubs may occur near the CR 16 canal. Temporary impacts could include removal of riparian vegetation and temporary loss of suitable habitat for species that utilize this habitat type.

# Permanent Impacts

Permanent impacts to riparian woodland are not expected to result from the project because the pipeline will be installed underground and no aboveground facilities will be located in this habitat type. PG&E will restore any riparian trees or elderberry shrubs that are damaged as a

result of construction according to the measures to be outlined in the Restoration and Monitoring Plan.

#### Riverine

## **Temporary Impacts**

Construction under riverine habitat in larger waterways such as the Sacramento River, Knights Landing Ridge Cut, Steelhead Creek, and some of the larger irrigation canals will be conducted using HDD methods in order to minimize the potential for impacts. Smaller waterways that provide riverine habitat will be crossed by bores or open-cut construction methods. Where riverine habitat is bored, impacts are not expected to result from project construction. Project construction will temporarily impact approximately 0.5 acre of riverine habitat in small irrigation or drainage canals where open-cut construction will be implemented.

While it is not anticipated, temporary impacts to crossings of riverine habitat could result if a frac-out occurs during HDD activities. PG&E will prepare an HDD Fluid Release Contingency Plan that will address methods for minimizing the potential for impacts that could result from a frac-out, and will implement BMPs outlined in PG&E's Water Quality Construction Best Management Practices Manual to minimize impacts to riverine habitat.

# Permanent Impacts

The pipeline will be installed under all major waterways, and all smaller waterways will be crossed using dry-crossing methods. Any open cuts of dry crossings will be restored to preconstruction conditions following installation of the pipeline. Therefore, permanent impacts to riverine habitat are not expected to result from construction of the project.

#### Wetlands

Wetland types that occur in the project area consist of freshwater emergent wetlands, seasonal wetlands and swales, and vernal pools and swales. Because vernal pools and swales support a number of special-status species and because mitigation for impacts to these features is required at a different ratio than for those impacts to other wetland features, discussions of potential impacts to wetlands are broken into two sections below: fresh emergent/seasonal wetlands and swales, and vernal pools and swales.

# Freshwater Emergent Wetlands, Seasonal Wetlands, and Seasonal Swales

## **Temporary Impacts**

Freshwater emergent wetlands are present in Curry Creek, Steelhead Creek, Knights Landing Ridge Cut, Tule Canal, and some of the other irrigation and drainage canals that cross the project alignment. All freshwater emergent wetlands delineated by Gallaway in the Line 407 project area will be avoided by HDD or bore construction techniques, which will place the pipeline under the feature without surface impacts. Where HDD or bore techniques are not feasible, and where the appropriate permits have been obtained, a small amount of this habitat type may be temporarily impacted during open-cut construction of the pipeline across irrigation or drainage canals. Any

temporary impacts to freshwater emergent wetland habitat will be restored as described in Section 8 and as outlined in the Restoration and Monitoring Plan to be prepared by PG&E in coordination with the appropriate agencies prior to construction.

Approximately 6.4 acres of seasonal wetlands and seasonal swales exist in the project ROW, all of which are located in the Line 407 East project segment. These wetlands may be temporarily impacted by clearing and grading activities. PG&E will avoid seasonal wetlands during construction to the maximum extent feasible by narrowing the ROW, adjusting the route, or drilling under these features. Impacts to seasonal wetlands will be further minimized through implementation of the mitigation measures outlined in Section 8. Any temporary impacts to seasonal wetland or seasonal swale habitat will be restored as outlined in the Restoration and Monitoring Plan to be prepared by PG&E prior to construction.

# Permanent Impacts

No permanent structures are planned to be constructed in freshwater emergent wetlands, seasonal wetlands, or seasonal swales. Temporarily impacted wetland features will be restored to preconstruction conditions once the pipe has been installed. Permanent impacts to fresh emergent wetlands, seasonal wetlands, and seasonal swales are not expected to result from construction of the project.

#### **Vernal Pools and Swales**

# Temporary Impacts

All vernal pools and swales will be avoided during construction by implementing HDD or bore crossing methods to install the pipeline under these features, or by narrowing the ROW to avoid these features. Direct surface impacts are not anticipated to result from clearing, grading, or trenching activities. Indirect impacts may occur to approximately 0.9 acre of vernal features where construction will occur within 250 feet of hydrologically-connected features that are down gradient of the ROW. Indirect impacts could include siltation or contamination of pools from runoff leaving the ROW that leads to decreased habitat value or loss of habitat.

Indirect impacts to vernal pool and swale habitat will be minimized or avoided completely by implementation of BMPs and the mitigation measures outlined in Section 8 of this report. Any indirectly impacted vernal pools or swales will be restored as described in the Restoration and Monitoring Plan. Additionally, PG&E will follow any mitigation ratio requirements of the USFWS to compensate for impacts to vernal pool or swale habitat.

#### Permanent Impacts

Permanent impacts to vernal pools or swales are not expected to occur, as all of these features will remain undisturbed during construction. However, indirect impacts to vernal features could result if sediment or contamination resulting from accidental construction-related spills, as described above. The USFWS often considers any direct or indirect impacts to vernal features to be permanent due to the complex nature of the subsoils that cause vernal features to pond water for extended periods of time, and the sensitivity of these features to modification of hydrology or water quality. PG&E will restore any vernal features that may be indirectly impacted during

construction, as well as compensate for impacts to vernal features as needed according to a mitigation ratio to be agreed upon with the USFWS, as described further in Section 8.

#### SPECIAL-STATUS PLANT SPECIES

No special-status plant species listed by the USFWS or covered by the NBHCP or the USFWS Recovery Plan for Vernal Pool Ecosystems of California and Southern Oregon (2005b) were found during focused surveys of the project area. However, suitable habitat does exist in the project action area and PG&E will take the proper precautions to avoid any potential indirect impacts to suitable habitat through implementation of BMPs and the mitigation measures described in Section 8 of this report.

Because special-status plants were not found in protocol-level surveys and are not likely to occur in the project area, temporary, permanent, direct, and indirect impacts to these species are not expected to result from the project.

#### SPECIAL-STATUS WILDLIFE SPECIES

#### **Vernal Pool Invertebrates**

Potential impacts would be similar for all vernal pool invertebrate species considered by this biological assessment. Therefore, the following discussion of temporary, permanent, direct, and indirect impact applies to all special-status vernal pool invertebrates that could potentially be affected by the project, including the vernal pool fairy shrimp, vernal pool tadpole shrimp, and Conservancy fairy shrimp.

#### **Temporary Impacts**

Construction is planned to take place in the dry season when vernal pool invertebrate habitat will be dry and the species will not be present in live form (only cysts are expected to be present, if at all). Vernal features will be avoided during construction; therefore, no temporary impacts are anticipated to occur.

# Permanent Impacts

Any alteration or contamination of soils within vernal pools, or modification of hydrology that directly connects to vernal pools within the ROW or 250 feet down gradient of the ROW may result in permanent impacts to vernal pool invertebrates. With implementation of BMP's and the measures outlined in Section 8 below, no permanent impacts are anticipated to result from the project.

## Direct Impacts

Construction of the project is scheduled to take place in the dry season when live vernal pool invertebrate species are not likely to be present, and will avoid direct impacts to vernal features. Therefore, direct impacts to these species are not anticipated to occur.

Indirect impacts to vernal pool invertebrate species may include reduced feeding opportunities or loss of habitat resulting from watershed pollution or hydrology alterations if construction-related runoff and/or sedimentation is allowed to enter vernal features that are hydrologically-connected to the ROW.

# Valley Elderberry Longhorn Beetle

## Temporary Impacts

Temporary impacts to VELB could include temporary loss of habitat if elderberry shrubs must be trimmed during preparation of the ROW, or decreased habitat value resulting from construction disturbances within the 100-foot buffer required by the USFWS. However, it is not anticipated that any elderberry shrubs will need to be removed or transplanted, although the ROW may be within 50 feet of existing shrubs along some portions of the project alignment.

# Permanent Impacts

Permanent impacts to the VELB could result if elderberry shrubs are removed during construction and are not replaced, or if direct mortality of the species occurs as a result of the project. However, it is not anticipated that project construction will require removal or transplanting of any elderberry shrubs, though work may be required within 50 feet of elderberry shrubs that exist in the project action area.

# Direct Impacts

Direct impacts to VELB could include loss of suitable habitat, direct mortality, or decreased habitat value if elderberry shrubs are removed or trimmed during construction.

#### Indirect Impacts

Indirect impacts could include reduced available habitat or decreased habitat value if elderberry shrubs that must be removed during construction are not replanted or transplanted, or if the ROW is not properly restored.

# Fish, Critical Habitat, and Essential Fish Habitat

Because potential impacts would be similar for all fish species considered by this BA, the following impact discussions apply to all special-status fish species that may be affected by the project, including green sturgeon, steelhead, and chinook salmon.

With the exception of the Yolo Bypass, all waterways in the project area that have been designated as critical habitat, that have the potential to support special-status fish species, or that provide EFH to chinook salmon will be crossed using HDD methods. This will significantly reduce potential impacts to these species and habitats as compared to other crossing methods such as open-cut construction.

The Yolo Bypass will be crossed using traditional pipeline construction methods over most of its width, and HDD will be used to cross under the levees and canals that run along its borders. The trenched portions of the Yolo Bypass will be dry during construction and are not expected to host any fish species at that time. All trenched areas of the Yolo Bypass will be restored to preconstruction conditions prior to the rainy season when the area is likely to provide suitable habitat for fish. Agricultural practices in the project ROW within the bypass include a regular schedule of earth-disturbing activities such as discing, ripping, and trenching for irrigation ditches. Construction of the project is not expected to cause earth disturbances to the area that are significantly beyond the existing practices, and, therefore, are not expected to have significant impacts to this area.

# Temporary Impacts

Temporary impacts to special-status fish, critical habitat, or chinook salmon EFH could result if sedimentation or accidental spills of hazardous materials are allowed to enter project waterways, or if a frac-out occurs during the HDD process, resulting in decreased water quality or temporary loss of suitable spawning, rearing, or foraging habitat.

The Yolo Bypass will be disturbed during construction, but will not affect special-status fish species, critical habitat, or EFH for chinook salmon because this area provides only seasonal habitat and water and fish will not be present in the trenched portions of the bypass during construction. Additionally, the ROW will be restored prior to the rainy season, as described above. PG&E will implement BMPs and the mitigation measures described in Section 8 to minimize potential temporary impacts to special-status fish species, critical habitat, and chinook salmon EFH.

#### Permanent Impacts

Permanent impacts to special-status fish species, their critical habitat, or chinook salmon EFH are not expected to result from construction of the project because the pipeline will be installed using HDD methods under any waterways that could potentially support special-status fish species, and the trenched portions of the Yolo Bypass will be restored to preconstruction conditions once the pipeline has been installed. Restoration will be completed before the Yolo Bypass floods and could potentially provide access to fish. Once construction is complete, no other potential impacts to these species or disturbance of their suitable habitat are expected.

#### Direct Impacts

Direct impacts to special-status fish species, critical habitat, or chinook salmon EFH could include decreased water quality or sedimentation if hazardous materials are allowed to enter waterways or if a frac-out occurs during an HDD crossing.

#### Indirect Impacts

Indirect impacts to special-status fish species, critical habitat, or chinook salmon EFH could result if the trenched portions of the Yolo Bypass are not properly restored following construction or if accidental spills occur that are not properly cleaned up, and sediment or

contaminants are washed into waterways after construction is complete. Waterways that are crossed using HDD methods are not expected to have any indirect effects.

# California Tiger Salamander

## **Temporary Impacts**

Temporary impacts to the CTS could include loss or fragmentation of upland habitat, or siltation or contamination of suitable hydrologically-connected aquatic habitat within 200 feet of the ROW.

#### Permanent Impacts

Permanent impacts to CTS could include direct mortality; permanent loss of foraging, breeding, or aestivation habitat; or permanent modification of the hydrology of aquatic habitat features that are down gradient and hydrologically-connected to the ROW if the ROW is not properly restored.

## Direct Impacts

Direct impacts to CTS could include mortality due to construction activities (i.e. roadkill, loss of protective habitat leading to increased predation), or loss or fragmentation of habitat.

# Indirect Impacts

Indirect impacts to CTS could include loss of foraging or breeding opportunities due to habitat fragmentation, or impacted water quality or hydrology in suitable aquatic habitat if hazardous materials are accidentally spilled and not properly cleaned up or if sediment is allowed to leave the ROW and deposit in hydrological features utilized by CTS after construction is complete.

# Western Spadefoot Toad

#### Temporary Impacts

Temporary impacts to the western spadefoot toad could include habitat loss resulting from clearing and grading of the ROW, or watershed pollution caused by accidental construction-related spills or runoff. Temporary habitat fragmentation may result if the project ROW divides existing areas of suitable habitat.

### Permanent Impacts

Permanent impacts to the western spadefoot toad could include direct mortality; permanent loss of foraging, breeding, or aestivation habitat; or permanent modification of the hydrology of aquatic habitat features that are down gradient and hydrologically-connected to the ROW if the ROW is not properly restored.

# Direct Impacts

Direct impacts to the western spadefoot toad could include mortality, loss of habitat, habitat fragmentation, or loss of foraging opportunities resulting from clearing of the ROW.

Indirect impacts to the western spadefoot toad could include loss of habitat or breeding opportunities if the hydrology of suitable wetlands is altered by sedimentation or construction activities, or habitat fragmentation if the ROW is not properly restored.

#### **Northwestern Pond Turtle**

## Temporary Impacts

Temporary impacts to the northwestern pond turtle could include loss of habitat resulting from clearing and grading activities or watershed pollution from accidental construction-related spills or runoff. HDD and bore construction methods will place the pipeline under many of the project area waterways that contain suitable habitat for the turtle with minimal (if any) disturbance.

# Permanent Impacts

Permanent impacts to the northwestern pond turtle could include direct mortality or permanent loss of foraging, breeding, or hibernation habitat if suitable aquatic or upland habitat is open cut or if the ROW is not restored.

## Direct Impacts

Direct impacts to northwestern pond turtle could include mortality, loss of foraging opportunities, habitat fragmentation, or loss of aquatic or upland habitat.

## Indirect Impacts

Indirect impacts could include loss of habitat if the project ROW is not properly restored.

#### **Giant Garter Snake**

# Temporary Impacts

Temporary impacts to the GGS could include loss of habitat, habitat fragmentation, or reduced foraging or breeding opportunities where the ROW will temporarily remove flooded portions of rice fields and adjacent upland habitat.

#### Permanent Impacts

Permanent impacts to the GGS could include direct mortality or permanent loss of foraging, breeding, or hibernation habitat if the ROW is not properly restored.

#### Direct Impacts

Direct impacts could include mortality, loss of foraging or breeding opportunities or habitat, or habitat fragmentation.

Indirect impacts could include loss of foraging, breeding, or hibernation opportunities or habitat if the ROW is not properly restored.

#### **Tricolored Blackbird**

## **Temporary Impacts**

Temporary impacts to the tricolored blackbird could include loss of habitat, loss of foraging opportunities resulting from construction or clearing of the ROW, or nesting activity disruption resulting from construction noise.

# Permanent Impacts

Permanent impacts to the tricolored blackbird could include direct mortality if nesting disturbance results in loss of young or eggs, or loss of habitat if the project ROW is not properly restored.

## Direct Impacts

Direct impacts could include loss of habitat or loss of foraging or nesting opportunities resulting from clearing of the ROW, or direct mortality if nesting disturbance results in loss of young or eggs.

# Indirect Impacts

Indirect impacts could include loss of foraging habitat if the ROW is not properly restored.

# **Burrowing Owl**

#### Temporary Impacts

Temporary construction impacts to the burrowing owl could include loss of foraging or nesting habitat resulting from clearing and grading of the ROW, or nesting activity disruption resulting from construction noise that causes a loss of young or eggs, species harassment, or displacement.

#### Permanent Impacts

Permanent impacts to the burrowing owl could include direct mortality or permanent loss of foraging or nesting habitat if the ROW is not properly restored.

# Direct Impacts

Direct effects resulting from pipeline construction could include habitat destruction resulting in loss of cover or foraging opportunities, nesting activity disruption resulting from construction noise, displacement, or direct mortality.

Indirect effects could include adverse habitat modification that results in loss of future foraging or nesting opportunities.

## Swainson's Hawk

## **Temporary Impacts**

Temporary construction impacts to the Swainson's hawk could include loss of nesting or foraging opportunities resulting from clearing and grading of the ROW, nesting activity disruption resulting from construction noise, or displacement.

# Permanent Impacts

Permanent impacts to the Swainson's hawk could include loss of nesting or foraging opportunities if the ROW is not properly restored, or if suitable nesting trees are removed during construction, or direct mortality.

## Direct Impacts

Direct impacts to the Swainson's hawk could include loss of nesting or foraging opportunities resulting from clearing of the ROW, nesting activity disruption resulting from construction noise, or displacement.

# Indirect Impacts

Indirect impacts to the Swainson's hawk could include adverse habitat modification that results in loss of future foraging and/or nesting opportunities.

#### Western Yellow-billed Cuckoo

### **Temporary Impacts**

Temporary construction impacts to the western yellow-billed cuckoo could include loss of nesting or foraging opportunities resulting from clearing and grading of the ROW, nesting activity disruption resulting from construction noise, or displacement.

#### Permanent Impacts

Permanent impacts to the western yellow-billed cuckoo could include loss of nesting or foraging opportunities if the ROW is not properly restored, or if suitable nesting trees are removed during construction, or direct mortality.

# Direct Impacts

Direct impacts to the western yellow-billed cuckoo could include loss of nesting or foraging opportunities resulting from clearing of the ROW, nesting activity disruption resulting from construction noise, or displacement.

Indirect impacts to the western yellow-billed cuckoo could include adverse habitat modification that results in loss of future foraging and/or nesting opportunities.

# **Bald Eagle**

## **Temporary Impacts**

Temporary impacts to the bald eagle are not expected because this species is not likely to occur in the project area during construction.

## Permanent Impacts

Permanent impacts to the bald eagle could include loss of suitable stopover or foraging habitat if the ROW is not properly restored, though a majority of the suitable habitat in the project area consists of riparian woodland adjacent to the Sacramento River and other larger waterways, and this habitat will not be impacted by construction of the project.

## Direct Impacts

Direct impacts to the bald eagle are not expected because this species is not likely to occur in the project area during construction.

## Indirect Impacts

Indirect impacts to the bald eagle are not expected to occur because the project is not likely to impact any suitable habitat for the bald eagle after construction is complete.

# Loggerhead Shrike

#### Temporary Impacts

Temporary construction impacts to the loggerhead shrike could include loss of nesting or foraging opportunities resulting from clearing and grading of the ROW, nesting activity disruption resulting from construction noise, or displacement.

#### Permanent Impacts

Permanent impacts to the loggerhead shrike could include loss of nesting or foraging opportunities if the ROW is not properly restored, or if suitable nesting trees are removed during construction, or direct mortality.

#### Direct Impacts

Direct impacts to the loggerhead shrike could include loss of nesting or foraging opportunities resulting from clearing of the ROW, nesting activity disruption resulting from construction noise, or displacement.

Indirect impacts to the loggerhead shrike could include adverse habitat modification that results in loss of future foraging or nesting opportunities.

#### White-faced Ibis

## **Temporary Impacts**

Temporary construction impacts to the white-faced ibis could include loss of nesting or foraging opportunities resulting from clearing and grading of the ROW, nesting activity disruption resulting from construction noise, or displacement.

# Permanent Impacts

Permanent impacts to the white-faced ibis could include loss of nesting or foraging opportunities if the ROW is not properly restored, or if suitable nesting trees are removed during construction, or direct mortality.

## Direct Impacts

Direct impacts to the white-faced ibis could include loss of nesting or foraging opportunities resulting from clearing of the ROW, nesting activity disruption resulting from construction noise, or displacement.

# Indirect Impacts

Indirect impacts to the white-faced ibis could include adverse habitat modification that results in loss of future foraging or nesting opportunities.

#### **Bank Swallow**

# Temporary Impacts

Temporary construction impacts to the bank swallow could include loss of nesting or foraging opportunities resulting from clearing and grading of the ROW, nesting activity disruption resulting from construction noise, or displacement.

#### Permanent Impacts

Permanent impacts to the bank swallow could include loss of nesting or foraging opportunities if the ROW is not properly restored, or if suitable nesting trees are removed during construction, or direct mortality.

# Direct Impacts

Direct impacts to the bank swallow could include loss of nesting or foraging opportunities resulting from clearing of the ROW, nesting activity disruption resulting from construction noise, or displacement.

Indirect impacts to the bank swallow could include adverse habitat modification that results in loss of future foraging or nesting opportunities.

# **Operation and Maintenance**

Operation and maintenance activities are not expected to have permanent impacts to sensitive habitats or special-status species, as all aboveground structures will be located in fenced yards within previously disturbed areas, agricultural land, or nonnative grassland, and will require minimal maintenance once construction is complete. Routine maintenance along the majority of the line will consist of quarterly to annual patrolling (e.g., foot or aerial patrol), cathodic protection, and surveys, and will not require significant disturbance of habitat along the ROW. Within the project action area, construction and maintenance vehicles will remain on designated project access routes and existing surfaced roads. PG&E has an ongoing worker education program to educate staff in recognizing and avoiding sensitive habitats in order to minimize impacts during maintenance and operation.

#### INTERRELATED AND INTERDEPENDENT EFFECTS

This project activity is not interrelated with any other action, and there are no known interdependent effects.

#### **CUMULATIVE EFFECTS**

Cumulative effects include the effects of future state, Tribal, local, or private actions that are reasonably certain to occur in the action area considered in this BA. Future federal actions that are unrelated to the proposed action are not considered in this section because they will be subject to separate consultation pursuant to Section 7 of the FESA.

The project may contribute to the cumulative effects to special-status species and their habitats resulting from numerous developments and road expansions that are planned in the project area. Planned developments in the area include the Placer Vineyards Specific Plan, the Dry Creek Community Plan, the Curry Creek Community Plan, the Sierra Vista Specific Plan, the South Sutter Plan Area, and the Metro Air Park. In addition, road expansions are planned for Baseline and Riego roads between Highway 70/99 and Fiddyment Road, and for many of the side streets in the area that are currently limited to two lanes.

These new developments and road expansions are likely to permanently impact the habitats of special-status species, including rare plants and invertebrates associated with vernal pools, raptors and other avian species that utilize grasslands and agricultural lands for foraging and roosting, and GGS in the western portion of the project area. These impacts may include take of special-status species, fragmentation or permanent loss of habitat, or reductions in the quality of habitat.

While the project may contribute to the cumulative effects resulting from new development and road expansion, most of the impacts from the project are going to be temporary in nature, as

habitat will be restored to preconstruction conditions following the completion of construction activities. It is likely that many of the habitats temporarily impacted by project construction will be fully restored by the time construction begins for many of the new developments planned in the area.

Cumulative impacts will be minimized by constructing the pipeline to follow existing roadways such that fragmentation of habitat will be minimized. To the extent possible, the project will be constructed in areas that have previously been disturbed, or that are associated with landscape buffers along the expanded road segments.

#### **ESSENTIAL FISH HABITAT**

The project action area includes designated EFH for chinook salmon, as outlined by the Pacific Fishery Management Council in amendments to the Pacific Coast Salmon Plan (refer to Section 6 of this report). Effects of the project on EFH are included in "Fish, Critical Habitat, and Essential Fish Habitat" in Section 7 of this report. Therefore, further analysis and description of potential effects to EFH was deemed unnecessary.

# 8. IMPACT AVOIDANCE AND MINIMIZATION RECOMMENDATIONS

The following mitigation measures will be implemented by PG&E to avoid or minimize the potential impacts to biological resources that may result from project construction, operation, and maintenance. These mitigation measures have been grouped into two categories: general measures and species- or habitat-specific measures.

General mitigation measures apply to the entire project route, and are organized into preconstruction, during construction, and postconstruction measures. General mitigation measures include worker education training, erosion control, ROW restoration, and seasonal construction-timing restrictions.

Specific measures include those that will be implemented for specific species or habitat types, and detail procedures that will be utilized such as stream-crossing techniques, migratory and nesting bird surveys and monitoring, and vernal pool avoidance and minimization measures. Several of the species- and habitat-specific mitigation measures may be subject to further refinement in discussion with the appropriate resource agencies during the permitting process.

#### **General Preconstruction**

MM 1: Project Maps: Detailed construction maps showing location of sensitive environmental resources, construction sites and related features, environmental protection measures, and access routes will be provided to construction supervisors, and will be available to the construction crew members and environmental monitors prior to during construction activities.

MM 2: Worker Training: PG&E will provide a qualified biologist(s) to conduct environmental compliance training, including an endangered species/sensitive habitat education program for construction crews prior to the commencement of the project and during construction activities.

Additional "tailgate" training will be conducted for new construction personnel as needed during construction. Sessions will include discussions of regulatory requirements, including the federal and California Endangered Species Acts, the CWA, California Department of Fish and Game's (CDFG) Fish and Game Code, permit requirements, and consequences of noncompliance with these acts and requirements. Training will also include identification of special-status species that are likely to occur in the project area and discussion of the values of sensitive habitats.

MM 3: Educational Brochure: As part of construction training, PG&E will produce an educational brochure for crews working on the project. Color photos of threatened and endangered species, including vernal pool invertebrates, GGS, CTS, burrowing owl, Swainson's hawk, and others known or likely to occur in the area will be included, as well as a discussion of protective measures agreed to by PG&E and the resource agencies.

MM 4: Exclusion Zone Fencing: PG&E will mark the boundaries of environmentally sensitive exclusion zones and sensitive habitat features that are to be avoided (wetlands, vernal pools, etc.) before and during construction with highly visible flagging or fencing to prevent impacts from vehicles. All construction personnel will be required to conduct work activities within the defined area only.

MM 5: Vegetation Removal: PG&E will only remove vegetation within the approved work area. Overhanging trees may be trimmed as necessary per accepted arborist practices to safely construct the project.

#### **General Construction**

MM 6: Work Area: PG&E will confine all heavy equipment, vehicles, and construction work to approved roads and work areas. Stream channel work areas will be limited to what is necessary for construction. Where possible, construction vehicles will be kept out of watercourses with the potential to support special-status species. Where these avoidance measures are not feasible, PG&E will apply for and obtain the appropriate permits prior to construction from the USACE, USFWS, CDFG, and Central Valley Regional Water Quality Control Board (CVRWQCB), and will implement any additional avoidance or mitigation measures that are agreed upon during the permitting process.

MM 7: Construction Monitoring: PG&E will retain a qualified biologist(s) to be on-site during construction activities to perform pre-activity surveys just prior to construction in order to clear the work area of any special-status species, and to monitor compliance with mitigation measures. This includes monitoring in GGS and vernal pool habitat areas, and in wetland and riparian habitats, as described in greater detail below.

MM 8: Erosion and Dust Control: PG&E will implement erosion, sediment, material stockpile, and dust control BMPs on-site to minimize the potential for fill or runoff to enter wetlands or waterways. A biological monitor will be retained as necessary to monitor and inspect the installation and removal of erosion/sediment control devices if applicable.

MM 9: Workday Schedule: To the extent possible, PG&E will conduct all construction activity during daylight hours only, with the exception of HDD, which will continue 24 hours per day, 7 days per week to minimize the potential for frac-out, and hydrostatic testing, which may require holding test pressure in the pipelines past sundown. Where it is deemed necessary and feasible, night lighting and monitors will be used for work that occurs after sundown.

**MM 10:** Vehicle Inspection: PG&E will ensure that all construction personnel are instructed to visually check for wildlife beneath vehicles and equipment before moving or operating them.

**MM 11:** Speed Limit: PG&E will enforce a speed limit of 20 miles per hour on private roads and the posted speed limit on public roads.

MM 12: Trench Ramping: At the conclusion of each day's trenching or excavating activities, the end of the trench or bore pit will be ramped at an approximate 2 to 1 slope to allow any wildlife that enters the trench to escape. A biological monitor may approve the use of boards placed at an approximate 2 to 1 slope for site-specific, pre-approved locations where earthen escape ramps are not feasible.

MM 13: Sensitive Habitat Monitoring and Procedures if Listed Species are Found: In accordance with the FESA and CESA, PG&E will retain a qualified biological monitor to inspect any construction activity in habitat that is to be avoided or preserved to ensure that no unauthorized or unnecessary take of listed species or destruction of their habitat occurs. Upon recommendation of the biological monitor, the PG&E work supervisor will be responsible for avoiding and stopping all activities that may result in such take or destruction of habitat until appropriate corrective measures have been completed. PG&E will be responsible for immediately reporting any unauthorized impacts to the USFWS and the CDFG.

MM 14: Spill Prevention/Containment and Refueling Precautions: PG&E will maintain all construction equipment to prevent leaks of fuels, lubricants, or other fluids into waterways. Appropriate materials will be on-site to prevent and manage accidental spills. PG&E will take appropriate precaution when handling and/or storing chemicals (e.g., fuel and hydraulic fluid) near waterways and wetlands, and any and all applicable laws and regulations will be followed. Service and refueling procedures will take place at least 100 feet from waterways or in an upland area at least 100 feet from wetland boundaries to prevent spills from entering waterways or wetlands. These activities may be performed closer than 100 feet if a qualified biologist finds in advance that no reasonable alternative exists, and that PG&E and its contractors have taken the appropriate steps (including secondary containment) to prevent spills and provide prompt cleanup in the event of a spill. These measures will be outlined in a Hazardous Substance Control and Emergency Response Plan to be prepared by PG&E.

**MM 15:** Trash Cleanup: PG&E will properly contain and remove all trash and waste items generated by construction or crew activities.

**MM 16:** Prohibitions for Pets, Fire, Firearms: PG&E will prohibit employees, contractors, and subcontractors from having pets, campfires, or firearms at the project site. Smoking will be limited to designated smoking areas only.

#### **General Postconstruction**

MM 17: ROW Restoration: PG&E will restore work areas to pre-existing contours and conditions upon completion of work. Restoration, including revegetation and soil stabilization, will be performed as outlined in the Restoration and Monitoring Plan described below.

MM 18: ROW Restoration Plan: PG&E will prepare a Restoration and Monitoring Plan to address postconstruction revegetation, success criteria, and monitoring periods in natural areas. The intent of this plan will be to ensure that impacts are minimized and adequately mitigated to the satisfaction of the permitting agencies, property owners, and/or habitat managers. Restoration in agricultural fields and landscaped areas will be negotiated with the landowners and will result in restoration of temporarily disturbed areas to conditions similar to preconstruction conditions. The Restoration and Monitoring Plan to be developed by PG&E for review with resource agencies will include, at a minimum, the following measures:

- At the completion of construction activities, the ROW will be graded to restore flow lines and natural topography.
- Ripping or disking will be performed to relieve compaction at identified locations as needed.
- Stockpiled topsoil will be re-spread, providing organic matter and a seed bank for restoration.
- At the completion of soil work, all areas disturbed by construction activities will be subject to implementation of permanent erosion control measures.
- Permanent erosion control measures could include spreading a combination of native grass and forb seed, fertilizer, compost, and mulch for soil protection.
- Two seed mixes will be identified, one for upland areas and one for drainages and wetland areas.

MM 19: Seed Mix and Success Criteria: In sensitive communities such as wetlands or stream crossings, PG&E's Restoration and Monitoring Plan will include the use of native seed or plantings and will specify native species lists and propagule types, quantities of material, and appropriate success criteria and monitoring requirements to be determined in discussion with the appropriate resource agencies with responsibility for those areas (e.g., USACE, CDFG, and/or CVRWQCB).

MM 20: Erosion Control: PG&E will install and maintain appropriate temporary erosion and sediment control measures until revegetation is successful as defined by the success criteria to be outlined in the Restoration and Monitoring Plan.

# **Creek Crossings and Wetland Habitats**

MM 21: Water Crossings in Special-status Species Habitats: PG&E will schedule water-crossing construction in waterways with suitable habitat for special-status aquatic species, including salmonids and other fish species, during dry months when the waterways have low or no flow in order to minimize potential impacts. This applies predominantly to the Yolo Bypass, where traditional trenching methods will be used. Other waterways that have potential to support special-status fish species but that are likely to have flows during construction will be crossed using HDD methods.

MM 22: Wetland and Waterway Avoidance During Final Design: PG&E will consider the locations of sensitive wetland habitats and waterways (including vernal pools) during final routing, and the pipeline will be routed to avoid these features wherever possible. Routing considerations will include trenchless construction technologies such as HDD, and narrowing of the ROW to the minimum needed for construction, where appropriate and feasible, to avoid impacts to sensitive wetland habitats and waterways.

MM 23: Wetland Restoration and Monitoring Plan: Where wetland and/or vernal pool avoidance is not possible, PG&E will develop and implement a Wetland Restoration and Monitoring Plan that will describe construction restoration methods and compensatory mitigation. This plan will include discussion of a combination of on-site restoration and off-site compensation for any net permanent losses of vernal pools or wetlands based on mitigation ratios developed in coordination with the USACE and USFWS. The plan will be submitted to the resource agencies, including the CDFG, USACE, CVRWQCB, and USFWS/NMFS as appropriate based on permitting requirements, for their review as part of the permitting processes for these areas. In addition to planting details such as the species to be planted and planting densities, the Wetland Restoration and Monitoring Plan will include information on performance criteria, monitoring, annual reporting, and remedial actions to be undertaken should monitoring determine that the success criteria have not been achieved.

MM 24: HDD Fluid Release Contingency Plan: Prior to construction, PG&E will prepare an HDD Fluid Release Contingency Plan that will specify procedures to contain and clean up any drilling fluids released into waterways or wetlands in the event of an inadvertent release of drilling fluids during HDD procedures.

# **Vernal Pool Invertebrate Habitat**

MM 25: Vernal Pool Invertebrate Mitigation: Section 7 consultation is anticipated to be required for the project's effects on listed vernal pool invertebrate species. PG&E will minimize effects to these species by the general mitigation measures described above. If it is deemed necessary, additional compensation for unavoidable direct effects to vernal pool invertebrate habitat will be based on the guidelines outlined in the USFWS Programmatic Formal Endangered Species Act Consultation on Issuance of 404 Permits for Projects with Relatively Small Effects on Listed Vernal Pool Crustaceans Within the Jurisdiction of the Sacramento Field Office, California (1996c), and will include:

- Preservation component. For every acre of habitat directly or indirectly affected, at least two
  vernal pool credits will be dedicated within a USFWS-approved ecosystem preservation
  bank, or, based on USFWS evaluation of site-specific conservation values, 3 acres of vernal
  pool habitat may be preserved on the project site or on another non-bank site as approved by
  the USFWS.
- Creation component. For every acre of habitat directly affected, at least one vernal pool
  creation credit will be dedicated within a USFWS-approved habitat mitigation bank, or,
  based on USFWS evaluation of site-specific conservation values, 2 acres of vernal pool

habitat will be created and monitored on the project site or on another non-bank site as approved by the USFWS.

- Adequate fencing will be placed and maintained around any avoided (preserved) vernal pool habitat to prevent impacts from vehicles (as provided in MM 4 above).
- All on-site construction personnel will receive instruction regarding the presence of listed species and the importance of avoiding impacts to these species and their habitat (as provided in MM 2 above).

# Valley Elderberry Longhorn Beetle

MM 26: Elderberry Shrub Avoidance: Where feasible, PG&E will maintain a 100-foot buffer around existing elderberry shrubs in the project action area with stems over 1 inch in diameter at ground height in the project action area. Signs and fencing will be erected around these buffer zones to keep construction activities away from the area. As part of the worker training to be conducted prior to construction (MM 2), a qualified biologist will discuss avoidance of impacts to VELB and elderberry shrubs and the possible consequences of noncompliance. Where the 100-foot buffer zone is not feasible, but where a minimum of 20 feet of buffer can be retained between the drip line of existing elderberry shrubs and the project workspace, PG&E will consult with the USFWS to obtain approval to work closer than 100 feet from existing shrubs, and will provide a map of identified shrubs in the project area.

MM 27: Restoration and Maintenance near Elderberry Shrubs: Any disturbance or damage done within the buffer area (area within 100 feet of elderberry plants) during construction will be restored and erosion control and revegetation measures will be implemented where necessary.

No insecticides, herbicides, fertilizers, or other chemicals that might harm the VELB or elderberry shrubs will be used by PG&E in the buffer areas, or within 100 feet of any elderberry plant with one or more stems measuring 1 inch or greater in diameter at ground level.

If mowing of the ROW is required to reduce fire hazard, these activities will only take place between July and April. No mowing will occur within 5 feet of elderberry stems, and care will be taken to avoid damaging existing elderberry shrubs with mowing equipment.

MM 28: Transplant or Replace Elderberry from ROW: If elderberry shrubs cannot be avoided during construction of the pipeline, any stems measuring 1 inch or more in diameter at ground level will be transplanted or replaced in accordance with the USFWS Conservation Guidelines for the Valley Elderberry Longhorn Beetle (USFWS, 1999a). A suitable transplant site may be available in the Sacramento River Ranch Conservation Bank managed by Wildlands, Inc., which is located just north of the project alignment on the west side of the Sacramento River, and would be subject to USFWS approval. Ratios of replacement will be established as necessary during consultation with the USFWS.

If removal or transplanting of elderberry shrubs is required, native plants will also be planted based on the ratios outlined in the *Conservation Guidelines for the Valley Elderberry Longhorn Beetle* (1999a).

All transplanting or replanting of elderberry and other native plants in association with VELB habitat impacts will be monitored for 10 years as outlined in the *Conservation Guidelines for the Valley Elderberry Longhorn Beetle* (1999a), or for another length of time to be determined during consultation with the USFWS.

# **Giant Garter Snake**

The following avoidance and mitigation measures are based on the USACE's Programmatic Biological Opinion for GGS for projects subject to Section 404:

MM 29: GGS Habitat Buffer: PG&E will avoid construction activities within 200 feet of the banks of suitable GGS aquatic habitat where feasible.

MM 30: Construction Window in GGS Habitat: With the exception of ROW isolation dike construction and irrigation flow culvert installation, PG&E will limit construction activity within GGS habitat (predominantly in rice production areas of Line 407 East and Line 407 West project segments within the Natomas Basin; refer to Figures 3B and 3C) to the period between May 1 and October 1. This is the active period for GGS and direct mortality is lessened because snakes are expected to actively move and avoid danger. For work that occurs between October 2 and April 30, PG&E will contact the USFWS and CDFG to determine if additional measures are necessary to minimize and avoid take.

MM 31: GGS Monitoring: PG&E will retain a qualified biologist to survey for GGS immediately prior to construction activities that take place in or within 200 feet of GGS habitat. Survey of the project area will be repeated if a lapse in construction activity of two weeks or more has occurred. If a snake is encountered during construction, activities will cease until the snake leaves or is removed by a permitted biologist in accordance with the Biological Opinion to be issued by the USFWS for the project.

MM 32: Dewatering GGS Habitat: To protect GGS, for any dewatering of potential GGS habitat that occurs after April 15, PG&E will keep the dewatered habitat dry for at least 15 consecutive days prior to excavating or filling the dewatered habitat. This may be required at smaller canal crossings within the Line 407 East and Line 407 West area in rice production areas within the Natomas Basin (refer to Figures 3B and 3C). Where habitat cannot be dried, a qualified biologist will survey the area for GGS immediately prior to and during all construction activities until construction is complete in the area.

# **Special-status and Nesting Birds**

MM 33: Bird Nest Surveys and Monitoring: Because construction will take place during the breeding and nesting season of avian species in the project area (typically February 1 through August 31), PG&E will conduct nesting bird surveys prior to construction for avian species with

potential to occur on-site, or where accessible, in areas adjacent to construction. Where nesting migratory birds are found in or near the project area, the birds and their nests will be evaluated by a qualified biologist. If nest disturbance is anticipated, the biologist will ensure adequate mitigation measures are implemented (MM 34).

MM 34: Nesting Birds: In accordance with the MBTA, if an active nest is observed in the project area during construction, PG&E will stop work within the appropriate buffer for the species and contact the biological monitor immediately. Nest disturbance is dependant on a number of site-specific and activity-specific factors, including the sensitivity of the species, proximity to work activity, amount of noise or frequency of the work activity, and intervening topography, vegetation, structures, etc. Additional mitigation may be required to minimize disturbance of detected nesting activity, such as allowing nesting activity to conclude before continuing construction in an area, restricting certain types of construction practices/activities, creating screening devices to shield nest sites from construction activity, and establishing buffer areas around active nest sites. For inactive nests, measures could include removal and/or handling of nest materials, which will be conducted under the supervision of a qualified biologist.

# **Burrowing Owls**

MM 35: Burrowing Owl Surveys: PG&E will retain a qualified biologist to conduct burrowing owl surveys and to identify any occupied burrows in all project sites and buffer zones with suitable habitat within the Dunnigan Hills area of Line 406. These surveys will be conducted not more than 30 days prior to initial ground-disturbing activities.

MM 36: Burrow Avoidance: If occupied burrows are identified during surveys, PG&E will maintain a buffer of approximately 160 feet from occupied burrows during the nonbreeding season of September 1 through January 31, and approximately 250 feet during the breeding season of February 1 through August 31. Occupied burrows will not be disturbed within these buffers during the nesting season, from February 1 through August 31, unless a qualified biologist has verified that the birds have not begun egg laying and incubation or that the juveniles from those burrows are foraging independently and capable of independent survival at an earlier date. Avoidance also requires that a minimum of 6.5 acres of foraging habitat be preserved contiguous with occupied burrow sites for each pair of breeding burrowing owls (with or without dependent young) or single unpaired resident bird. Any required mitigation will occur within a USFWS-approved mitigation bank.

MM 37: Burrow Relocation: If avoidance of occupied burrows is not possible during construction, PG&E will retain a qualified biologist to supervise and/or conduct passive relocation of burrows. Passive relocation is defined as encouraging owls to move from occupied burrows to alternate natural or artificial burrows that are beyond approximately 160 feet from the impact zone and that are within or contiguous to a minimum of 6.5 acres of foraging habitat for each pair of relocated owls. Relocation of owls will only be implemented during the non-breeding season. If relocation is necessary, the biologist will conduct the following measures:

- Owls will be excluded from burrows in the immediate impact zone and within an approximately 160-foot buffer zone by installing one-way doors in burrow entrances.
- One-way doors will be left in place 48 hours to insure owls have left the burrow before excavation.
- One alternate natural or artificial burrow will be provided for each burrow that will be excavated in the project impact zone.
- The project area will be monitored daily for one week to confirm owl use of alternate burrows before excavating burrows in the immediate impact zone.
- Whenever possible, burrows will be excavated using hand tools and refilled to prevent reoccupation. Sections of flexible plastic pipe or burlap bags will be inserted into the tunnels during excavation to maintain an escape route for any animals inside the burrow.

MM 38: Burrowing Owl Monitoring Plan: If relocation of burrows is required, PG&E will prepare a Burrowing Owl Monitoring Plan, which will include mitigation success criteria and a timeline for submittal of annual reports to the CDFG. Annual reports will describe the number and locations of relocations, relocation procedures used, and the degree of success.

# **Compensatory Mitigation**

MM 39: Species-specific and Habitat-specific Compensation: PG&E will provide compensatory mitigation for impacts to vernal pools, wetlands, GGS, and other special-status species as agreed upon through consultation with the USFWS, USACE, and/or CDFG. Proposed measures and compensation ratios have been outlined in the above sections by species. Total acreages of impact to special-status species and sensitive habitats will be calculated upon determination of a final route by the CEQA Lead Agency (California State Lands Commission), and final compensatory mitigation ratios will be determined in consultation with the appropriate resource agencies during permitting of the project. Compensatory mitigation will likely consist of a combination of restoration of habitat on-site, and creation of the appropriate habitat at a suitable location in the project vicinity, or at a suitable agency-approved mitigation bank.

# 9. CONCLUSIONS AND DETERMINATION STATEMENTS

#### CONCLUSION

Potential direct effects resulting from pipeline construction include species harassment, displacement, or mortality; habitat destruction; or impacted water quality resulting from accidental hazardous material spills, sedimentation, or altered hydrology. Potential indirect effects include loss or degradation of future habitat functionality or impacted water quality resulting from adverse habitat modification causing future sedimentation and/or altered hydrology.

Potential adverse impacts to these species and their habitats can be minimized or avoided if project conservation measures are implemented. Implementation of appropriate construction BMPs, restricting work to non-sensitive or designated areas, providing environmental awareness to the crew, careful handling of chemicals near waterways, use of non-invasive pipeline installation methods (such as bore or HDD), and restoring the site appropriately are general measures that will minimize or avoid the negative effects that may be associated with construction of the project. Additional conservation measures that may avoid or minimize adverse affects to potentially occurring special-status species include avoiding sensitive temporal windows for wildlife, conducting appropriate preconstruction surveys for wildlife species in the project action area, checking for wildlife beneath vehicles and equipment in the project area, restricting construction activities to daylight hours where feasible, and having a qualified biologist on-site for construction monitoring. Implementation of these measures will greatly reduce the potential for impact to special-status species and their habitats.

#### **DETERMINATION STATEMENTS**

Per the FESA, biologists who surveyed the project area recommend the following determinations:

# **Conservancy Fairy Shrimp**

Pending results from the 2007-2008 wet-season vernal pool invertebrate survey, the proposed project may affect but is not likely to adversely affect the federally endangered Conservancy fairy shrimp.

# **Vernal Pool Fairy Shrimp**

Pending results from the 2007-2008 wet-season vernal pool invertebrate survey, the proposed project may affect but is not likely to adversely affect the federally threatened vernal pool fairy shrimp.

### Vernal Pool Tadpole Shrimp

Pending results from the 2007-2008 wet-season vernal pool invertebrate survey, the proposed project may affect but is not likely to adversely affect the federally threatened vernal pool tadpole shrimp.

## Valley Elderberry Longhorn Beetle

The proposed project may affect but is not likely to adversely affect the federally threatened valley elderberry longhorn beetle.

# **Green Sturgeon**

The proposed project may affect but is not likely to adversely affect the federally threatened green sturgeon.

# California Central Valley Steelhead

The proposed project may affect but is not likely to adversely affect the federally threatened California Central Valley steelhead.

# Critical Habitat for the California Central Valley Steelhead

The proposed project may affect but is not likely to adversely affect critical habitat for the California Central Valley steelhead.

# **Central Valley Spring-run Chinook**

The proposed project may affect but is not likely to adversely affect the federally threatened Central Valley spring-run chinook.

# Critical Habitat for the Central Valley Spring-run Chinook

The proposed project may affect but is not likely to adversely affect critical habitat for the Central Valley spring-run chinook.

#### Sacramento River Winter-run Chinook

The proposed project may affect but is not likely to adversely affect the federally endangered Sacramento River winter-run chinook.

#### Critical Habitat for the Sacramento River Winter-run Chinook

The proposed project may affect but is not likely to adversely affect critical habitat for the Sacramento River winter-run chinook.

### **Essential Fish Habitat for Chinook Salmon**

The proposed project may affect but is not likely to adversely affect EFH for chinook salmon.

# California Tiger Salamander

The proposed project is likely to adversely affect the federally threatened CTS.

#### **Giant Garter Snake**

The proposed project is likely to adversely affect the federally threatened GGS.

#### Western Yellow-billed Cuckoo

The proposed project may affect but is not likely to adversely affect the candidate for federal listing western yellow-billed cuckoo.

# **Bald Eagle**

The proposed project may affect but is not likely to adversely affect the federally de-listed bald eagle.

# 10. REFERENCES

- Barr, C. 1991. The Distribution, Habitat, and Status of the Valley Elderberry Longhorn Beetle (Desmocerus californicus dimorphus). Sacramento, CA.
- Beedy, E. C. and W. J. Hamilton. 1997. *Tricolored Blackbird Status Update and Management Guidelines*. (Jones & Stokes Associates, Inc. 97-099.) Sacramento, CA. Prepared for U.S. Fish and Wildlife Service, Portland, OR and California Department of Fish and Game, Sacramento, CA.
- Bat Conservation International (BCI) Website. 2002. Bat Species: U.S. Species: *Species Accounts*. Online: <a href="http://www.batcon.org/discover/species/usspecies.html">http://www.batcon.org/discover/species/usspecies.html</a>. Site visited July 13, 2005.

http://www.dfg.ca.gov/whdab/html/wildlife\_habitats.html#Agricultural. Site visited August 28, 2006.

- \_\_\_\_\_\_\_. 2006c. California Wildlife Habitat Relationship System-Species Accounts. Online:

  http://www.dfg.ca.gov/hcpb/species/search\_species.shtml. Site visited August 15, 2006.

  \_\_\_\_\_\_. 2006d. Special Animals. Online: http://www.dfg.ca.gov/whdab/pdfs/spanimals.pdf. Site visited August 1, 2006.

  \_\_\_\_\_. 2007. California Natural Diversity Data Base (CNDDB). Sacramento, California.

  California Endangered Species Act. Fish and Game Code, Sections 2050-2098. Native Plant Protection Act. Fish and Game Code, Sections 1900-1913.
- California Native Plant Society. Rare Plant Scientific Advisory Committee. February 1991, revised April 1998. *Policy on Mitigation Guidelines Regarding Impacts to Rare, Threatened, and Endangered Plants.* Sacramento, California.
- County of Sacramento. 2005. South Sacramento Habitat Conservation Plan. County of Sacramento, Planning and Community Development Department. Online: <a href="http://www.planning.saccounty.net/habitat-conservation/toc.html">http://www.planning.saccounty.net/habitat-conservation/toc.html</a>. Site visited May 22, 2008.
- Dunk, J. R. 1995. White-tailed kite (Elanus leucurus). In *The Birds of North America, No. 178* (A. Poole and F. Gill, eds.). The Academy of Natural Sciences, Philadelphia, and The American Ornithologists' Union, Washington, D.C.
- Dunne, P., D. Sibley, and C. Sutton. 1988. *Hawks in Flight*, Houghton Mifflin Company, Boston, MA.
- Eriksen, C.H., and D. Belk. 1999. Fairy Shrimps of California's Puddles, Pools, and Playas. Mad River Press, Eureka, CA.
- Garrison, B. A. 1998. Bank Swallow (*Riparia riparia*). In *The Riparian Bird Conservation Plan:* a strategy for reversing the decline of riparian-associated birds in California. California Partners in Flight. Online: <a href="http://www.prbo.org/calpif/htmldocs/riparian-v-2.html">http://www.prbo.org/calpif/htmldocs/riparian-v-2.html</a>. Site visited 2006 August 15.
- Gervais, J. A., Rosenberg, D.K., and Comrack, L.A. 2008. Burrowing Owl (Athene cunicularia). In: Shuford, W.D., and Gardali, T. eds. 2008. California Bird Species of Special Concern: A ranked assessment of species, subspecies, and distinct populations of birds of immediate conservation concern in California. Studies of Western Birds 1. Western Field Ornithologists, Camarillo, California, and California Department of Fish and Game, Sacramento.

- Hamilton, W. J. 2004. Tricolored Blackbird (*Agelaius tricolor*). In *The Riparian Bird Conservation Plan: A Strategy for Reversing the Decline of Riparian-Associated Birds in California*. California Partners in Flight. Point Reyes Bird Observatory. Point Reyes, CA. Online: <a href="http://www.prbo.org/calpif/htmldocs/riparian\_v-2.html">http://www.prbo.org/calpif/htmldocs/riparian\_v-2.html</a>. Site visited February 2, 2005.
- Hamilton, W. J., III. In press. Current policies and programs affecting Tricolored Blackbird (Agelaius tricolor) restoration.
- Holland, R.F., 1986. Preliminary Descriptions of the Terrestrial Natural Communities of California. State of California Department of Fish and Game, Nongame-Heritage Program, Sacramento, California.
- Holland, Robert, 1998. No net loss? Changes in Great Valley vernal pool distribution from 1989 to 1997. Prepared for the California Department of Fish and Game, Natural Heritage Division. Sacramento, California.
- Ingles, G. L. 1965. Mammals of the Pacific States-California, Oregon, and Washington. Stanford University Press. Stanford, CA. 506 pp.
- Jennings, M. R., and M. P. Hayes. 1994. *Amphibian and reptile species of special concern in California*. A Report to the California Department of Fish and Game, Rancho Cordova, California. 255 pp.
- Johnsgard, P.A. 1988. North American Owls-Biology and Natural History. Smithsonian Institution Press, Washington, D.C. 295 pp.
- Johnsgard, P.A. 1990. *Hawks, Eagles, and Falcons of North America-Biology and Natural History*. Smithsonian Institution Press, Washington, D.C. 403 pp.
- Klute, D.S., L.W. Ayers, M.T. Green, W.H. Howe, S.L. Jones, J.A. Shaffer, S.R. Sheffield, and T.S. Zimmerman. 2003. *Status Assessment and Conservation Plan for the Western Burrowing Owl in the United States*. U.S. Department of the Interior, Fish and Wildlife Service, Biological Technical Publication FWS/BTP-R6001-2003, Washington, D.C.
- Laymon, S. A., B. A. Garrison, and J. M. Humphrey. 1988. *Historic and current status of the Bank Swallow in California*, 1987. State of Calif., Resources Agency, Dept. of Fish and Game, Wildl. Mgmt. Div. Admin. Rept. 88-2.
- Laymon, S. A. 1998. Yellow-billed Cuckoo (Coccyzus americanus). In The Riparian Bird Conservation Plan: a strategy for reversing the decline of riparian-associated birds in California. California Partners in Flight. Online:

  <a href="http://www.prbo.org/calpif/htmldocs/riparian-v-2.html">http://www.prbo.org/calpif/htmldocs/riparian-v-2.html</a>. Site visited July 12, 2006.

- Mayer, Kenneth E.; Laudenslayer, William F., Jr., eds. 1988. *A guide to wildlife habitats of California*. Sacramento, CA: California Department of Fish and Game. Online: <a href="http://www.dfg.ca.gov/whdab/cwhr/pdfs/CSC.pdf">http://www.dfg.ca.gov/whdab/cwhr/pdfs/CSC.pdf</a>. Site visited August 5, 2006.
- McEwan, D. R. 2001. *Central Valley Steelhead*. Online:

  <a href="http://www.dfg.ca.gov/nafwb/pubs/2001/fb179/FB%20179V1\_McEwan\_pg\_1-44.pdf">http://www.dfg.ca.gov/nafwb/pubs/2001/fb179/FB%20179V1\_McEwan\_pg\_1-44.pdf</a>. Site visited August 10, 2006.
- Moyle, P. B. 2002. *Inland Fishes of California*. University of California Press, Berkeley, CA. 502pp.
- National Geographic Society. 2002. Field Guide to the Birds of North America. Fourth Edition. Washington D.C. 480pp.
- National Oceanic and Atmospheric Administration (NOAA) Fisheries. 2005. Final rule: Endangered and Threatened Species; Designation of Critical Habitat for Seven Evolutionarily Significant Units of Pacific Salmon and Steelhead in California. Federal Register 70: 54288. . 2005b. Good, T.P., R.S. Waples, and P. Adams (editors). Updated status of federally listed ESUs of West Coast salmon and steelhead. U.S. Dept. Commer., NOAA Tech. Memo. NMFS-NWFSC-66, 598 p. Online: http://www.nwr.noaa.gov/Publications/Biological-Status-Reviews/upload/SR2005allspecies.pdf. Site visited May 22, 2007. . Office of Protected Resources Website. 2006a. Critical Habitat. Online: http://www.nmfs.noaa.gov/pr/species/habitat.htm. Site visited August 7, 2006. . Sacramento Area Office. 2006b. Personal communication. Benjamin Hart, TRC Essex, and John Baker, NOAA Fisheries Service. Conversation regarding special-status fish species potential in project area, critical habitat and essential fish habitat. August 17, 2006. . Southwest Region Website. 2006c. Central Valley-Chinook Salmon Essential Fish Habitat-Fall Run Distribution Map. Online: http://swr.nmfs.noaa.gov/fall.htm. Site visited August 13, 2006. . 2006d. Essential Fish Habitat. Online: http://swr.nmfs.noaa.gov/efh.htm. Site visited June 31, 2006.

. 2006e. Final Rule: Endangered and Threatened Wildlife and Plants: Threatened Status for Southern Distinct Population Segment of North American Green Sturgeon. Federal

http://www.nmfs.noaa.gov/pr/species/esa.htm#fish. Site visited July 12, 2006.

. 2007a. List of Species Under NMFS' Jurisdiction. Online:

Register 71: 17757.

- . 2007b. National Marine Fisheries Service, Southwest Region, Sacramento Area Office. Federal Recovery Outline for the Evolutionary Significant Units of Sacramento River Winter-run Chinook Salmon and Central Valley Spring-run Chinook Salmon and the Distinct Population Segment of California Central Valley Steelhead. May 31, 2007.
- Pacific States Marine Fisheries Commission Website. *Appendix A of Amendment 14 to Pacific Coast Salmon Plan*. Online: <a href="http://www.pcouncil.org/salmon/salfmp/a14.html">http://www.pcouncil.org/salmon/salfmp/a14.html</a>. Site visited July 26, 2006.
- Remsen, J.V. 1978. *Bird Species of Concern in California*. California Department of Fish and Game, Sacramento, California. Online: <a href="http://www.dfg.ca.gov/hcpb/info/bird-ssc.shtml">http://www.dfg.ca.gov/hcpb/info/bird-ssc.shtml</a>. Site visited July 12, 2005.
- Rodgers, J. H. 1980. Soil Survey of Placer County, California-Western Part. USDA, Soil Conservation Service, in cooperation with the University of California Agricultural Experiment Station.
- Schwartzenneger, Arnold. 2008. Declaration of State of Emergency: Sacramento River Fall Run Chinook Salmon. Online: <a href="http://gov.ca.gov/proclamation/9294">http://gov.ca.gov/proclamation/9294</a>. Site visited May 22, 2008.
- Shaffer, H. B. and R. Fisher. 1991. Final report to the California Department of Fish and Game: California tiger salamander surveys, 1990. Contract (FG9422). California Department of Fish and Game, Inland Fisheries Division. Rancho Cordova, California.
- Skinner, M. and B. Pavlik. 2001. *Inventory of Rare and Endangered Vascular Plants of California*, 6<sup>th</sup> edition. California Native Plant Society. Sacramento, CA.
- Stebbins, R. C. 2003. A Field Guide to Western Reptiles and Amphibians—Peterson Field Guide Series. Houghton Mifflin Company. New York, NY. 533pp.
- U.C. Berkeley, Essig Museum of Entomology Website. *California's Endangered Insects*. Online: <a href="http://essig.berkeley.edu/endins/desmocer.htm">http://essig.berkeley.edu/endins/desmocer.htm</a>. Site visited August 28, 2006.
- U.S. Department of Agriculture (USDA). 2005. Churchwell, R., G.R. Geupel, W.J. Hamilton III, and D. Schlafmann. *Current Monitoring and Management of Tricolored Blackbirds*. USDA Forest Service Gen. Tech. Rep. PSW-GTR-191. 2005.
- U.S. Fish and Wildlife Service. 1984. *Valley Elderberry Longhorn Beetle Recovery Plan*. Portland, Oregon.
- \_\_\_\_\_. 1993. Final Rule: Determination of the Threatened status of the giant garter snake (*Thamnophis gigas*). Federal Register 58: 54053.
- \_\_\_\_\_. 1995. Sacramento-San Joaquin Delta Native Fishes Recovery Plan. U.S. Fish and Wildlife Service, Portland, Oregon.

1996a. Final Rule: Determination of the Threatened status for the California red-legged frog (Rana aurora draytonii). Federal Register 61: 25813.
1996b. Programmatic Formal Endangered Species Act Consultation on Issuance of 404 Permits for Projects with Relatively Small Effects on Listed Vernal Pool Crustaceans Within the Jurisdiction of the Sacramento Field Office, California. Sacramento, California.
1997. Guidance on site assessments and field surveys for California red-legged frog. Sacramento, California.
1999a. Valley elderberry longhorn beetle consultation with the U.S. Army Corps of Engineers. Sacramento, California. Appendix: Conservation Guidelines for the Valley Elderberry Longhorn Beetle, Updated July 9, 1999.
1999b. Draft Recovery Plan for the Giant Garter Snake ( <i>Thamnopsis gigas</i> ). U.S. Fish and Wildlife Service, Portland, Oregon. ix+ 192 pp.
2001. Endangered and Threatened Wildlife and Plants: 12-month Finding for a Petition to List the Yellow –billed Cuckoo ( <i>Coccyzus americanus</i> ) in the Western Continental United States. <i>Federal Register</i> 66:38611-38626.
2002. Recovery plan for the California red-legged frog (Rana aurora draytonii).  Portland, Oregon.
2003. Endangered and Threatened Wildlife and Plants; Withdrawal of the Proposed Rule to List the Mountain Plover as Threatened. Proposed Rule; Withdrawal. Federal Register 68:53083-53101.
2004a. Final rule: Determination of the Threatened status for the California tiger salamander ( <i>Ambystoma californiense</i> ); and special rule exemption for existing routine ranching activities. <i>Federal Register</i> 69: 47211.
2004b. Final rule: Designation of critical habitat for the California red-legged frog (Rana aurora draytonii). Federal Register 71: 19244.
2005a. Final rule: Designation of critical habitat for the California tiger salamander (Ambystoma californiense), central population. Federal Register 70: 49380.
2005b. Recovery Plan for Vernal Pool Ecosystems of California and Southern Oregon. Portland, Oregon. xxvi +606 pages.
2006a. Sacramento Fish & Wildlife Office. Species Account: California Fairy Shrimp (Linderiella occidentalis). Online: <a href="http://www.fws.gov/sacramento/es/animal_spp_acct/linderiella.htm">http://www.fws.gov/sacramento/es/animal_spp_acct/linderiella.htm</a> . Site visited September 7, 2006.

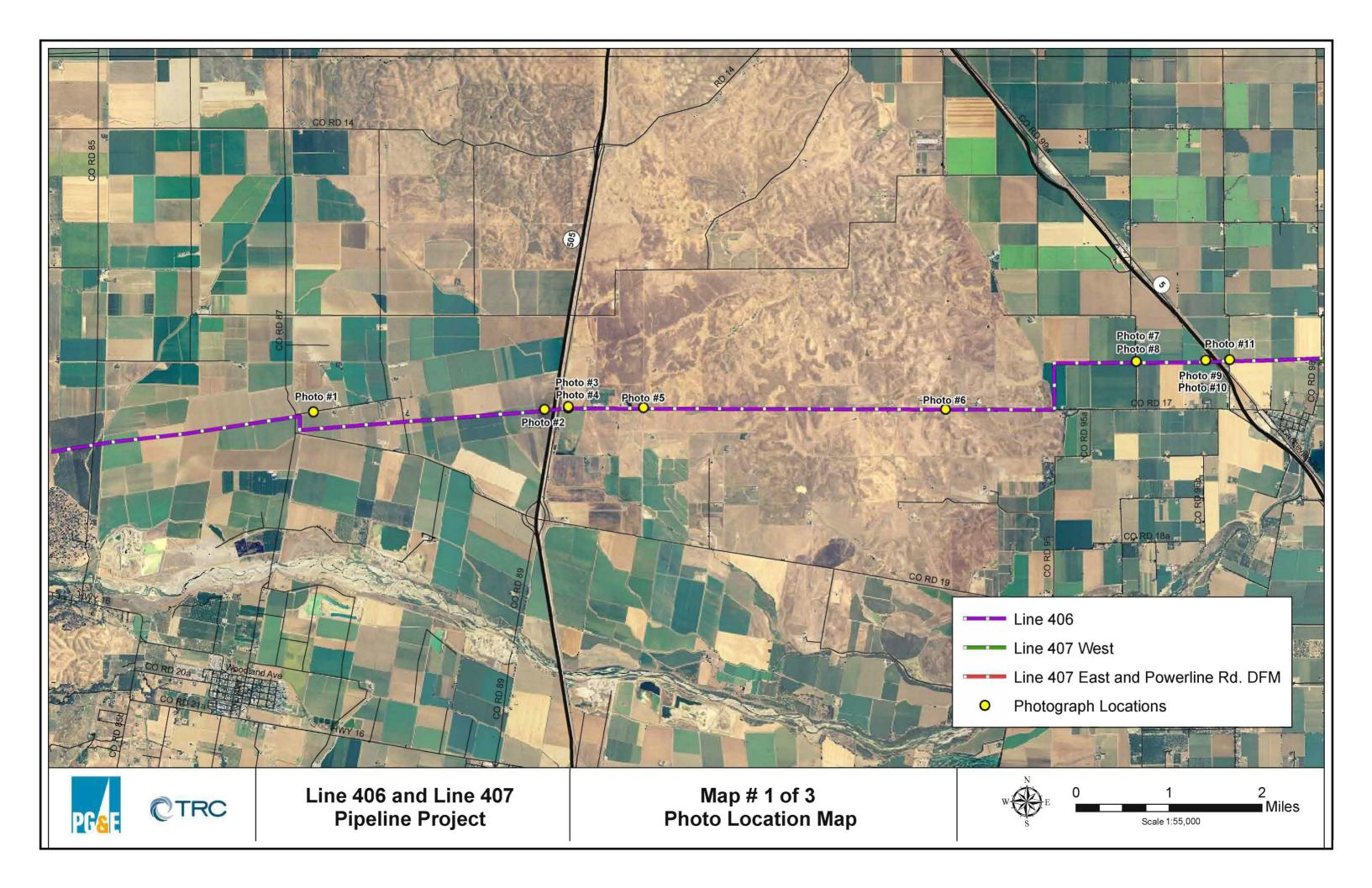
. 2006b. Sacramento Fish & Wildlife Office. Species Account: Vernal Pool Fairy Shrimp
(Branchinecta lynchi). Online:
http://www.fws.gov/sacramento/es/animal spp acct/vp fairy.htm. Site visited September
7, 2006.
. 2006c. Sacramento Fish & Wildlife Office. Species Account: Vernal Pool Tadpole
Shrimp (Lepidurus packardi). Online:
http://www.fws.gov/sacramento/es/animal spp acct/vp tadpole.htm. Site visited
September 7, 2006.
2007a. Comment letter from USFWS in response to the Notice of Preparation of a Draft
Environmental Impact Report and Notice of Public Scoping Meeting for the proposed
PG&E Line 406 and 407 project (1-1-07-TA-1220). October 29, 2007.
2007b. Personal Communication; Benjamin Hart (TRC) with Jana Milliken (USFWS)
RE: 2006 Wet-season vernal pool invertebrate survey validity and need for repeat Wet-
season survey. October 24, 2007.
 2007c. Sacramento Fish & Wildlife Office. Species Account: Conservancy Fairy
Shrimp (Branchinecta conservation). Online:
http://www.fws.gov/sacramento/es/animal_spp_acct/conserv_shrimp.pdf. Site visited
October 30, 2007.
. 2007d. Sacramento Fish & Wildlife Office. Species Account: Valley Elderberry
Longhorn Beetle (Desmocerus californicus dimorphus) Online:
http://www.fws.gov/sacramento/es/animal_spp_acct/velb.pdf. Site visited October 30,
2007.
. 2007e. Sacramento Fish & Wildlife Office. Species Account: Giant Garter Snake
(Thamnophis gigas) Online:
http://www.fws.gov/sacramento/es/animal spp acct/giant garter snake.pdf. Site visited
October 30, 2007.
. 2007f. Sacramento Fish & Wildlife Office. Species Account: Yellow-billed Cuckoo
(Coccyzus americanus). Online:
http://www.fws.gov/sacramento/es/animal_spp_acct/yellow-billed_cuckoo.pdf. Site
visited October 30, 2007.
. 2008a. Federal Endangered and Threatened Species that Occur in or may be Affected by
 Projects in the Esparto, Bird Valley, Madison ,Zamora, Woodland, Eldorado Bend, Grays
Bend, Knights Landing, Taylor Monument, Verona, Rio Linda, Pleasant Grove, Citrus
Heights, and Roseville 7 ½ Minute Quadrangles. Online:
http://www.fws.gov/sacramento/es/spp_lists/auto_list_form.cfm. Site most recently
visited March 24, 2008.

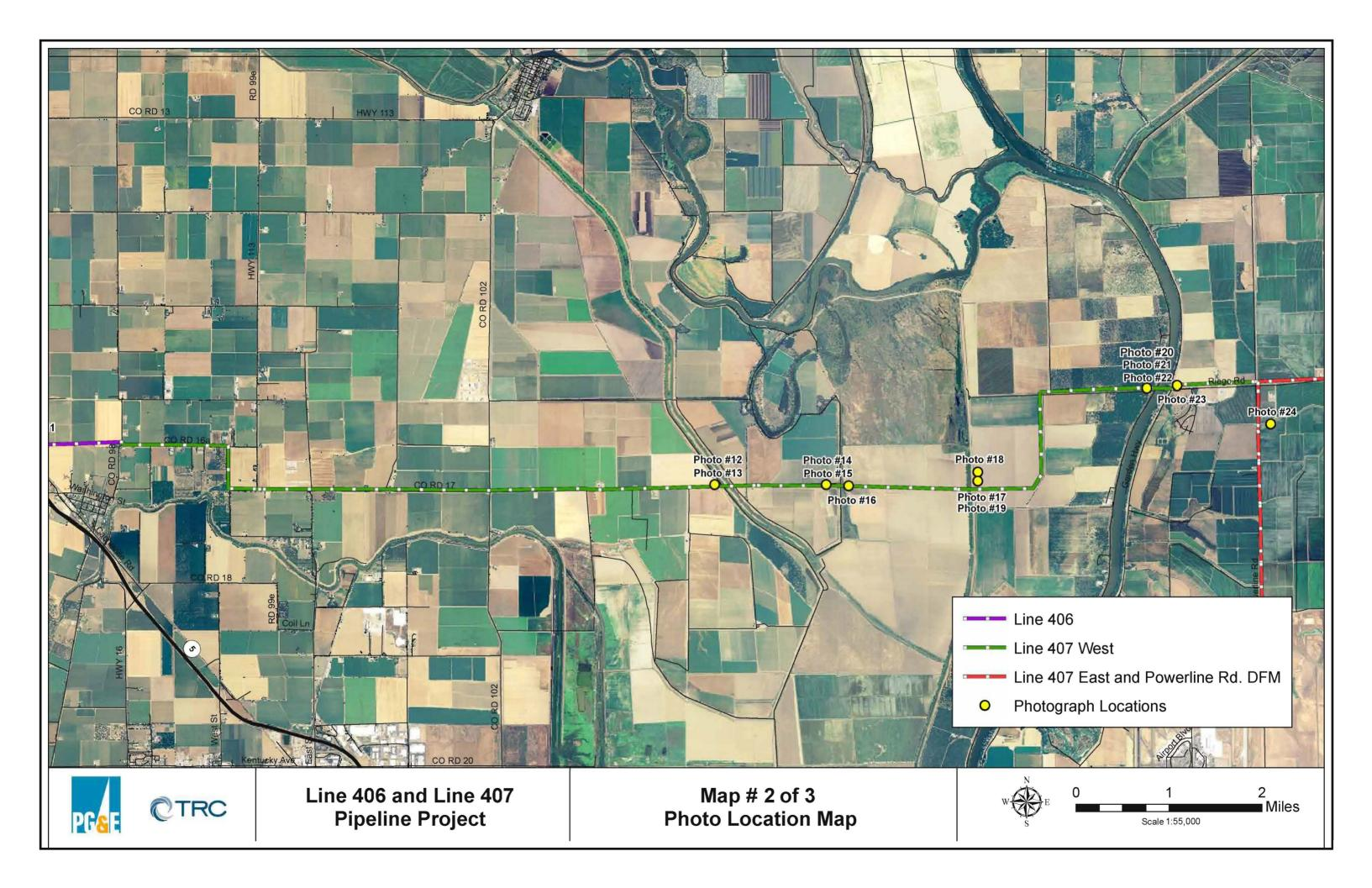
- 2008b. Sacramento Fish & Wildlife Office. Species Account: California Tiger Salamander (Ambystoma californiense). Online:
   <a href="http://www.fws.gov/sacramento/es/animal\_spp\_acct/california\_tiger\_salamander.pdf">http://www.fws.gov/sacramento/es/animal\_spp\_acct/california\_tiger\_salamander.pdf</a>. Site visited May 22, 2008.

   2008c. Arcata Fish and Wildlife Office. Species Account: Bald Eagle (Haliaeetus leucocephalus) Online: <a href="http://www.fws.gov/arcata/es/birds/baldEagle/b\_eagle.html">http://www.fws.gov/arcata/es/birds/baldEagle/b\_eagle.html</a>. Site visited May 22, 2008.
- WeatherReports website. 2006. Weather Averages for Roseville, CA. Online: <a href="http://www.weatherreports.com/United">http://www.weatherreports.com/United</a> States/CA/Roseville/averages.html. Site visited September 6, 2006.
- Weather Underground, Inc. 2006. Weather data from the Sacramento and the Mather Air Force Base weather stations. Online:

  <a href="http://www.wunderground.com/NORMS/DisplayNORMS.asp?AirportCode=KSAC&StateCode=CA&SafeCityName=Sacramento&Units=none&IATA=SAC&normals=on">http://www.wunderground.com/NORMS/DisplayNORMS.asp?AirportCode=KSAC&StateCode=CA&SafeCityName=Sacramento&Units=none&IATA=SAC&normals=on</a>. Site visited August 28, 2006.
- White, M., R. H. Barrett, A. S. Boss, T. F. Newman, T. J. Rahn, and D. F. Williams. 1980. *Mammals*. Pages 321-424 In J. Verner and A. S. Boss, tech. coords. California wildlife and their habitats: western Sierra Nevada. U.S. Dep. Agric. For. Serv., (Berkeley, Calif.), Gen. Tech. Rep. PSW-37.
- Woodbridge, B. 1998. Swainson's Hawk (*Buteo swainsoni*). *In* The Riparian Bird Conservation Plan: a strategy for reversing the decline of riparian-associated birds in California. California Partners in Flight. Online: <a href="http://www.prbo.org/calpif/htmldocs/riparian\_v-2.html">http://www.prbo.org/calpif/htmldocs/riparian\_v-2.html</a>. Site visited February 2, 2005.







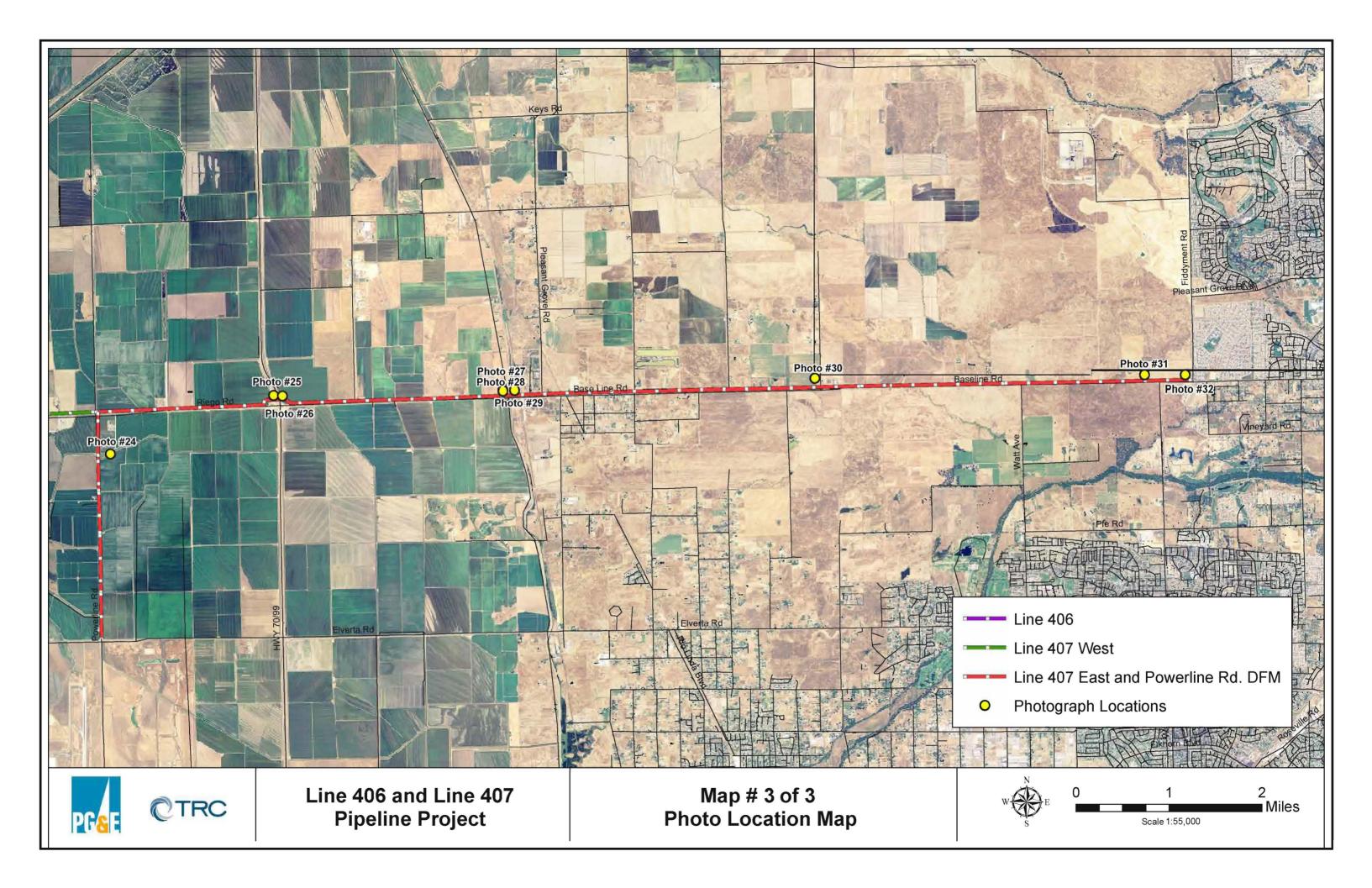




Photo 1: View west toward Lines 400 and 401 and future Capay Station along Line 406 alignment at junction of County Road (CR) 17 and CR 85



Photo 2: View east across Hwy. 505 toward CR 17 and Goodnow Slough



Photo 3: View west across Hwy. 505 along alignment from CR 90A



Photo 4: View east along CR 17 from CR 90A; Goodnow Slough in foreground; HDD workspace in field behind fence



Photo 5: View east along CR 17 into the Dunnigan Hills; proposed alignment on right side of road



Photo 6: View west along CR 17 in Dunnigan Hills; proposed alignment on left side of road



Photo 7: View west along alignment toward Dunnigan Hills from CR 96



Photo 8: Oak trees along Acacia Canal; view east along alignment toward Hwy. 5 from CR 96



Photo 9: View west toward Dunnigan Hills along Line 406 alignment; HDD location in field, west side of Hwy. 5




Photo 10: View east across Hwy. 5 toward Yolo Junction Station



Photo 11: View east from CR 97 toward future Yolo Junction Station (near white stand pipe and hay stacks), Line 172A, and future Line 407 West



Photo 12: View west from Knights Landing Ridge Cut western levee along Line 407 West alignment and CR 17; HDD location in field to left of road



Photo 13: View east across Knights Landing Ridge Cut



Photo 14: View west toward Knights Landing Ridge Cut from western levee of Yolo Bypass; HDD location in field



Photo 15: Western Yolo Bypass canal, view east from top of western Yolo Bypass levee



Photo 16: View east toward Tule Canal; dry season row crop farming in the Yolo Bypass



Photo 17: Tule Canal in summer; view west from top of eastern Yolo Bypass levee



Photo 18: Yolo Bypass flooded in winter, view west from top of eastern Yolo Bypass levee; Tule Canal in foreground between levee and riparian area



Photo 19: Fallow agricultural fields; view east toward Sacramento River from top of east Yolo Bypass levee



Photo 20: View west along Line 407 West alignment in walnut orchard near west side of Sacramento River crossing HDD site



Photo 21: Sacramento River HDD location from top of western Sacramento River levee; view west



Photo 22: View east along Line 407 West alignment from top of west Sacramento River levee near corner of CR 16 and CR 117



Photo 23: View east along Line 407 West alignment from east levee of Sacramento River toward Riego Rd. Station, future Line 407 East, and future Powerline Rd. DFM; HDD location in field right of Riego Rd.



Photo 24: North Drainage Canal adjacent to Powerline Rd. and flooded rice fields in background; view east



Photo 25: View west from Hwy. 70/99 HDD location toward Sacramento River; rice fields and GGS habitat



Photo 26: View east from Hwy. 70/99 HDD location along north side of Riego Rd.



Photo 27: View west along Line 407 East alignment and Riego Road toward Highway 70/99 from East Levee Rd.; HDD location in foreground



Photo 28: Freshwater emergent wetland in Natomas East Main Drainage Canal (Steelhead Creek) in summer; view north



Photo 29: View west near HDD location on east side of East Levee Rd., Steelhead Creek, railroad, and vernal pool crossing



Photo 30: Line 407 East alignment; view east toward Curry Creek and Roseville along north side of Baseline Rd.



Photo 31: Grasslands and vernal pool complex at Curry Creek; view north from Baseline Rd.



Photo 32: View west from junction of Baseline Rd. and Fiddyment Rd. at existing Line 123 tie-in point

# **Attachment B: PG&E Best Management Practices Manual**

This document is available from PG&E upon request

# **Attachment C: USFWS and CNDDB Records**

# Federal Endangered and Threatened Species that Occur in or may be Affected by Projects in the Counties and/or U.S.G.S. 7 1/2 Minute Quads you requested

Document Number: 080324025508 Database Last Updated: January 31, 2008

# **Quad Lists**

# **Listed Species**

#### **Invertebrates**

Branchinecta lynchi

vernal pool fairy shrimp (T)

Desmocerus californicus dimorphus

valley elderberry longhorn beetle (T)

Lepidurus packardi

vernal pool tadpole shrimp (E)

Syncaris pacifica

California freshwater shrimp (E)

#### Fish

Acipenser medirostris

green sturgeon (T) (NMFS)

Hypomesus transpacificus

delta smelt (T)

Oncorhynchus mykiss

Central Valley steelhead (T) (NMFS)

Critical habitat, Central Valley steelhead (X) (NMFS)

#### Oncorhynchus tshawytscha

Central Valley spring-run chinook salmon (T) (NMFS)

Critical Habitat, Central Valley spring-run chinook (X) (NMFS)

Critical habitat, winter-run chinook salmon (X) (NMFS)

winter-run chinook salmon, Sacramento River (E) (NMFS)

## **Amphibians**

Ambystoma californiense

California tiger salamander, central population (T)

Critical habitat, CA tiger salamander, central population (X)

Rana aurora draytonii

California red-legged frog (T)

#### Reptiles

Thamnophis gigas

giant garter snake (T)

#### Birds

Charadrius alexandrinus nivosus

western snowy plover (T)

Strix occidentalis caurina

northern spotted owl (T)

# **Plants**

Cordylanthus palmatus

palmate-bracted bird's-beak (E)

Candidate Species

Birds

1 of 4 3/24/2008 1:55 PM

Coccyzus americanus occidentalis Western yellow-billed cuckoo (C)

# Quads Containing Listed, Proposed or Candidate Species:

CITRUS HEIGHTS (512A)

RIO LINDA (512B)

TAYLOR MONUMENT (513A)

GRAYS BEND (513B)

WOODLAND (514A)

MADISON (514B)

ESPARTO (515A)

PLEASANT GROVE (528C)

ROSEVILLE (528D)

KNIGHTS LANDING (529C)

VERONA (529D)

ZAMORA (530C)

ELDORADO BEND (530D)

BIRD VALLEY (531D)

# **County Lists**

No county species lists requested.

# Key:

- (E) Endangered Listed as being in danger of extinction.
- (T) Threatened Listed as likely to become endangered within the foreseeable future.
- (P) Proposed Officially proposed in the Federal Register for listing as endangered or threatened.

(NMFS) Species under the Jurisdiction of the <u>National Oceanic & Atmospheric Administration Fisheries Service</u>. Consult with them directly about these species.

Critical Habitat - Area essential to the conservation of a species.

- (PX) Proposed Critical Habitat The species is already listed. Critical habitat is being proposed for it.
- (C) Candidate Candidate to become a proposed species.
- (V) Vacated by a court order. Not currently in effect. Being reviewed by the Service.
- (X) Critical Habitat designated for this species

# Important Information About Your Species List

# How We Make Species Lists

We store information about endangered and threatened species lists by U.S. Geological Survey 7½ minute quads. The United States is divided into these quads, which are about the size of San Francisco.

The animals on your species list are ones that occur within, **or may be affected by** projects within, the quads covered by the list.

- Fish and other aquatic species appear on your list if they are in the same watershed as your quad or if water use in your quad might affect them.
- Amphibians will be on the list for a quad or county if pesticides applied in that area may be carried to their habitat by air currents.
- Birds are shown regardless of whether they are resident or migratory. Relevant birds on the county list should be considered regardless of whether they appear on a quad list.

## **Plants**

Any plants on your list are ones that have actually been observed in the area covered by the list. Plants may exist in an area without ever having been detected there. You can find out what's in the surrounding quads through the California Native Plant Society's online <u>Inventory of Rare and</u>

2 of 4 3/24/2008 1:55 PM

	Scientific Name/Common Name	Element Code	Federal Status	State Status	GRank	SRank	CDFG or CNPS
1	Ambystoma californiense California tiger salamander	AAAAA01180	Threatened		G2G3	S2S3	sc
2	Branchinecta lynchi vernal pool fairy shrimp	ICBRA03030	Threatened		G3	S2S3	
3	Buteo swainsoni Swainson's hawk	ABNKC19070		Threatened	G5	S2	
4	Charadrius alexandrinus nivosus western snowy plover	ABNNB03031	Threatened		G4T3	S2	SC
5	Cordylanthus palmatus palmate-bracted bird's-beak	PDSCR0J0J0	Endangered	Endangered	G1	S1.1	1B.1
6	Desmocerus californicus dimorphus valley elderberry longhorn beetle	IICOL48011	Threatened		G3T2	S2	
7	Gratiola heterosepala Boggs Lake hedge-hyssop	PDSCR0R060		Endangered	G3	S3.1	1B.2
8	Lepidurus packardi vernal pool tadpole shrimp	ICBRA10010	Endangered		G3	S2S3	
9	Riparia riparia bank swallow	ABPAU08010		Threatened	G5	S2S3	
10	Thamnophis gigas giant garter snake	ARADB36150	Threatened	Threatened	G2G3	S2S3	

# Attachment D: USFWS Comment Letter



# United States Department of the Interior

# FISH AND WILDLIFE SERVICE

Sacramento Fish and Wildlife Office 2800 Cottage Way, Room W-2605 Sacramento, California 95825-1846



In reply refer to: 1-1-07-TA-1220

OCT 2 9 2007

Christoffer Ellis Pacific Gas and Electric Company Technical and Land Services 2730 Gateway Oaks Drive Sacramento, CA95833

Subject:

Pacific Gas and Electric Line 406 and 407 Project in Yolo, Sutter,

Sacramento, and Placer Counties, California

Dear Mr. Ellis:

This responds to the Notice of Preparation of a Draft Environmental Impact Report and Notice of Public Scoping Meeting (NOP) for the proposed Pacific Gas and Electric (PG&E) Line 406 and 407 project (proposed project). The U.S. Fish and Wildlife Service (Service) received this NOP on June 21, 2007. Due to staffing constraints, the Service was not able to respond within the mandated comment period. The Service provides the following comments to aid PG&E and the California State Lands Commission, the California Environmental Quality Act (CEQA) lead agency, to prepare a Draft Environmental Impact Report (DEIR) that comprehensively addresses potential impacts to federally-listed species. The primary concern and mandate of the U.S. Fish and Wildlife Service (Service) is the protection of federally-listed species pursuant to the Endangered Species Act of 1973, as amended (16 U.S.C. 1531 et seq.) (Act).

PG&E proposes to construct a new 30-inch diameter, 40-mile long natural gas pipeline to transmit and distribute natural gas to growing communities in Placer, Sutter, and Sacramento counties. Line 406 would begin on the existing Line 400 and 401 in Yolo County at the base of the Coast Range and extend to the existing Line 172A near the town of Yolo. Line 407 would extend from Line 172A east to the existing Line 123 near the city of Roseville in Placer County. A proposed distribution feeder main would extend south from Line 407 along Riego Road in Sutter County along Power Line Road and terminate at Elverta Road in Sacramento County.



P.02

Of primary concern to the Service are the potential for the proposed project to affect the following species:

- endangered vernal pool tadpole shrimp (Lepidurus packardi),
- endangered Conservancy fairy shrimp (Branchinecta conservatio),
- · endangered Sacramento orcutt grass (Orcuttia viscida),
- endangered palmate-bracted bird's-beak (Cordylanthus palmatus),
- · threatened slender orcutt grass (Orcuttia tenuis),
- threatened vernal pool fairy shrimp (Branchinecta lynchi),
- · threatened giant garter snake (Thamnophis gigas),
- threatened California red-legged frog (Rana aurora draytonii),
- threatened California tiger salamander (Ambystoma californiense),
- threatened Colusa grass (Neostapfia colusana),
- threatened valley elderberry longhorn beetle (Desmocerus californicus dimorphus),
- · threatened delta green ground beetle (Elaphrus viridis),

#### **Direct Effects**

The Service believes that the proposed project may directly affect the aforementioned species. Temporary and permanent ground disturbance from the clearing of pipeline right-of-way (ROW), trenching to install the pipeline, and construction of permanent and temporary access roads are all activities of concern. Excavation activities may result in increased erosion, leading to siltation of wetlands and other receiving water features, including drainage and irrigation canals (habitat for giant garter snake), and vernal pool features (habitat for vernal pool fairy shrimp, vernal pool tadpole shrimp, and vernal pool plants).

Giant garter snakes may be killed or injured by trenching activities to install pipeline. Giant garter snakes typically utilize aquatic habitats during their "active period" (May 1 – October 1) and are better able to escape danger associated with ground disturbance from heavy equipment. In the inactive period (October 2 – April 30), giant garter snakes typically retreat into terrestrial uplands to overwinter in mammal burrows and crevices, and are less mobile. The Service is concerned that activities associated with installing pipeline may result in adverse effects to giant garter snakes through direct mortality, harm, or harassment. The Service recommends that the DEIR address how these effects will be avoided, minimized, and, if necessary, off-set through compensatory mitigation by PG&E.

Vernal pool species are threatened primarily by loss and fragmentation of existing habitat.

Vernal pool complexes, which are mosaics of wetted pools which are hydrologically connected and include the associated upland habitat and local watersheds essential for the function of the pools, must be preserved on a landscape level to ensure the persistence of the species that inhabit them. Although dispersal of vernal pool crustaceans between complexes is and probably always

has been relatively low, fragmentation of existing intact complexes could contribute to the loss of genetic diversity of vernal pool species, and reduce the likelihood of recolonization from other populations. Fragmentation by conversion or degradation of habitat may essentially serve as a barrier to dispersal. It is essential that large, contiguous areas of uninterrupted vernal pool habitat, including both wetted and upland components, be preserved across the range of each of the listed species to "buffer" against unforeseen stochastic events.

Construction of access roads or pipeline ROWs may serve to fragment existing vernal pool complexes by introducing impermeable or hardpacked surface which may disrupt the hydrology and mechanisms by which vernal pool species disperse. Vernal swales, which are sometimes present in vernal pool complexes and serve to "connect" pools, could be truncated by access roads or ROWs.

Ground disturbance associated with pipeline installation may result in colonization by non-native plants, animals, and insects. Non-native species may outcompete with crustaceans and plants in vernal pools, prey directly on native vernal pool species, and outcompete or prey on species which pollinate vernal pool plants. In addition, depending on the local soil and geological conditions, the hardpan may be as little as a few inches below the surface, in which case subsurface excavation could "break" the hardpan. Maintaining the hardpan is necessary to ensure surface and subsurface water contributions to the vernal pool features remain intact; otherwise, the inundation period of features, which is critical for the vernal pool crustaceans to complete their life cycle, may be irreparably disrupted. The Service encourages PG&E to strive to route the pipeline to areas outside of and as far away as possible from existing vernal pool complexes to prevent this from occurring.

Elderberry (Sambucus sp.) shrubs are the sole host plant and food source for the valley elderberry longhorn beetle (beetle). If proposed activities include removing or transplanting elderberry shrubs, or any ground disturbing activities within 100 feet of elderberry shrubs, PG&E should use the Service's July 9, 1999, Conservation Guidelines for the Valley Elderberry Longhorn Beetle, which can be found at the website

http://www.fws.gov/sacramento/es/documents/velb\_conservation.PDF.

#### **Indirect and Cumulative Effects**

CEQA guidelines require a discussion of the ways in which a project could potentially foster economic or population growth or the construction of additional housing in the surrounding environment. The DEIR should address the potential for the proposed project to contribute to economic or population growth or the construction of additional housing in the surrounding environment. The Service recommends that the DEIR provide the above discussion by

examining the relationship between energy supply and land use planning for this project, and demonstrate how growth inducing impacts to federally-listed species will be avoided or reduced to a level below significance.

The Service recommends the DEIR include an analysis of how the proposed project may affect implementation of existing and pending habitat conservation plans.

# Potential Impacts on the Natomas Basin Habitat Conservation Plan

The DEIR should assess impacts of the proposed project on the Natomas Basin Habitat Conservation Plan's (NBHCP) operating conservation program. In particular, the DEIR should include a comprehensive and meaningful analysis of the proposed projects' effects on giant garter snake, the state-listed as threatened Swainson's hawk (*Buteo swainsoni*), and other Covered Species.

While the Service acknowledges that the proposed project is not urban development, the proposed project may result in significant effects to listed species in the Natomas Basin as a result of permanent and temporary habitat modification and disturbance, and is likely to adversely affect the implementation of the NBHCP (City of Sacramento *et al.* 2003). The proposed installation of natural gas pipeline could result in a loss habitat beyond that anticipated, analyzed and covered for take under Incidental Take Permits (ITPs) issued to the City of Sacramento (City), Sutter County, and the Natomas Basin Conservancy (Conservancy) for the NBHCP and could constitute a significant departure from the NBHCP's Operating Conservation Program. The NBHCP's ITPs cover the take of 22 plant and animal species, many of which are listed as endangered or threatened under the California Endangered Species Act and/or the Federal Endangered Species Act.

The ITPs issued to the Conservancy authorized the take of covered species associated with the restoration, enhancement, operation, and management of 7,758.5 acres of upland, managed marsh and rice preserves set aside as mitigation for the City's and Sutter County's development activities under the NBHCP. It appears that the route of the proposed Line 407 traverses through or directly adjacent to Conservancy preserves along Riego and Power Line roads. Activities associated with installation of a natural gas pipeline and establishment of a permanent utility easements in these preserves may negatively impact these preserves by: (1) resulting in additional direct, indirect and cumulative impacts to the NBHCP's 22 covered species; (2) negatively impacting restoration activities that have occurred or are planned in these preserves; (3) decrease biological connectivity between and within the Natomas Basin's three major geographic areas; (4) decrease the available acreage and locations of potential Conservancy acquisitions; and (5) adversely affect implementation of the NBHCP and its operating conservation strategy. The DEIR should address the impacts of the proposed project on the NBHCP's Operating Conservation Program.

Finally, the DEIR's should consider the potential indirect and cumulative impacts on the NBHCP's Covered Species. The following is a list of possible future projects that may represent reasonably foreseeable cumulative development in the basin. If they are deemed cumulative, the effects of the proposed project may be considerably greater in light of these potential land use changes, and result in increased conservation needs for the Covered Species in the basin.

Possible future projects in the Natomas Basin:

- Natomas Fish Screen Replacement Project
- Bureau of Reclamation's Sacramento River Water Reliability Study Project
- Sacramento Metropolitan Airport Expansion Project
- Sacramento Metropolitan Airport Master Plan
- Natomas Joint Vision Project
- Downtown to Natomas Rail Light Rail Transportation Project
- Sacramento Municipal Utility Substation Expansion Projects (numerous)
- Placer Parkway
- Western Area Power Agency's Sacramento Area Voltage Support Project
- Camino Norte (residential)
- Greenbriar (residential)

In highlighting what we view may be probable and reasonably foreseeable future development in the Natomas Basin, the Services recognizes that additional development in the basin beyond that authorized under the existing federal and State permits is proposed and all concerned parties should reasonably expect that to occur. Even though specific details regarding individual projects may not be available, the effects analysis needs to provide a more thorough assessment of reasonably foreseeable additional development in the basin and the cumulative impact of the proposed project in light of other reasonably foreseeable development on the long-term viability of the operating conservation program.

#### Potential Impacts on the proposed Placer County Conservation Plan

The proposed Placer County Conservation Plan (PCCP) is currently being developed. It is designed to address the increasing demand for urban development in western Placer County, while establishing a conservation strategy designed to avoid, minimize, and compensate for the loss or modification or wetlands, waters, and species habitat. Although the PCCP is not yet approved, the Service encourages PG&E to coordinate with Placer County, the City of Lincoln, and the other PCCP proponents to design their project which would avoid selecting an alternative which would preclude the success of a future PCCP.

Please contact Jana Milliken, Senior Staff Biologist, at (916) 414-6561 if you have any questions concerning these comments for the Pacific Gas and Electric Line 406 and 407 Project.

Sincerely,

Kenneth Sanchez

Assistant Field Supervisor

cc:

Mr. Todd Gardner and Mr. Jeff Finn, California Department of Fish and Game, Rancho Cordova, California

Ms. Crystal Spurr, California State Lands Commission, Sacramento, California

Mr. John Roberts, The Natomas Basin Conservancy, Sacramento, California

Mr. Scot Mende, City of Sacramento Planning Department, Sacramento, California

Mr. Larry Bagley, County of Sutter, Yuba City, California

