CALENDAR ITEM C14

Α	5	10/16/15
		PRC 7148.1
S	1	S. Kreutzburg

TERMINATION OF A RECREATIONAL PIER LEASE AND ISSUANCE OF A GENERAL LEASE – RECREATIONAL USE

LESSEE:

Robert D. Bennett and Norma J. Bennett

APPLICANT:

RNS Management, LLC, an Oregon limited liability company

AREA, LAND TYPE, AND LOCATION:

Sovereign land located in Lake Tahoe, adjacent to 8255 Meeks Bay Avenue, near Meeks Bay, El Dorado County.

AUTHORIZED USE:

Continued use and maintenance of an existing pier and two mooring buoys.

LEASE TERM:

10 years, beginning October 16, 2015.

CONSIDERATION:

\$1,081 per year, with an annual Consumer Price Index adjustment.

SPECIFIC LEASE PROVISIONS:

Insurance:

Liability insurance in an amount no less than \$1,000,000 per occurrence.

Other:

1. If Lessee does not have valid Tahoe Regional Planning Agency (TRPA) buoy permits, Lessee is required to obtain such authorization for the mooring buoys within two years after the adoption of a Final Environmental Impact Statement (FEIS) for the Lake Tahoe Shorezone Ordinance Amendments and approval of the amended ordinances. If Lessee is unable to obtain such authorization within the time limit, they must remove the buoys.

CALENDAR ITEM NO. **C14** (CONT'D)

 Lessee expressly acknowledges and agrees that issuance of a lease does not substitute for, or provide preference in, obtaining authorizations from the TRPA or any other regulatory agency for the improvements authorized by the Commission.

OTHER PERTINENT INFORMATION:

- 1. Applicant owns the upland adjoining the lease premises.
- 2. On June 26, 2006, the Commission authorized a Recreational Pier Lease to Robert D. Bennett and Norma J. Bennett. On November 1, 2012, the upland parcel was deeded to RNS Management, LLC, an Oregon limited liability company. The Applicant is now applying for a General Lease Recreational Use. The Lessee has requested termination of the Recreational Pier Lease.
- 3. Staff recommends termination of the existing lease because the Lessee abandoned the lease by selling the upland property without executing a quitclaim deed, and that the Commission accept compensation in the amount of \$3,723 for the unauthorized occupation of state sovereign lands, for the period beginning November 1, 2012, when the Applicant took ownership, through October 15, 2015.
- 4. Termination of the lease is not a project as defined by the California Environmental Quality Act (CEQA) because it is an administrative action that will not result in direct or indirect physical changes in the environment.
 - Authority: Public Resources Code section 21065 and California Code of Regulations, Title 14, section 15378 subdivision (b)(5).
- 5. The staff recommends that the Commission find that issuance of the lease is exempt from the requirements of the California Environmental Quality Act (CEQA) as a categorically exempt project. The project is exempt under Class 1, Existing Facilities; California Code of Regulations, Title 2, section 2905, subdivision (a)(2).
 - Authority: Public Resources Code section 21084 and California Code of Regulations, Title 14, section 15300 and California Code of Regulations, Title 2, section 2905.
- 6. This activity involves lands identified as possessing significant environmental values pursuant to Public Resources Code section 6370 et seq., but such activity will not affect those significant lands. Based upon the staff's consultation with the persons nominating such lands and

CALENDAR ITEM NO. C14 (CONT'D)

through the CEQA review process, it is the staff's opinion that the project, as proposed, is consistent with its use classification.

EXHIBITS:

- A. Land Description
- B. Site and Location Map

RECOMMENDED ACTION:

It is recommended that the Commission:

CEQA FINDING:

Find that issuance of the lease is exempt from the requirements of CEQA pursuant to California Code of Regulations, Title 14, section 15061 as a categorically exempt project, Class 1, Existing Facilities; California Code of Regulations, Title 2, section 2905, subdivision (a)(2).

SIGNIFICANT LANDS INVENTORY FINDING:

Find that this activity is consistent with the use classification designated by the Commission for the land pursuant to Public Resources Code section 6370 et seq.

AUTHORIZATION:

- Authorize termination, effective October 15, 2015, of Lease No. PRC 7148.9, a Recreational Pier Lease, issued to Robert D. Bennett and Norma J. Bennett.
- 2. Authorize acceptance of compensation in the amount of \$3,723 for the unauthorized occupation of state sovereign lands, for the period of November 1, 2012 through October 15, 2015.
- 3. Authorize issuance of a General Lease Recreational Use to RNS Management, LLC, an Oregon limited liability company, beginning October 16, 2015, for a term of 10 years, for the continued use and maintenance of an existing pier and two mooring buoys as described in Exhibit A and shown on Exhibit B (for reference purposes only) attached and by this reference made a part hereof; annual rent in the amount of \$1,081, with an annual Consumer Price Index adjustment; and liability insurance in the amount of \$1,000,000 per occurrence.

EXHIBIT A

PRC 7148.1

LAND DESCRIPTION

Three parcels of submerged lands situated in the bed of Lake Tahoe, lying adjacent to Lot 3 of fractional Section 29, Township 14 North, Range 17 East, M.D.B.&M., as shown on Official Government Township Plat approved January 17, 1866, County of El Dorado, State of California, more particularly described as follows:

PARCEL 1 - PIER

All those lands underlying an existing pier and catwalk lying adjacent to those parcels described in Grant Deed recorded December 4, 2002 in Document Number 2002-0094635-00 in Official Records of said County.

TOGETHER WITH any applicable Impact Area(s).

EXCEPTING THEREFROM any portion lying landward of elevation 6223 feet LTD on the shoreline of said Lake Tahoe.

PARCELS 2 & 3 - BUOYS

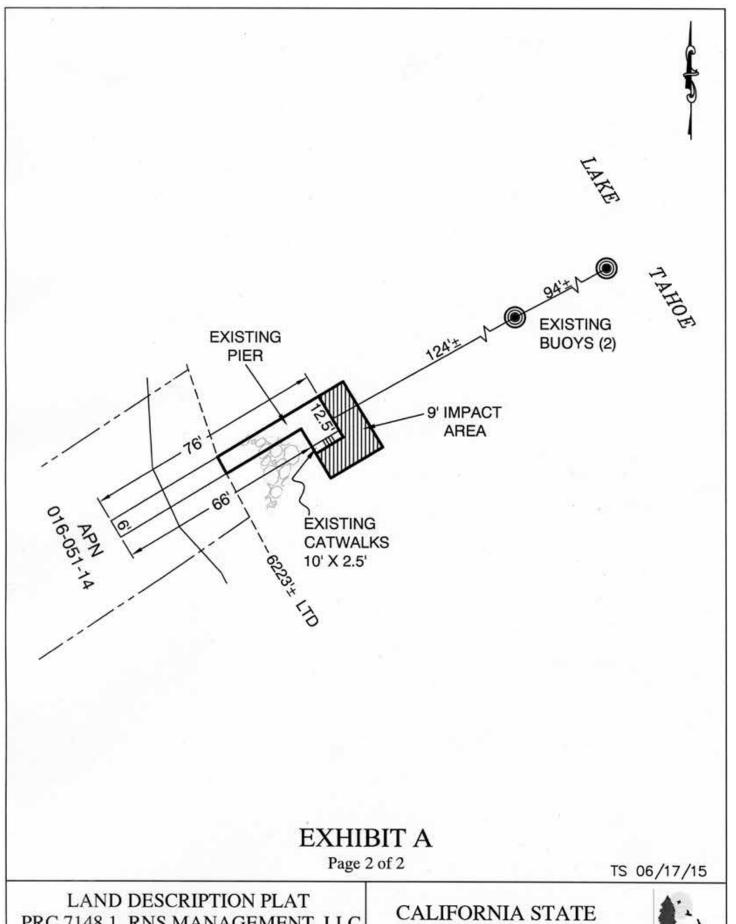
Two circular parcels of land, each being 50 feet in diameter, underlying two existing buoys lying adjacent to those parcels described in Grant Deed recorded December 4, 2002 in Document Number 2002-0094635-00 in Official Records of said County.

Accompanying plat is hereby made part of this description.

END OF DESCRIPTION

Prepared 06/17/2015 by the California State Lands Commission Boundary Unit.

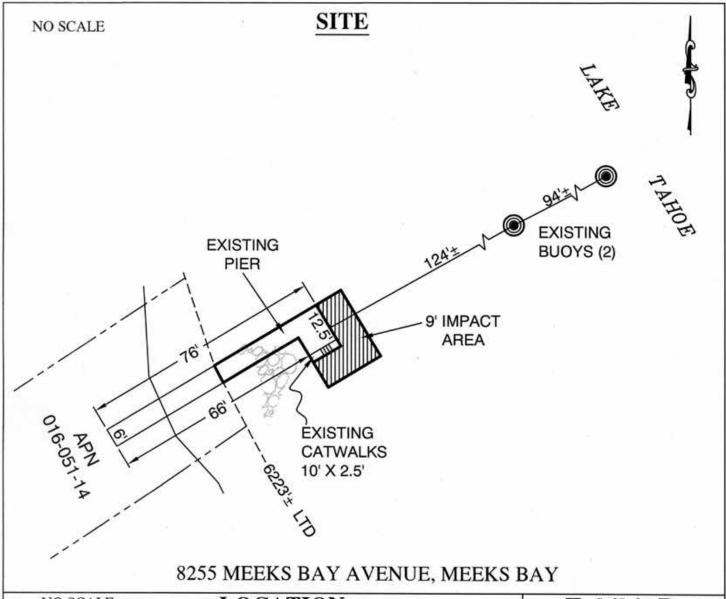


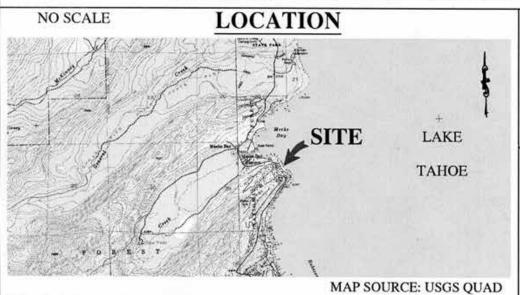


PRC 7148.1, RNS MANAGEMENT, LLC EL DORADO COUNTY

LANDS COMMISSION







This Exhibit is solely for purposes of generally defining the lease premises, is based on unverified information provided by the Lessee or other parties and is not intended to be, nor shall it be construed as, a waiver or limitation of any State

interest in the subject or any other property.

Exhibit B

PRC 7148.1 RNS MANAGEMENT, LLC APN 016-051-14 GENERAL LEASE -RECREATIONAL USE EL DORADO COUNTY

