# CALENDAR ITEM C27

Α	1	08/19/15
		PRC 8599.1
S	1	M. Schroeder

#### **GENERAL LEASE - RECREATIONAL USE**

#### APPLICANT:

GEA Holdings, L.L.C., an Iowa Limited Liability Company

#### AREA, LAND TYPE, AND LOCATION:

Sovereign land in Lake Tahoe, adjacent to 5970 North Lake Boulevard, near Carnelian Bay, Placer County.

#### **AUTHORIZED USE:**

Continued use and maintenance of an existing pier and two mooring buoys.

#### **LEASE TERM:**

10 years, beginning August 19, 2015.

#### **CONSIDERATION:**

\$1,355 per year, with an annual Consumer Price Index (CPI) adjustment.

#### SPECIFIC LEASE PROVISIONS:

#### Insurance:

Liability insurance in an amount no less than \$1,000,000 per occurrence.

#### Other:

- 1. If Lessee does not have valid Tahoe Regional Planning Agency (TRPA) buoy permits, Lessee is required to obtain such authorization for the mooring buoys within two years after the adoption of a Final Environmental Impact Statement (FEIS) for the Lake Tahoe Shorezone Ordinance Amendments and approval of the amended ordinances. If Lessee is unable to obtain such authorization within the time limit, they must remove the buoys.
- 2. Lessee expressly acknowledges and agrees that issuance of a lease does not substitute for, or provide preference in, obtaining authorizations from TRPA or any other regulatory agency for the improvements authorized by the Commission.

## CALENDAR ITEM NO. **C27** (CONT'D)

#### OTHER PERTINENT INFORMATION:

- Applicant owns the upland adjoining the lease premises.
- 2. On August 8, 2005, the Commission authorized a Recreational Pier Lease to Gregory E. Abel for an existing pier and two mooring buoys. That lease expired on April 13, 2015.
- 3. On December 26, 2012, the upland was deeded to GEA Holdings, L.L.C., an Iowa Limited Liability Company. The Applicant is now applying for a General Lease Recreational Use.
- 4. Staff recommends that the Commission accept compensation in the amount of \$4,291 for the unauthorized occupation of State land, for the period beginning December 26, 2012, when the Applicant took ownership, through August 18, 2015.
- 5. The staff recommends that the Commission find that this activity is exempt from the requirements of the California Environmental Quality Act (CEQA) as a categorically exempt project. The project is exempt under Class 1, Existing Facilities; California Code of Regulations, Title 2, section 2905, subdivision (a)(2).

Authority: Public Resources Code section 21084 and California Code of Regulations, Title 14, section 15300 and California Code of Regulations, Title 2, section 2905.

6. This activity involves lands identified as possessing significant environmental values pursuant to Public Resources Code section 6370 et seq., but such activity will not affect those significant lands. Based upon the staff's consultation with the persons nominating such lands and through the CEQA review process, it is the staff's opinion that the project, as proposed, is consistent with its use classification.

#### **EXHIBITS:**

- A. Land Description
- B. Site and Location Map

#### **RECOMMENDED ACTION:**

It is recommended that the Commission:

#### **CEQA FINDING:**

Find that the activity is exempt from the requirements of CEQA pursuant to California Code of Regulations, Title 14, section 15061 as a

## CALENDAR ITEM NO. **C27** (CONT'D)

categorically exempt project, Class 1, Existing Facilities; California Code of Regulations, Title 2, section 2905, subdivision (a)(2).

#### SIGNIFICANT LANDS INVENTORY FINDING:

Find that this activity is consistent with the use classification designated by the Commission for the land pursuant to Public Resources Code section 6370 et seq.

#### **AUTHORIZATION:**

- Authorize acceptance of compensation in the amount of \$4,291, for the unauthorized occupation of state lands, for the period of December 26, 2012, through August 18, 2015.
- 2. Authorize issuance of a General Lease Recreational Use to GEA Holdings, L.L.C., an Iowa Limited Liability Company, beginning August 19, 2015, for a term of 10 years, for the continued use and maintenance of an existing pier and two mooring buoys, as described in Exhibit A and shown on Exhibit B (for reference purposes only) attached and by this reference made a part hereof; annual rent in the amount of \$1,355 with an annual Consumer Price Index adjustment; and liability insurance in an amount no less than \$1,000,000 per occurrence.

#### LAND DESCRIPTION

Three parcels of submerged land situate in the bed of Lake Tahoe, lying adjacent to Lot 1 fractional Section 15, Township 16 North, Range 17 East MDBM, approved November 10, 1865, County of Placer, State of California, and more particularly described as follows:

PARCEL 1 – PIER

All those lands underlying an existing pier and catwalk lying adjacent to that parcel as described as that Grant Deed recorded December 26, 2012 as Document Number 2012-0124614 of Official Records of said County.

TOGETHER WITH any applicable impact area(s).

EXCEPTING THEREFROM any portion(s) lying landward of elevation 6223 feet LTD on the shoreline of said Lake Tahoe.

PARCELS 2, 3 - BUOYS (2)

Two circular parcels of land being 50 feet in diameter, underlying two (2) existing buoys lying adjacent to said parcel.

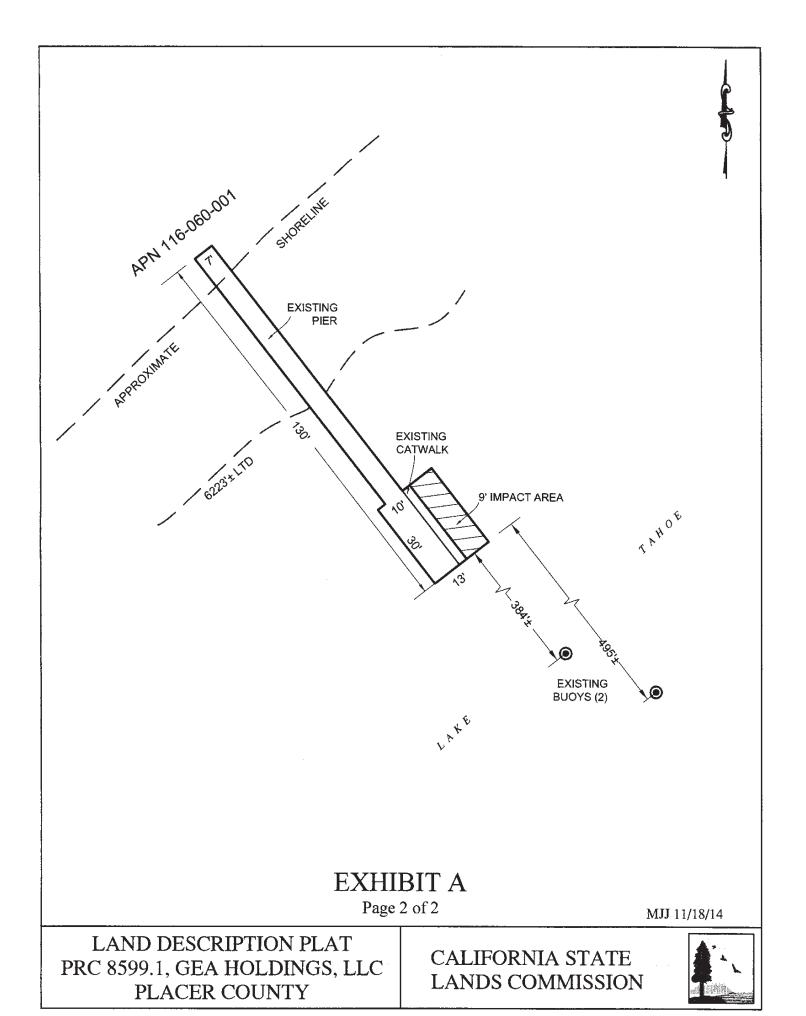
Accompanying plat is hereby made a part of this description.

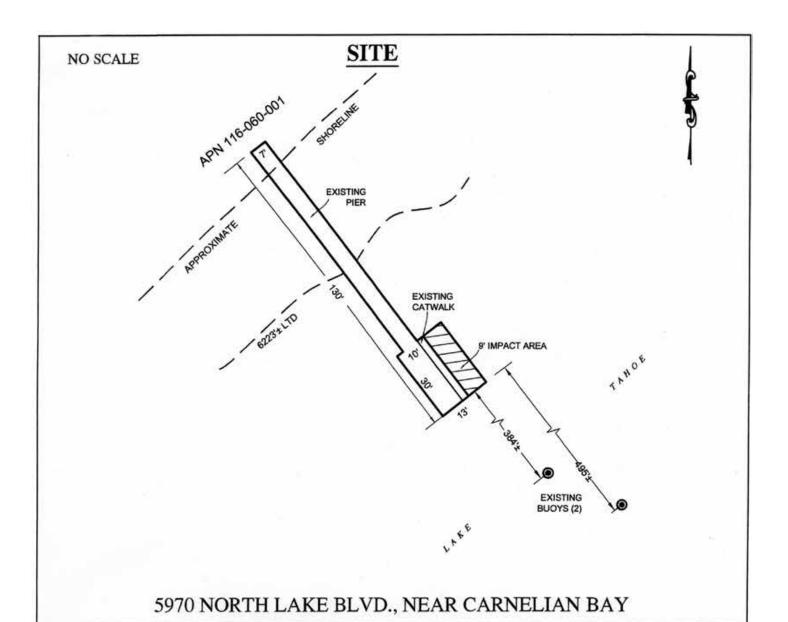
#### **END OF DESCRIPTION**

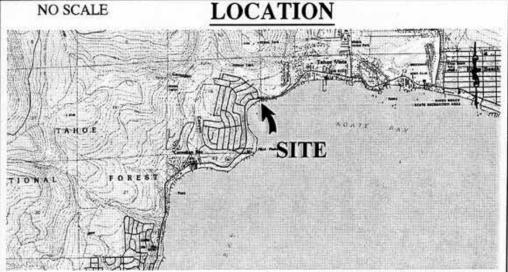
Prepared November 25, 2014 by the California State Lands Commission Boundary Unit.



Page 1 of 2







MAP SOURCE: USGS QUAD

This Exhibit is solely for purposes of generally defining the lease premises, is based on unverified information provided by the Lessee or other parties and is not intended to be, nor shall it be construed as, a waiver or limitation of any State interest in the subject or any other property.

## Exhibit B

PRC 8599.1 GEA HOLDINGS, LLC APN 116-060-001 GENERAL LEASE -RECREATIONAL USE PLACER COUNTY

