CALENDAR ITEM C15

A	1	08/19/15
		PRC 3203.1
S	1	S. Kreutzburg

GENERAL LEASE - RECREATIONAL USE

APPLICANT:

Mark Alan Hogan, Family Administrative Trustee of the Hogan Family Trust

AREA, LAND TYPE, AND LOCATION:

Sovereign land in Lake Tahoe, adjacent to 2624 West Lake Boulevard, near Tahoe City, Placer County.

AUTHORIZED USE:

Continued use and maintenance of an existing pier, boathouse with boat lift, and one mooring buoy previously authorized by the Commission; and use and maintenance of an existing sundeck with stairs not previously authorized by the Commission.

LEASE TERM:

10 years, beginning December 12, 2015.

CONSIDERATION:

\$2,369 per year, with the State reserving the right to fix a different rent periodically during the lease term as provided in the lease.

SPECIFIC LEASE PROVISIONS:

Insurance:

Liability insurance in an amount no less than \$1,000,000 per occurrence.

Other:

1. The proposed lease contains a provision requiring the Applicant to obtain authorization from the Tahoe Regional Planning Agency (TRPA) for the mooring buoy within two years after the adoption of a Final Environmental Impact Statement (FEIS) for the Lake Tahoe Shorezone Ordinance Amendments and approval of the amended ordinances. This is a continuation of the process the Commission used from approximately 1995 to October 2008 when TRPA adopted a FEIS and Ordinance Amendments supported by the FEIS. In September 2010, the U.S. District Court invalidated the FEIS and nullified the Amendments. When additional information is

CALENDAR ITEM NO. C15 (CONT'D)

available, Commission staff will advise the Commission on any suggested modifications to the process used by the Commission pending resolution of the TRPA FEIS and amended ordinance issues.

- 2. Lessee expressly acknowledges and agrees that issuance of a lease does not substitute for, or provide preference in, obtaining authorizations from TRPA or any other regulatory agency for the improvements authorized by the Commission.
- 3. The lease contains provisions stating that the existing sundeck with stairs, as shown on the attached Exhibit B, cannot be expanded, and if repairs to any portion of the existing sundeck cost more than 50 percent of the base value of the sundeck, then the sundeck with stairs must be removed from the lease premises.

OTHER PERTINENT INFORMATION:

- 1. Applicant owns the upland adjoining the lease premises.
- 2. On February 9, 2006, the Commission authorized a 10-year Recreational Pier Lease to Bernice Rae Hogan, Trustee of the Bernice Rae Hogan Revocable Trust, dated November 9, 1994. That lease expires on December 11, 2015. On September 11, 2013, the upland property was deeded to Mark Alan Hogan, Family Administrative Trustee of the Hogan Family Trust. The Applicant is now applying for a General Lease Recreational Use.
- 3. The sundeck with stairs has been in Lake Tahoe for many years, but was not previously authorized by the Commission. The sundeck with stairs does not interfere with the public's trust needs at this location and time and for the foreseeable term of the proposed lease. As such, staff recommends including the Applicant's sundeck with stairs in the lease.
- 4. The staff recommends that the Commission find that this activity is exempt from the requirements of the California Environmental Quality Act (CEQA) as a categorically exempt project. The project is exempt under Class 1, Existing Facilities; California Code of Regulations, Title 2, section 2905, subdivision (a)(2).

Authority: Public Resources Code section 21084 and California Code of Regulations, Title 14, section 15300 and California Code of Regulations, Title 2, section 2905.

CALENDAR ITEM NO. C15 (CONT'D)

5. This activity involves lands identified as possessing significant environmental values pursuant to Public Resources Code section 6370 et seq., but such activity will not affect those significant lands. Based upon the staff's consultation with the persons nominating such lands and through the CEQA review process, it is the staff's opinion that the project, as proposed, is consistent with its use classification.

EXHIBITS:

- A. Land Description
- B. Site and Location Map

RECOMMENDED ACTION:

It is recommended that the Commission:

CEQA FINDING:

Find that the activity is exempt from the requirements of CEQA pursuant to California Code of Regulations, Title 14, section 15061 as a categorically exempt project, Class 1, Existing Facilities; California Code of Regulations, Title 2, section 2905, subdivision (a)(2).

SIGNIFICANT LANDS INVENTORY FINDING:

Find that this activity is consistent with the use classification designated by the Commission for the land pursuant to Public Resources Code section 6370 et seq.

AUTHORIZATION:

Authorize issuance of a General Lease – Recreational Use to Mark Alan Hogan, Family Administrative Trustee of The Hogan Family Trust, beginning December 12, 2015, for a term of 10 years, for the continued use and maintenance of an existing pier, boathouse with boat lift, and one mooring buoy previously authorized by the Commission, and use and maintenance of an existing sundeck with stairs not previously authorized by the Commission as described in Exhibit A and shown on Exhibit B (for reference purposes only) attached and by this reference made a part hereof; annual rent in the amount of \$2,369 with the State reserving the right to fix a different rent periodically during the lease term, as provided in the lease; and liability insurance in an amount no less than \$1,000,000 per occurrence.

EXHIBIT A

PRC 3203.1

LAND DESCRIPTION

Two parcels of submerged lands situated in the bed of Lake Tahoe, lying adjacent to Lot 4 of fractional Section 24, Township 15 North, Range 16 East, M.D.B.&M., as shown on Official Government Township Plat approved December 20, 1865, County of Placer, State of California, more particularly described as follows:

PARCEL 1 – PIER

All those lands underlying an existing pier, catwalk, boat house with a boat lift and sundeck lying adjacent to that parcel as described in Exhibit A of Quitclaim Deed recorded September 11, 2013 as Document Number 2013-0089594-00 in Official Records of said County.

TOGETHER WITH any applicable Impact Area(s).

EXCEPTING THEREFROM any portion lying landward of elevation 6223 feet LTD on the shoreline of said Lake Tahoe.

PARCEL 2 - BUOY

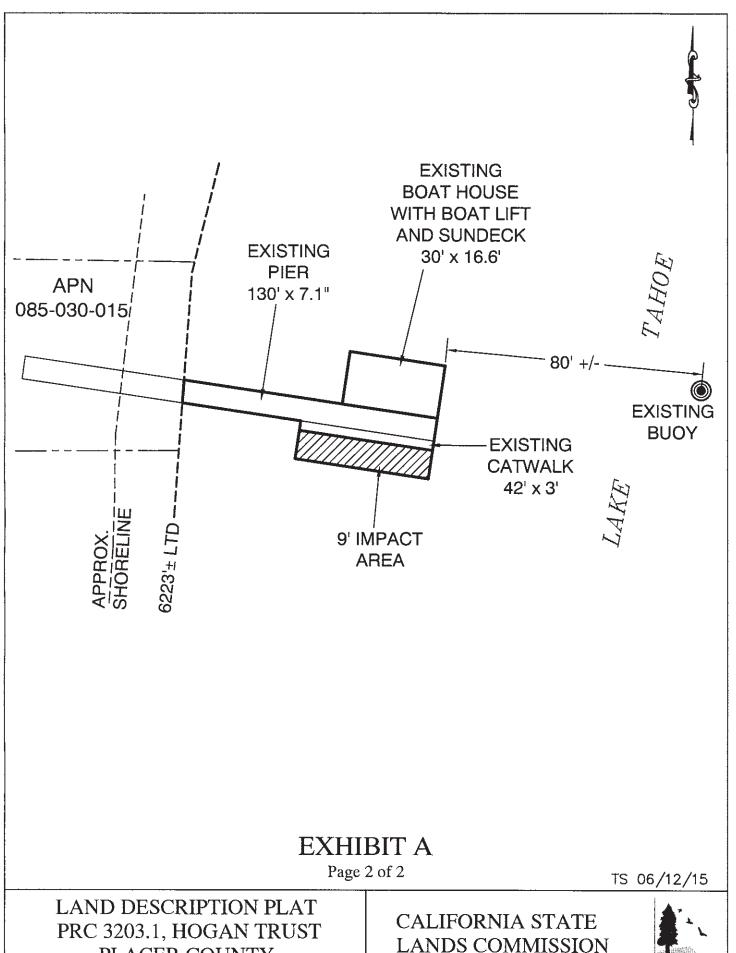
A circular parcel of land, being 50 feet in diameter, underlying an existing buoy lying adjacent to that parcel as described in Exhibit A of Quitclaim Deed recorded September 11, 2013 as Document Number 2013-0089594-00 in Official Records of said County.

Accompanying plat is hereby made part of this description.

END OF DESCRIPTION

Prepared 06/12/2015 by the California State Lands Commission Boundary Unit.

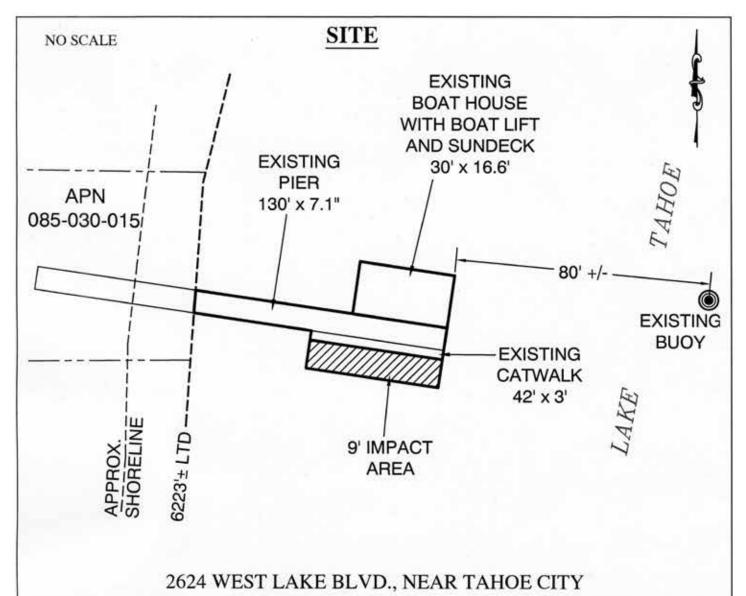


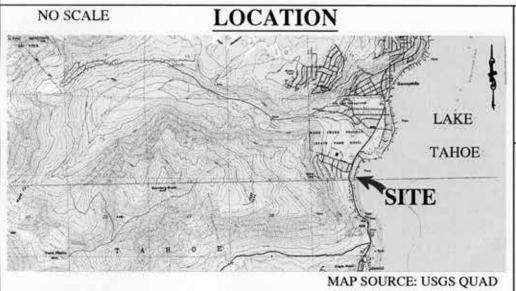


PLACER COUNTY

LANDS COMMISSION







This Exhibit is solely for purposes of generally defining the lease premises, is based on unverified information provided by the Lessee or other parties and is not intended to be, nor shall it be construed as, a waiver or limitation of any State interest in the subject or any other property.

Exhibit B

PRC 3203.1 HOGAN TRUST APN 085-030-015 GENERAL LEASE-RECREATIONAL USE PLACER COUNTY

