CALENDAR ITEM C68

Α	7	04/23/15
		PRC 8516.1
S	6	J. Sampson

GENERAL LEASE - RECREATIONAL USE

APPLICANT:

Raymond D. Haywood, Jr. and Kimberly D. Haywood

AREA, LAND TYPE, AND LOCATION:

Sovereign land located in the Sacramento River, adjacent to 6837 Garden Highway, near the city of Sacramento, Sacramento County.

AUTHORIZED USE:

Use and maintenance of a single-berth floating boat dock, boat lift, gangway, and three pilings.

LEASE TERM:

10 years, beginning April 1, 2014

CONSIDERATION:

\$238 per year, with an annual Consumer Price Index adjustment.

SPECIFIC LEASE PROVISIONS:

Liability insurance in an amount no less than \$1,000,000 per occurrence.

OTHER PERTINENT INFORMATION:

- 1. Applicant owns the upland adjoining the lease premises.
- 2. On April 5, 2004, the Commission authorized issuance of a 10-year Recreational Pier Lease to Raymond Haywood Jr. and Kimberly D. Fonseca. That lease expired March 31, 2014. The Applicant is now applying for a General Lease Recreational Use.
- 3. The staff recommends that the Commission find that this activity is exempt from the requirements of the California Environmental Quality Act (CEQA) as a categorically exempt project. The project is exempt under Class 1, Existing Facilities; California Code of Regulations, Title 2, section 2905, subdivision (a)(2).

CALENDAR ITEM NO. **C68** (CONT'D)

Authority: Public Resources Code section 21084 and California Code of Regulations, Title 14, section 15300 and California Code of Regulations, Title 2, section 2905.

4. This activity involves lands identified as possessing significant environmental values pursuant to Public Resources Code section 6370 et seq., but such activity will not affect those significant lands. Based upon the staff's consultation with the persons nominating such lands and through the CEQA review process, it is the staff's opinion that the project, as proposed, is consistent with its use classification.

EXHIBITS:

- A. Land Description
- B. Site and Location Map

RECOMMENDED ACTION:

It is recommended that the Commission:

CEQA FINDING:

Find that the activity is exempt from the requirements of CEQA pursuant to California Code of Regulations, Title 14, section 15061 as a categorically exempt project, Class 1, Existing Facilities; California Code of Regulations, Title 2, section 2905, subdivision (a)(2).

SIGNIFICANT LANDS INVENTORY FINDING:

Find that this activity is consistent with the use classification designated by the Commission for the land pursuant to Public Resources Code section 6370 et seq.

AUTHORIZATION:

Authorize issuance of a General Lease – Recreational Use to Raymond D. Haywood, Jr. and Kimberly D. Haywood beginning April 1, 2014, for a term of 10 years, for use and maintenance of a single-berth floating boat dock, boat lift, gangway, and three pilings, as described in Exhibit A and shown on Exhibit B (for reference purposes only), attached and by this reference made a part hereof; consideration: \$238 per year, with an annual Consumer Price Index adjustment; liability insurance in an amount no less than \$1,000,000 per occurrence.

EXHIBIT A

PRC 8516.1

LAND DESCRIPTION

A parcel of tide and submerged land situate in the bed of the Sacramento River, lying adjacent to Swamp and Overflow Survey 922, patented July 16, 1898 of the County of Sacramento, State of California, and more particularly described as follows:

All those lands underlying an existing floating boat dock, gangway, boat lift, and three (3) pilings lying adjacent to that parcel as described in Exhibit "A" of that Grant Deed recorded January 24, 2007 in Book 20070124 Page 1027 of Official Records of said County.

TOGETHER WITH any applicable impact area(s).

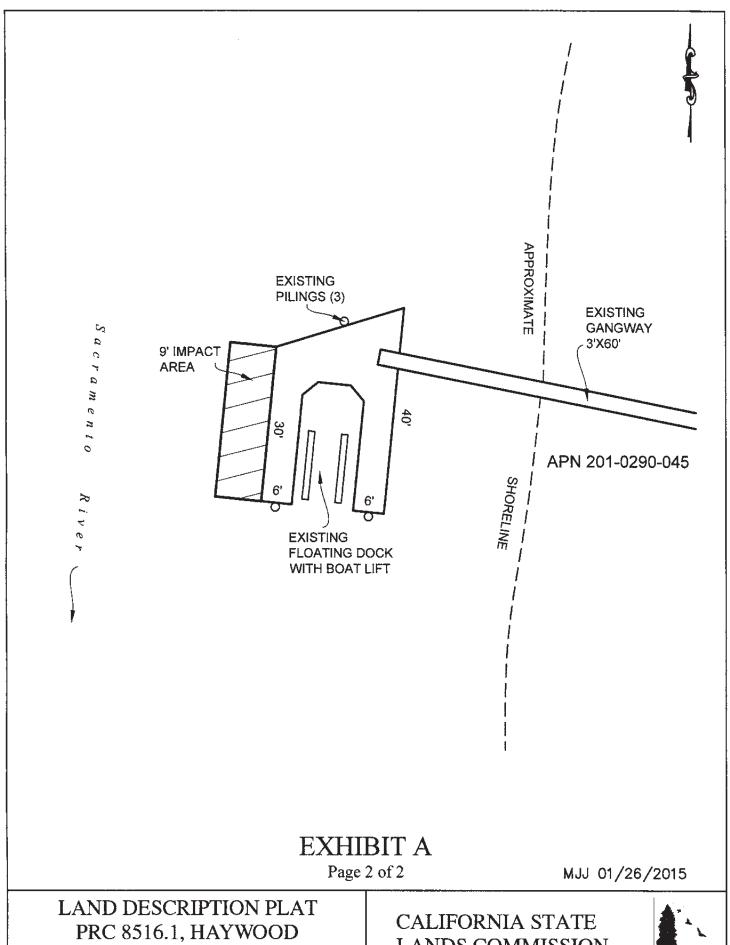
EXCEPTING THEREFROM any portion(s) lying landward of the Ordinary High Water Mark of the Sacramento River.

Accompanying plat is hereby made a part of this description.

END OF DESCRIPTION

Prepared January 26, 2015 by the California State Lands Commission Boundary Unit.

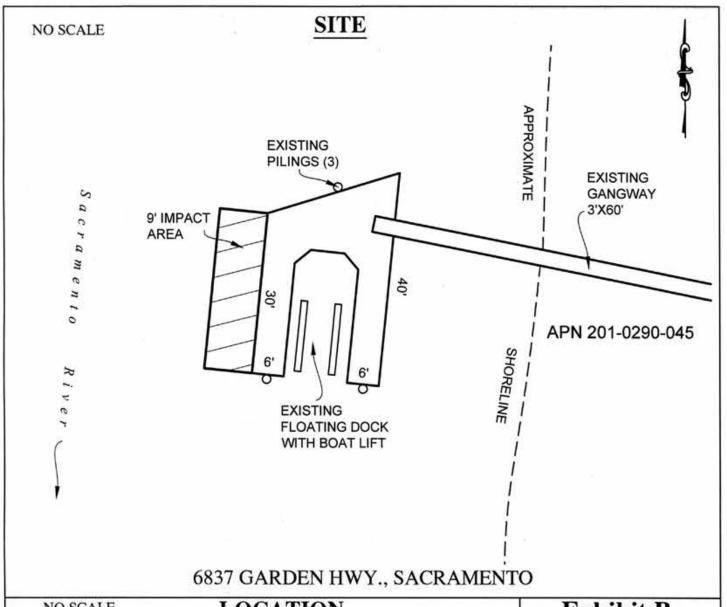


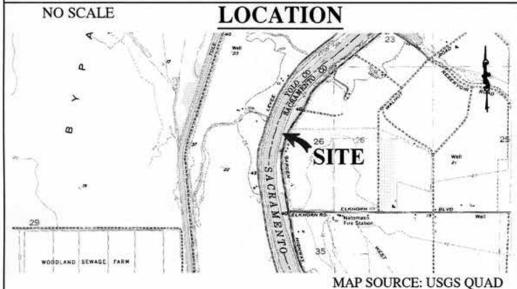


SACRAMENTO COUNTY

LANDS COMMISSION







This Exhibit is solely for purposes of generally defining the lease premises, is based on unverified information provided by the Lessee or other parties and is not intended to be, nor shall it be construed as, a waiver or limitation of any State interest in the subject or any other property.

Exhibit B

PRC 8516.1 HAYWOOD APN 201-0290-045 GENERAL LEASE -RECREATIONAL USE SACRAMENTO COUNTY

