CALENDAR ITEM C09

Α	1	04/23/15
		PRC 7829.1
S	1	C. Hudson

REVISION OF RENT

LESSEE:

Tuscarora Gas Transmission Company 201 W. North River Drive, Suite 505 Spokane, WA 99201

AREA, LAND TYPE, AND LOCATION:

0.091 acre, more or less, of sovereign lands in the bed of the Pit River at five separate locations, near the city of Alturas, Modoc County.

AUTHORIZED USE:

Continued use and maintenance of three existing 20-inch diameter natural gas main pipelines (mainlines) and two 4-inch lateral lines.

LEASE TERM:

49 years, beginning June 1, 1995.

CONSIDERATION:

This lease provides that Lessor may modify the rent periodically during the lease term. Pursuant to this provision, staff has conducted a review of the rent under this lease and recommends that the rent be revised from \$500 per year to \$2,250 per year, effective June 1, 2015.

OTHER PERTINENT INFORMATION:

- On May 3, 1995, the Commission authorized a General Lease Right-of-Way Use with Tuscarora Gas Transmission Company. On October 17, 1995, the Commission authorized an amendment of lease to include two 4-inch diameter lateral lines, in the bed of the Pit River at two additional locations. The lease will expire on May 31, 2044.
- 2. The Lessee is in compliance with state and federal pipeline safety regulations and is monitored through a comprehensive inspection and enforcement program.

CALENDAR ITEM NO. C09 (CONT'D)

- 3. Staff conducted the rent review called for in the lease and recommends that the rent be increased to \$2,250 per year, effective June 1, 2015.
- 4. The staff recommends that the Commission find that the subject revision of rent does not have a potential for resulting in either a direct or a reasonably foreseeable indirect physical change in the environment, and is, therefore, not a project in accordance with the California Environmental Quality Act (CEQA).

Authority: Public Resources Code section 21065 and California Code of Regulations, Title 14, sections 15060, subdivision (c)(3), and 15378.

EXHIBIT:

A. Site and Location Map

RECOMMENDED ACTION:

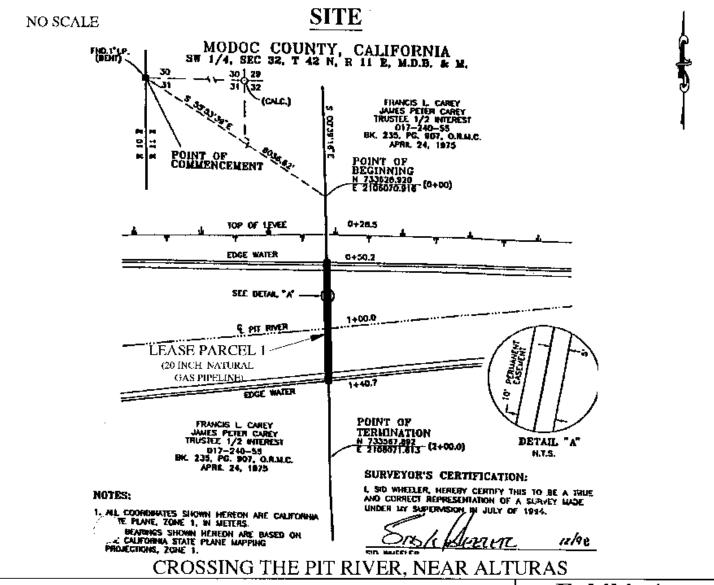
It is recommended that the Commission:

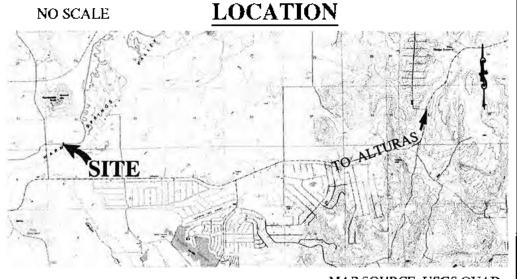
CEQA FINDING:

Find that the subject revision of rent is not subject to the requirements of CEQA pursuant to California Code of Regulations, Title 14, section 15060, subdivision (c)(3), because the subject activity is not a project as defined by the Public Resources Code section 21065 and California Code of Regulations, Title 14, section 15378.

AUTHORIZATION:

Approve the revision of rent for Lease No. PRC 7829.1 from \$500 per year to \$2,250 per year, effective June 1, 2015.





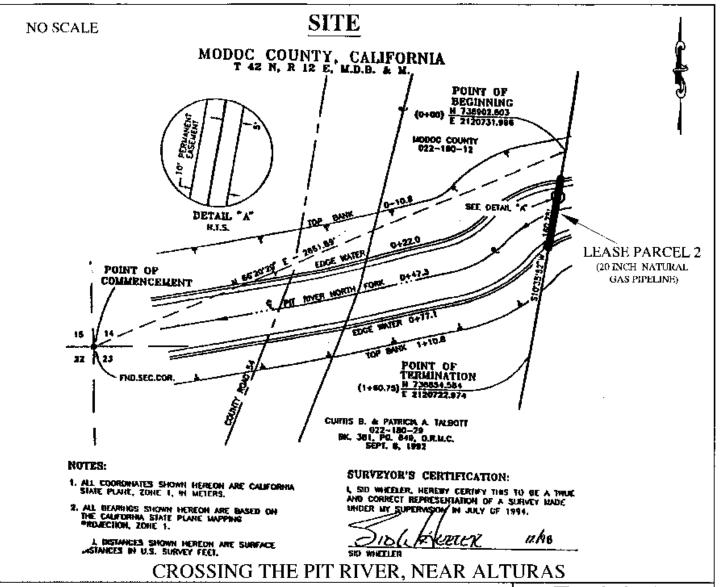
MAP SOURCE: USGS QUAD

This Exhibit is solely for purposes of generally defining the lease premises, is based on unverified information provided by the Lessee or other parties and is not intended to be, nor shall it be construed as, a waiver or limitation of any State interest in the subject or any other property.

Exhibit A

PRC 7829.1
TUSCARORA GAS
TRANSMISSION CO.
APN 017-240-55
GENERAL LEASE RIGIIT-OF-WAY USE
MODOC COUNTY
Sheet 1 of 5





NO SCALE

LOCATION



MAP SOURCE: USGS QUAD

This Exhibit is solely for purposes of generally defining the lease premises, is based on unverified information provided by the Lessee or other parties and is not intended to be, nor shall it be construed as, a waiver or limitation of any State interest in the subject or any other property.

Exhibit A

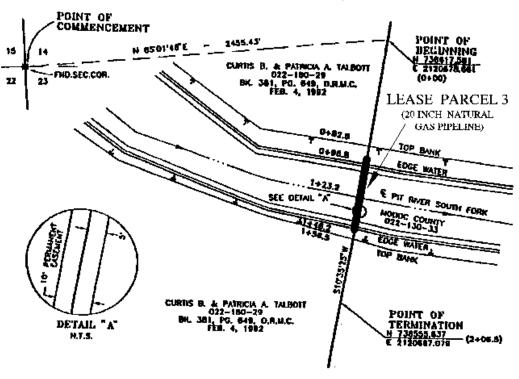
PRC 7829.1
TUSCARORA GAS
TRANSMISSION CO.
APN 022-280-55
GENERAL LEASE RIGHT-OF-WAY USE
MODOC COUNTY
Sheet 2 of 5



NO SCALE

SITE

MODOC COUNTY, CALIFORNIA



NOTES:

- 1. ALL COORDINATES SHOWN HEREON ARE CALFORNIA STATE PLANE, ZONE 1, IN METERS.
- 2. ALL BEANNES SHOWN HEREOM ARE BASED ON THE CALIFORNIA STATE PLANE MAPPING PROJECTION, ZONE 1.

ALL DISTANCES SHOWN HEREON ARE SURFACE DISTANCES IN U.S. SURVEY FEET.

SURVEYOR'S CERTIFICATION:

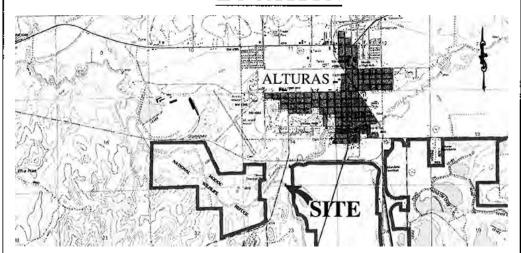
I, SID WHEELER, HEREBY CERTIFY THAS TO GC A TRUE AND CORRECT REPRESENTATION OF A SURVEY MADE UNDER MY SUPERVISION AND JUNY OF 1984

SIST SEPTIME 12/98

CROSSING THE PIT RIVER, NEAR ALTURAS

NO SCALE

LOCATION



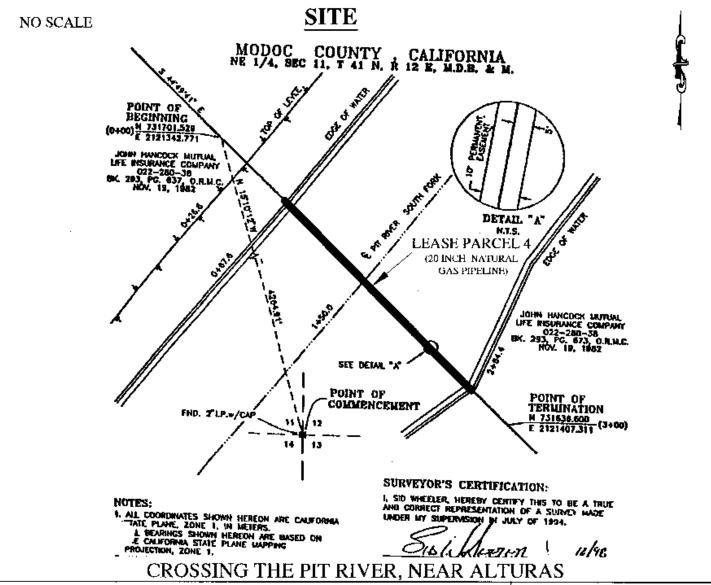
MAP SOURCE: USGS QUAD

This Exhibit is solely for purposes of generally defining the lease premises, is based on unverified information provided by the Lessee or other parties and is not intended to be, nor shall it be construed as, a waiver or limitation of any State interest in the subject or any other property.

Exhibit A

PRC 7829.1
TUSCARORA GAS
TRANSMISSION CO.
APN 022-180-29
GENERAL LEASE RIGHT-OF-WAY USE
MODOC COUNTY
Sheet 3 of 5







LOCATION



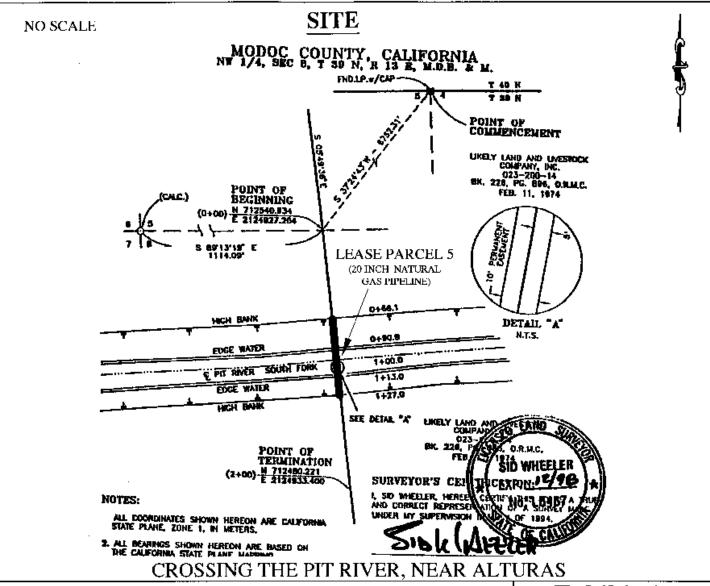
MAP SOURCE: USGS QUAD

This Exhibit is solely for purposes of generally defining the lease premises, is based on unverified information provided by the Lessee or other parties and is not intended to be, nor shall it be construed as, a waiver or limitation of any State interest in the subject or any other property.

Exhibit A

PRC 7829.1
TUSCARORA GAS
TRANSMISSION CO.
APN 022-280-38
GENERAL LEASE RIGHT-OF-WAY USE
MODOC COUNTY
Sheet 4 of 5





MAP SOURCE: USGS QUAD

NO SCALE LOCATION Road on level TO ALTURAS Correl LIKELY Subvision Sub

This Exhibit is solely for purposes of generally defining the lease premises, is based on unverified information provided by the Lessee or other parties and is not intended to be, nor shall it be construed as, a waiver or limitation of any State interest in the subject or any other property.

Exhibit A

PRC 7829.1 TUSCARORA GAS TRANSMISSION CO. APN 023-200-14 GENERAL LEASE -RIGHT-OF-WAY USE MODOC COUNTY Sheet 5 of 5

