# CALENDAR ITEM C01

Α	5	12/17/14
		PRC 4955.1
S	1	G. Asimakopoulos

#### **GENERAL LEASE - RECREATIONAL USE**

#### APPLICANT:

Helen E. O'Brien, Trustee of the Helen E. O'Brien 2000 Trust dated 03/20/00

#### AREA, LAND TYPE, AND LOCATION:

Sovereign land in Lake Tahoe, adjacent to 3037 Jameson Beach Road, near the city of South Lake Tahoe, El Dorado County.

#### **AUTHORIZED USE:**

Continued use and maintenance of an existing pier and two mooring buoys.

#### LEASE TERM:

10 years, beginning October 3, 2014.

#### CONSIDERATION:

\$796 per year, with an annual Consumer Price Index adjustment.

#### SPECIFIC LEASE PROVISIONS:

#### Insurance:

Liability insurance in an amount no less than \$1,000,000 per occurrence.

#### Other:

1. The proposed lease contains a provision requiring the Applicant to obtain authorization from the Tahoe Regional Planning Agency (TRPA) for the mooring buoys within two years after the adoption of a Final Environmental Impact Statement (FEIS) for the Lake Tahoe Shorezone Ordinance Amendments and approval of the amended ordinances. This is a continuation of the process the Commission used from approximately 1995 to October 2008 when TRPA adopted an FEIS and Ordinance Amendments supported by the FEIS. In September 2010, the U.S. District Court invalidated the FEIS and nullified the Amendments. When additional information is available, Commission staff will advise the Commission on any suggested modifications to the process used by the Commission pending resolution of the TRPA FEIS and amended ordinance issues.

## CALENDAR ITEM NO. **C01** (CONT'D)

2. Lessee expressly acknowledges and agrees that issuance of a Lease does not substitute for, or provide preference in, obtaining authorizations from the TRPA or any other regulatory agency for the improvements authorized by the Commission.

#### OTHER PERTINENT INFORMATION:

- 1. Applicant owns the upland parcel adjoining the lease premises.
- 2. On June 20, 2005, the Commission authorized a 10-year Recreational Pier Lease with Helen E. O'Brien, Trustee of the Helen E. O'Brien 2000 Trust dated 03/20/00. The lease expired on October 2, 2014. The Applicant is now applying for a General Lease Recreational Use.
- 3. The staff recommends that the Commission find that this activity is exempt from the requirements of the California Environmental Quality Act (CEQA) as a categorically exempt project. The project is exempt under Class 1, Existing Facilities; California Code of Regulations, Title 2, section 2905, subdivision (a)(2).

Authority: Public Resources Code section 21084 and California Code of Regulations, Title 14, section 15300 and California Code of Regulations, Title 2, section 2905.

4. This activity involves lands identified as possessing significant environmental values pursuant to Public Resources Code section 6370 et seq., but such activity will not affect those significant lands. Based upon the staff's consultation with the persons nominating such lands and through the CEQA review process, it is the staff's opinion that the project, as proposed, is consistent with its use classification.

#### **EXHIBITS**:

- A. Land Description
- B. Site and Location Map

#### **RECOMMENDED ACTION:**

It is recommended that the Commission:

#### **CEQA FINDING:**

Find that the activity is exempt from the requirements of CEQA pursuant to California Code of Regulations, Title 14, section 15061 as a categorically exempt project, Class 1, Existing Facilities; California Code of Regulations, Title 2, section 2905, subdivision (a)(2).

## CALENDAR ITEM NO. **C01** (CONT'D)

#### SIGNIFICANT LANDS INVENTORY FINDING:

Find that this activity is consistent with the use classification designated by the Commission for the land pursuant to Public Resources Code section 6370 et seq.

#### **AUTHORIZATION:**

Authorize issuance of a General Lease – Recreational Use to Helen E. O'Brien, Trustee of the Helen E. O'Brien 2000 Trust dated 03/20/00, beginning October 3, 2014, for a term of 10 years, for the continued use and maintenance of an existing pier and two mooring buoys, as described in Exhibit A and shown on Exhibit B (for reference purposes only) attached and by this reference made a part hereof; annual rent in the amount of \$796, with an annual Consumer Price Index adjustment; and liability insurance in an amount no less than \$1,000,000 per occurrence.

#### EXHIBIT A

#### PRC 4955.1

#### LAND DESCRIPTION

Three (3) parcels of submerged lands situated in the bed of Lake Tahoe, lying adjacent to Lot 4 of fractional Section 6, Township 12 North, Range 18 East, M.D.B.&M., as shown on Official Government Township Plat approved November 9, 1866, County of El Dorado, State of California, more particularly described as follows:

#### PARCEL 1 – PIER

All those lands underlying an existing pier lying adjacent to those parcels as described in Grant Deed recorded May 15, 2001 as Document Number 20010028361 in Official Records of said County.

EXCEPTING THEREFROM any portion lying landward of elevation 6223 feet LTD on the shoreline of said Lake Tahoe.

#### PARCELS 2 & 3 – BUOYS

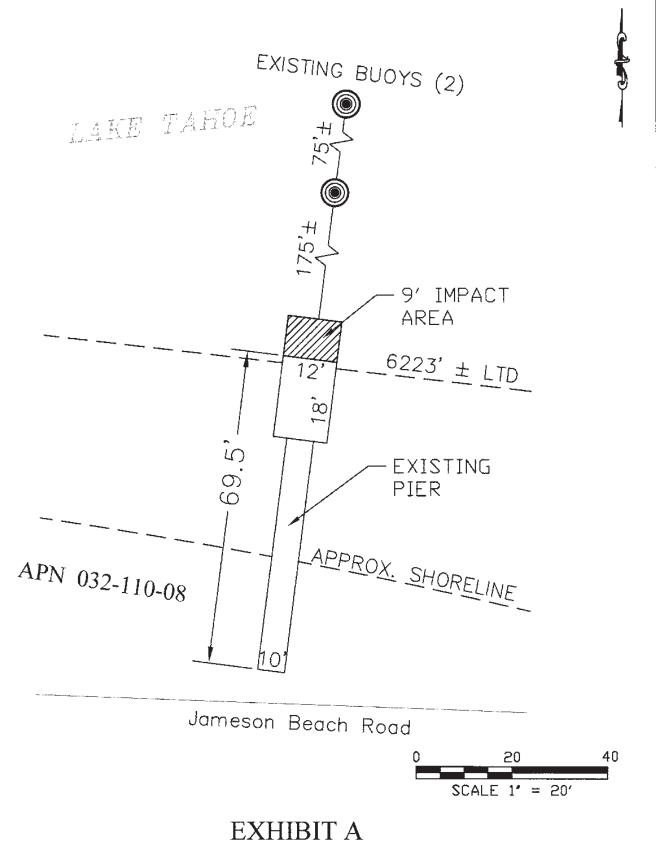
Two circular parcels of land, each being 50 feet in diameter, underlying two existing buoys lying adjacent to those parcels described in Grant Deed recorded May 15, 2001 as Document Number 20010028361 in Official Records of said County.

Accompanying plat is hereby made part of this description.

#### **END OF DESCRIPTION**

Prepared 10/30/2014 by the California State Lands Commission Boundary Unit.





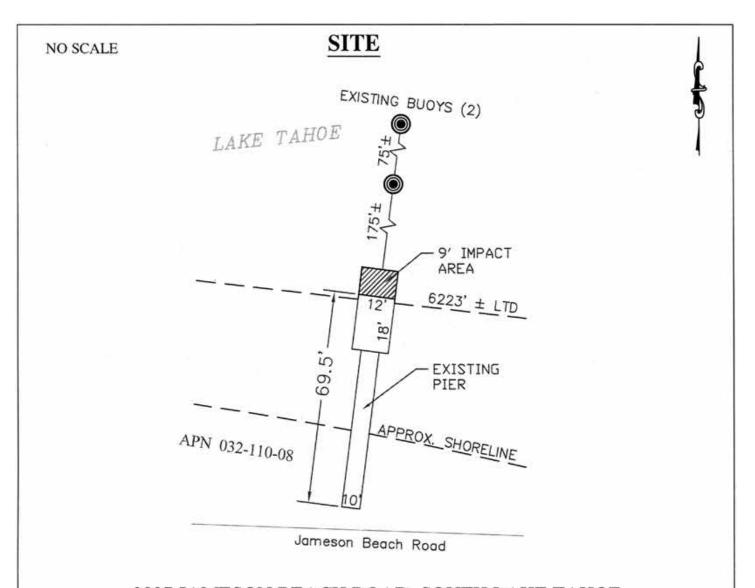
Page 2 of 2

RGB 10/03/14

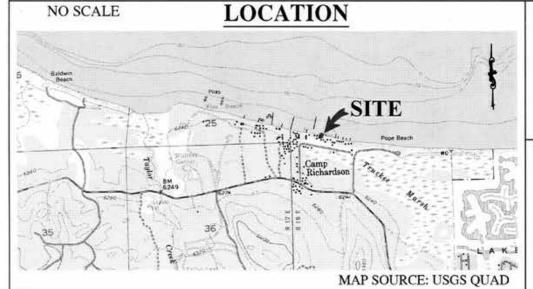
LAND DESCRIPTION PLAT PRC 4955.1, O'BRIEN EL DORADO COUNTY

**CALIFORNIA STATE** LANDS COMMISSION





## 3037 JAMESON BEACH ROAD, SOUTH LAKE TAHOE



This Exhibit is solely for purposes of generally defining the lease premises, is based on unverified information provided by the Lessee or other parties and is not intended to be, nor shall it be construed as, a waiver or limitation of any State interest in the subject or any other property.

## Exhibit B

PRC 4955.1 O'BRIEN APN 032-110-08 GENERAL LEASE RECREATIONAL USE EL DORADO COUNTY

