CALENDAR ITEM C46

Α	4	10/19/12
		W 26561
S	1	B. Terry

GENERAL LEASE - RECREATIONAL USE

APPLICANTS:

Ronald C. Kiskis and Nancy Kiskis

AREA, LAND TYPE, AND LOCATION:

Sovereign land in Lake Tahoe, adjacent to 2622 West Lake Boulevard, near Sunnyside, Placer County

AUTHORIZED USE:

Continued use and maintenance of one existing mooring buoy.

LEASE TERM:

10 years, beginning August 14, 2012.

CONSIDERATION:

\$377 per year, with the State reserving the right to fix a different rent periodically during the lease term, as provided in the lease.

SPECIFIC LEASE PROVISIONS:

Insurance:

Liability insurance in the amount of no less than \$1,000,000.

Other:

The proposed lease contains a provision requiring the Applicants to obtain authorization from the Tahoe Regional Planning Agency (TRPA) for the mooring buoy within two years after the adoption of a Final Environmental Impact Statement (FEIS) for the Lake Tahoe Shorezone Ordinance Amendments and approval of the amended ordinances. This is a continuation of the process the Commission used from approximately 1995 to October 2008 when TRPA adopted an FEIS and Ordinance Amendments supported by the FEIS. In September 2010, the U.S. District Court invalidated the FEIS and nullified the Amendments. When additional information is available, Commission staff will advise the Commission on any suggested modifications to the process used by the

CALENDAR ITEM NO. **C46** (CONT'D)

Commission pending resolution of the TRPA FEIS and amended ordinance issues.

OTHER PERTINENT INFORMATION:

- 1. Applicants own the upland adjoining the lease premises.
- 2. On July 1, 2011, a minor boundary line adjustment was recorded with the Placer County Recorder's office which split a larger upland parcel adjoining the lease premises into two separate parcels. The adjoining parcel owner has a lease with the Commission for an existing pier and two mooring buoys under Lease No. PRC 3209.9. Because of the boundary line adjustment, one of the previously approved mooring buoys under PRC 3209.9 is now located adjacent to the Applicant's upland property. The lakefront owners have agreed to transfer ownership of the buoy to the Applicants who are now applying for a General Lease Recreational Use.

A new application for Lease No. PRC 3209.9 is also before the Commission at the October 19, 2012 meeting for the existing pier and one mooring buoy.

- 3. On October 8, 2011, Chapter 585, Statutes of 2011 became law. The law took effect on January 1, 2012. This new law repeals section 6503.5 of the Public Resources Code, which had allowed rent-free use of State-owned land by certain private parties for their recreational piers. It replaced the former section with a new section 6503.5 which provides that the State Lands Commission "shall charge rent for a private recreational pier constructed on state lands". The law provides for two exceptions to the imposition of rent. Those exceptions are for:
 - A. A lease in effect on July 1, 2011 through the remaining term of that lease. If a lease in effect on July 1, 2011 expires or is otherwise terminated, any new lease will be subject to rent; and
 - B. A lease for which the lease application and application fees were submitted to the Commission prior to March 31, 2011.

The Applicants do not qualify for an exception and the lease is subject to rent because the application and fees were received after March 31, 2011.

4. The staff recommends that the Commission find that this activity is exempt from the requirements of CEQA as a categorically exempt project. The

CALENDAR ITEM NO. C46 (CONT'D)

project is exempt under Class 1, Existing Facilities; California Code of Regulations, Title 2, section 2905, subdivision (a)(2).

Authority: Public Resources Code section 21084 and California Code of Regulations, Title 14, section 15300 and California Code of Regulations, Title 2, section 2905.

5. This activity involves lands identified as possessing significant environmental values pursuant to Public Resources Code section 6370 et seq., but such activity will not affect those significant lands. Based upon the staff's consultation with the persons nominating such lands and through the CEQA review process, it is the staff's opinion that the project, as proposed, is consistent with its use classification.

EXHIBITS:

- A. Land Description
- B. Site and Location Map

RECOMMENDED ACTION:

It is recommended that the Commission:

CEQA FINDING:

Find that the activity is exempt from the requirements of CEQA pursuant to California Code of Regulations, Title 14, section 15061 as a categorically exempt project, Class 1, Existing Facilities; California Code of Regulations, Title 2, section 2905, subdivision (a)(2).

SIGNIFICANT LANDS INVENTORY FINDING:

Find that this activity is consistent with the use classification designated by the Commission for the land pursuant to Public Resources Code section 6370 et seq.

AUTHORIZATION:

Authorize issuance of a General Lease – Recreational Use to Ronald C. Kiskis and Nancy Kiskis, beginning August 14, 2012, for a term of 10 years, for the use and maintenance of one existing mooring buoy as described in Exhibit A and shown on Exhibit B (for reference purposes only) attached and by this reference made a part hereof; annual rent in the amount of \$377, with the State reserving the right to fix a different rent periodically during the lease term, as provided in the lease; and liability insurance with coverage of no less than \$1,000,000.

EXHIBIT A

W 26561

LAND DESCRIPTION

A parcel of submerged lands situated in the bed of Lake Tahoe, lying adjacent to Lot 4 of fractional Section 24, Township 15 North, Range 16 East, M.D.B.&M., as shown on Official Government Township Plat approved December 20, 1865, County of Placer, State of California, more particularly described as follows:

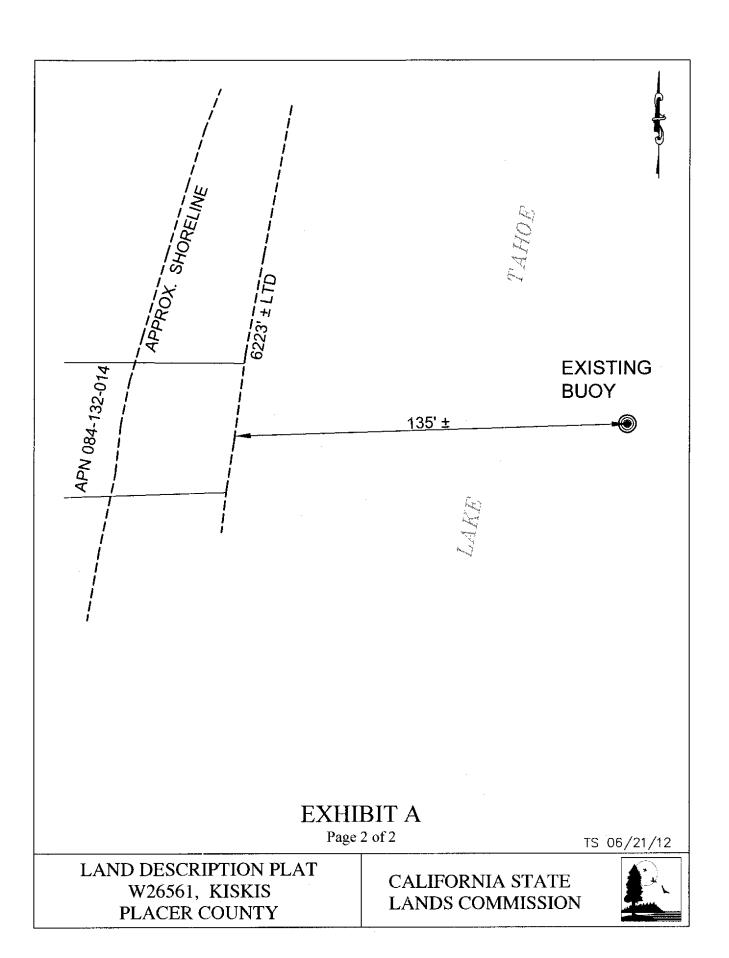
A circular parcel of land, being 50 feet in diameter, underlying an existing buoy lying adjacent to that parcel described in Grant Deed recorded September 22, 2011 as Document Number 2011-0074203-00 in Official Records of said County.

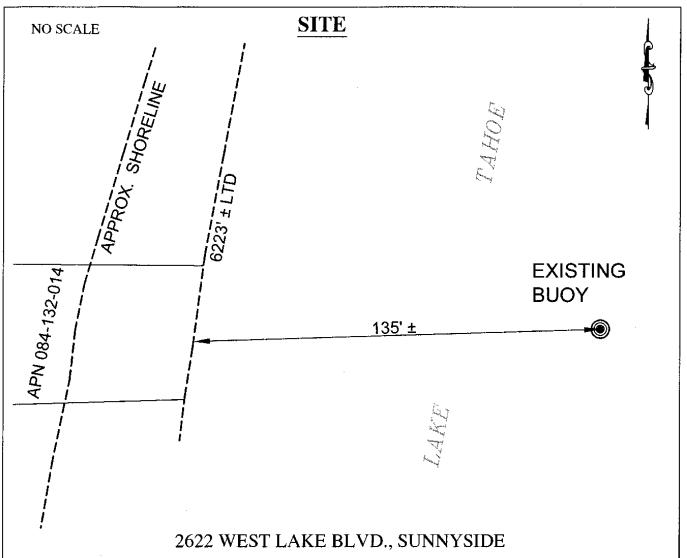
Accompanying plat is hereby made part of this description.

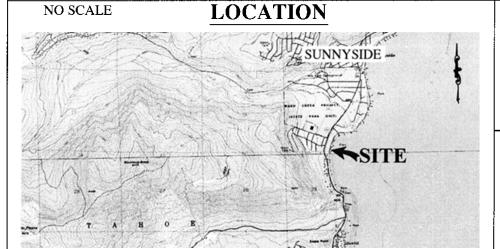
END OF DESCRIPTION

Prepared 06/21/2012 by the California State Lands Commission Boundary Unit.









MAP SOURCE: USGS QUAD

This Exhibit is solely for purposes of generally defining the lease premises, is based on unverified information provided by the Lessee or other parties and is not intended to be, nor shall it be construed as, a waiver or limitation of any State interest in the subject or any other property.



W 26561 KISKIS APN 084-132-014 GENERAL LEASE-RECREATIONAL USE PLACER COUNTY

