# CALENDAR ITEM C20

Α	4	10/19/12
		PRC 8210.1
S	1	R. Boggiano

### **GENERAL LEASE – RECREATIONAL USE**

### **APPLICANTS:**

Douglas P. Ley and Linda M. Gaudiani, Trustees of the Gaudiani-Ley 2007 Trust dated August 28, 2007

### AREA, LAND TYPE, AND LOCATION:

Sovereign land in Lake Tahoe, adjacent to 8781 Rubicon Drive, Rubicon Bay, El Dorado County.

### **AUTHORIZED USE:**

Continued use and maintenance of two existing mooring buoys.

### LEASE TERM:

10 years, beginning October 19, 2012.

### CONSIDERATION:

\$754 per year, with the State reserving the right to fix a different rent periodically during the lease term as provided in the lease.

### **SPECIFIC LEASE PROVISIONS:**

Insurance:

Liability insurance in the amount of no less than \$1,000,000.

#### Other:

The proposed lease contains a provision requiring the Applicants to obtain authorization from the Tahoe Regional Planning Agency (TRPA) for the mooring buoys within two years of the adoption of a Final Environmental Impact Statement (FEIS) for the Lake Tahoe Shorezone Ordinance Amendments and approval of the amended ordinances. This is a continuation of the process the Commission used from approximately 1995 to October 2008 when TRPA adopted an FEIS and Ordinance Amendments supported by the FEIS. In September 2010, the U.S. District Court invalidated the FEIS and nullified the Amendments. When additional information is available, Commission staff will advise the Commission on any suggested modifications to the process used by the Commission pending resolution of the TRPA FEIS and ordinance issues.

### OTHER PERTINENT INFORMATION:

1. Applicants own the upland parcel adjoining the lease premises.

### CALENDAR ITEM NO. **C20** (CONT'D)

- 2. On September 19, 2000, the Commission authorized a Recreational Pier Lease with Douglas P. Ley and Linda M. Gaudiani for two existing mooring buoys. That lease expired on May 31, 2010. Applicants are now applying for a new General Lease - Recreational Use. The Applicants' two mooring buoys are included within the Rubicon Tahoe Owners' Association buoy field grid pattern.
- 3. On October 8, 2011, Chapter 585, Statutes of 2011 became law. The law took effect on January 1, 2012. This new law repeals section 6503.5 of the Public Resources Code, which had allowed rent-free use of State-owned land by certain private parties for their recreational piers. It replaced the former section with a new section 6503.5 which provides that the State Lands Commission "shall charge rent for a private recreational pier constructed on state lands." The law provides for two exceptions to the imposition of rent. Those exceptions are for:
  - A. A lease in effect on July 1, 2011, through the remaining term of that lease. If a lease in effect on July 1, 2011, expires or is otherwise terminated, any new lease will be subject to rent; and
  - B. A lease for which the lease application and application fees were submitted to the Commission prior to March 31, 2011.

The Applicants do not qualify for an exception and the lease is subject to rent because the application was received after March 31, 2011.

- 4. The staff recommends that the Commission find that this activity is exempt from the requirements of CEQA as a categorically exempt project. The project is exempt under Class 1, Existing Facilities; California Code of Regulations, Title 2, section 2905, subdivision (a)(2).
  - Authority: Public Resources Code section 21084 and California Code of Regulations, Title 14, section 15300 and California Code of Regulations, Title 2, section 2905.
- 5. This activity involves lands identified as possessing significant environmental values pursuant to Public Resources Code section 6370 et seq., but such activity will not affect those significant lands. Based upon the staff's consultation with the persons nominating such lands and through the CEQA review process, it is the staff's opinion that the project, as proposed, is consistent with its use classification.

## CALENDAR ITEM NO. C20 (CONT'D)

### **EXHIBITS:**

- A. Land Description
- B. Site and Location Map

### **RECOMMENDED ACTION:**

It is recommended that the Commission:

### **CEQA FINDING:**

Find that the activity is exempt from the requirements of CEQA pursuant to California Code of Regulations, Title 14, section 15061 as a categorically exempt project, Class 1, Existing Facilities; California Code of Regulations, Title 2, section 2905, subdivision (a)(2).

### SIGNIFICANT LANDS INVENTORY FINDING:

Find that this activity is consistent with the use classification designated by the Commission for the land pursuant to Public Resources Code section 6370 et seq.

### **AUTHORIZATION:**

Authorize issuance of a General Lease – Recreational Use to Douglas P. Ley and Linda M. Gaudiani, Trustees of the Gaudiani-Ley 2007 Trust dated August 28, 2007, beginning October 19, 2012, for a term of 10 years, for the continued use and maintenance of two existing mooring buoys as described in Exhibit A and shown on Exhibit B (for reference purposes only) attached and by this reference made a part hereof; annual rent in the amount of \$754, with the State reserving the right to fix a different rent periodically during the lease term, as provided in the lease; and liability insurance in the amount of no less than \$1,000,000.

### **EXHIBIT A**

PRC 8210.1

### LAND DESCRIPTION

Two parcels of submerged lands situated in the bed of Lake Tahoe, lying adjacent to Lot 3 of fractional Section 32, Township 14 North, Range 17 East, M.D.B.&M., as shown on Official Government Township Plat approved January 17, 1866, County of El Dorado, State of California, more particularly described as follows:

PARCEL 1 & 2 - BUOYS

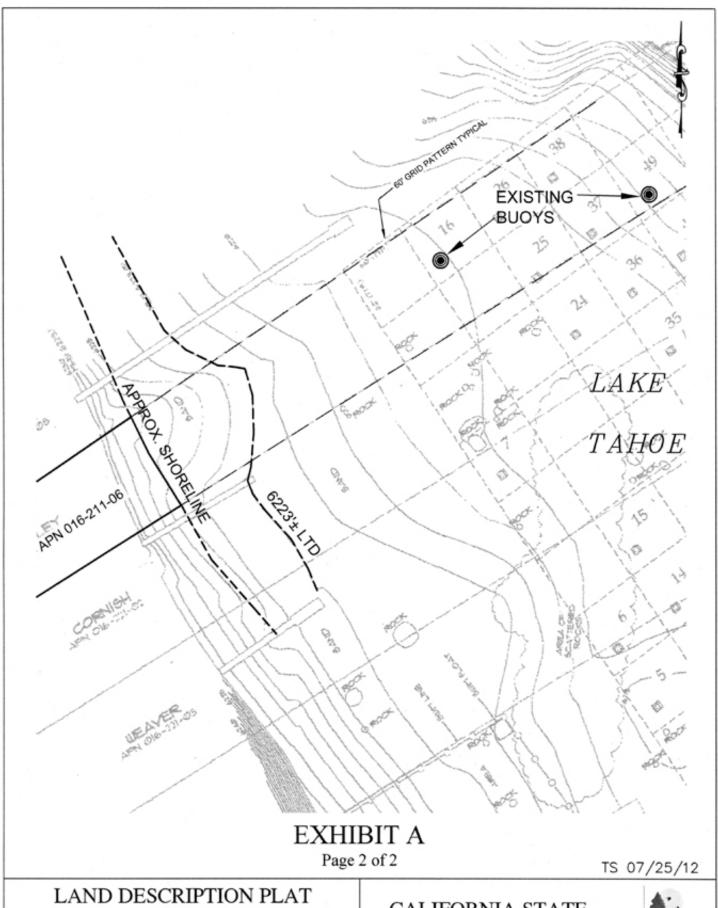
Two circular parcels of land, each being 50 feet in diameter, underlying two existing buoys lying adjacent to that parcel described in Quitclaim Deed recorded September 07, 2007 as Document Number 2007-0057835-00 in Official Records of said County.

Accompanying plat is hereby made part of this description.

### **END OF DESCRIPTION**

Prepared 07/25/2012 by the California State Lands Commission Boundary Unit.

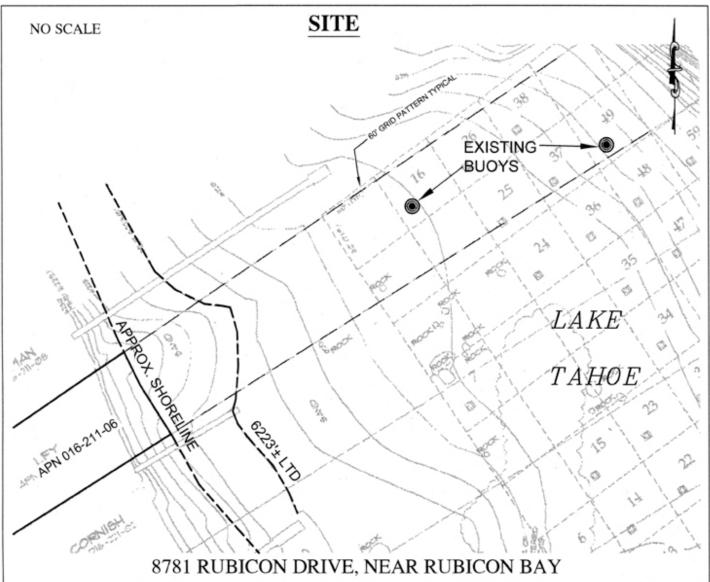


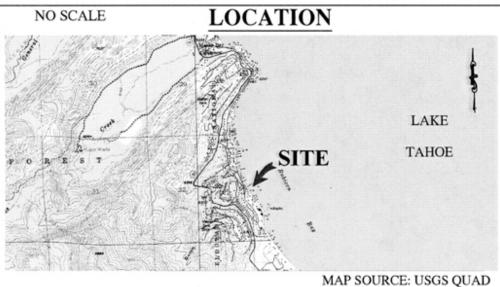


LAND DESCRIPTION PLAT PRC 8210.1, GAUDIANI-LEY TRUST EL DORADO COUNTY

CALIFORNIA STATE LANDS COMMISSION







This Exhibit is solely for purposes of generally defining the lease premises, is based on unverified information provided by the Lessee or other parties and is not intended to be, nor shall it be construed as, a waiver or limitation of any State interest in the subject or any other property.

### Exhibit B

PRC 8210.1 GAUDIANI-LEY TRUST APN 016-211-06 GENERAL LEASE-RECREATIONAL USE EL DORADO COUNTY

