CALENDAR ITEM C13

Α	4	10/19/12
		PRC 8317.9
S	1	R. Barham

GENERAL LEASE – RECREATIONAL USE

APPLICANT:

Wendy E. Jordan, Trustee or her successor in trust under the Wendy E. Jordan Trust under amended and restated trust agreement dated January 26, 2009

AREA, LAND TYPE, AND LOCATION:

Sovereign land in Lake Tahoe, adjacent to 8469 and 8457 Meeks Bay Avenue, near Meeks Bay, El Dorado County.

AUTHORIZED USE:

Continued use and maintenance of four existing mooring buoys.

LEASE TERM:

10 years, beginning October 19, 2012.

CONSIDERATION:

No monetary consideration pursuant to Public Resources Code section 6503.5.

SPECIFIC LEASE PROVISIONS:

Insurance:

Liability insurance in the amount of no less than \$1,000,000.

Other:

The proposed lease contains a provision requiring the Applicants to obtain authorization from the Tahoe Regional Planning Agency (TRPA) for the mooring buoys within two years of the adoption of a Final Environmental Impact Statement (FEIS) for the Lake Tahoe Shorezone Ordinance Amendments and approval of the amended ordinances. This is a continuation of the process the Commission used from approximately 1995 to October 2008 when TRPA adopted an FEIS and Ordinance Amendments supported by the FEIS. In September 2010, the U.S. District Court invalidated the FEIS and nullified the Amendments. When additional information is available, Commission staff will advise the Commission on any suggested modifications to the process used by the Commission pending resolution of the TRPA FEIS and ordinance issues.

OTHER PERTINENT INFORMATION:

1. Applicant owns the upland parcels adjoining the lease premises.

CALENDAR ITEM NO. C13 (CONT'D)

- 2. On April 24, 2001, the Commission authorized a Recreational Pier Lease with Wendy E. Jordan (Gudebski). That lease expired on December 31, 2010. On May 20, 2009, the upland property was transferred to Wendy E. Jordan, Trustee or her successor in trust under the Wendy E. Jordan Trust under amended and restated trust agreement dated January 26, 2009. Applicant is now applying for a new General Lease Recreational Use.
- 3. The Applicant owns three neighboring parcels, Assessor's Parcel Numbers (APN) 016-091-18, 016-091-19, and 016-091-46. APN 016-091-19 and APN 016-091-46 are each improved with a single family residence and each has two adjacent mooring buoys. APN 016-091-18 is the intervening parcel between APN 016-091-19 and -46 and is unimproved.
- 4. On October 8, 2011, Chapter 585, Statutes of 2011 became law. The law took effect January 1, 2012. This new law repeals section 6503.5 of the Public Resources Code, which had allowed rent-free use of state-owned land by certain private parties for their recreational piers. It replaced the former section with a new section 6503.5, which provides that the State Lands Commission "shall charge rent for a private recreational pier constructed on state lands." The law provides for two exceptions to the imposition of rent. Those exceptions are for:
 - A. A lease in effect on July 1, 2011, through the remaining term of that lease. If a lease in effect on July 1, 2011, expires or is otherwise terminated, any new lease will be subject to rent; and
 - B. A lease for which the lease application and application fees were submitted to the Commission prior to March 31, 2011.

Because the application and fees were submitted to the Commission prior to March 31, 2011, the lease meets the statutory requirements for an exception to recently-enacted changes to Section 6503.5 of the Public Resources Code for the term of this lease.

5. The staff recommends that the Commission find that this activity is exempt from the requirements of CEQA as a categorically exempt project. The project is exempt under Class 1, Existing Facilities; California Code of Regulations, Title 2, section 2905, subdivision (a)(2).

Authority: Public Resources Code section 21084 and California Code of Regulations, Title 14, section 15300 and California Code of Regulations, Title 2, section 2905.

CALENDAR ITEM NO. C13 (CONT'D)

6. This activity involves lands identified as possessing significant environmental values pursuant to Public Resources Code section 6370 et seq., but such activity will not affect those significant lands. Based upon the staff's consultation with the persons nominating such lands and through the CEQA review process, it is the staff's opinion that the project, as proposed, is consistent with its use classification.

EXHIBITS:

- A. Land Description
- B. Site and Location Map

RECOMMENDED ACTION:

It is recommended that the Commission:

CEQA FINDING:

Find that the activity is exempt from the requirements of CEQA pursuant to California Code of Regulations, Title 14, section 15061 as a categorically exempt project, Class 1, Existing Facilities; California Code of Regulations, Title 2, section 2905, subdivision (a)(2).

SIGNIFICANT LANDS INVENTORY FINDING:

Find that this activity is consistent with the use classification designated by the Commission for the land pursuant to Public Resources Code section 6370 et seq.

AUTHORIZATION:

Authorize issuance of a General Lease – Recreational Use to Wendy E. Jordan, Trustee or her successor in trust under the Wendy E. Jordan Trust under amended and restated trust agreement dated January 26, 2009, beginning October 19, 2012, for a term of 10 years, for the continued use and maintenance of four existing mooring buoys described in Exhibit A and shown on Exhibit B (for reference purposes only) attached and by this reference made a part hereof; no monetary consideration pursuant to Public Resources Code section 6503.5; and liability insurance in the amount of no less than \$1,000,000.

LAND DESCRIPTION

Four (4) parcels of submerged land situate in the bed of Lake Tahoe, lying adjacent to Lot 4 of fractional Section 29, Township 14 North, Range 17 East, MDM., as shown on Official Government Township Plat approved July 29, 1880, County of El Dorado, State of California, and more particularly described as follows:

PARCEL 1, 2, 3 & 4 – BUOYS

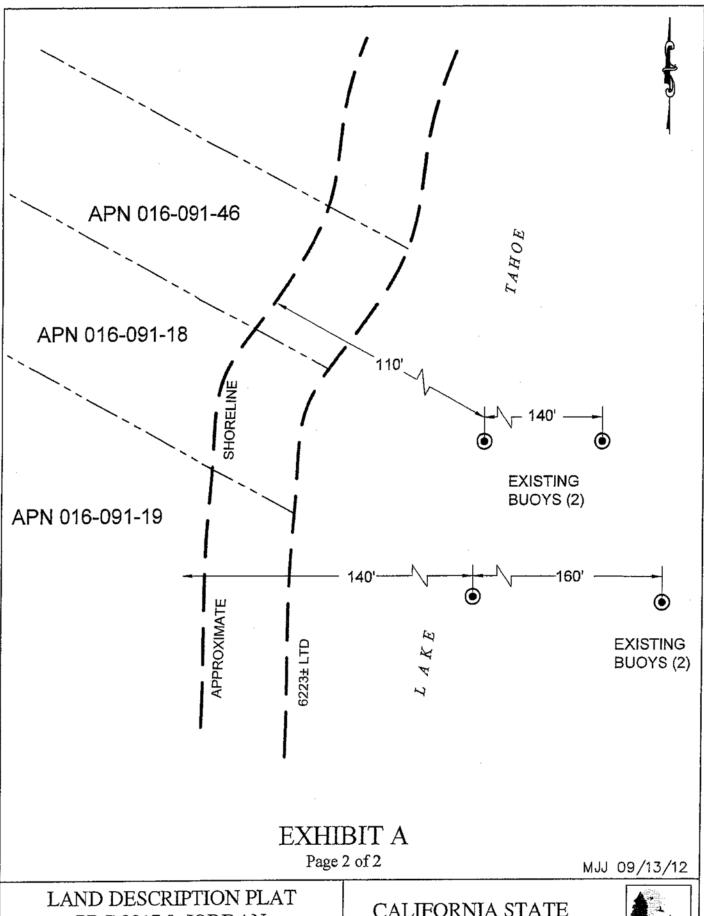
Four (4) circular parcels of land, each being 50 feet in diameter, underlying four (4) existing buoys lying adjacent to Parcel Two as described in Schedule "A" of that Grant Deed recorded May 20, 2009 in Document Number 2009-0023476 and Parcel Two as described in Schedule "A" of that Grant Deed recorded May 20, 2009 in Document Number 2009-0023475 in Official Records of said County.

Accompanying plat is hereby made part of this description.

END OF DESCRIPTION

Prepared August 13, 2012 by the California State Lands Commission Boundary Unit.

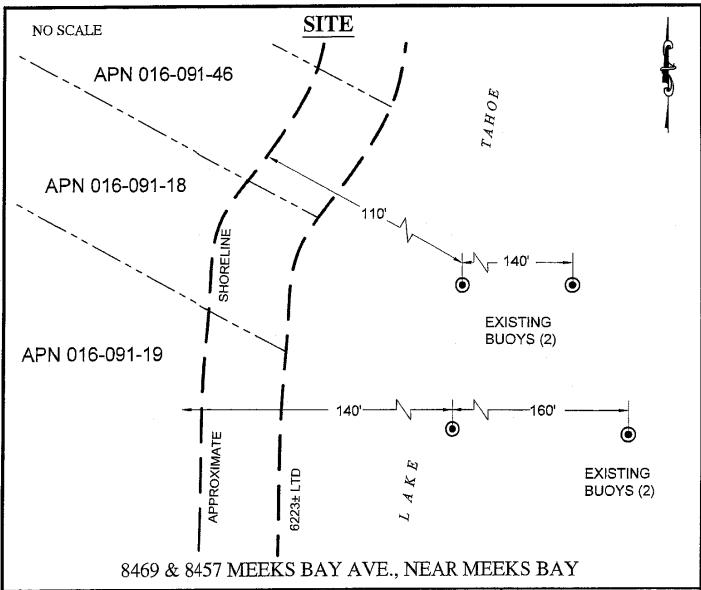




PRC 8317.9, JORDAN EL DORADO COUNTY


CALIFORNIA STATE LANDS COMMISSION





NO SCALE

LOCATION



MAP SOURCE: USGS QUAD

This Exhibit is solely for purposes of generally defining the lease premises, is based on unverified information provided by the Lessee or other parties and is not intended to be, nor shall it be construed as, a waiver or limitation of any State interest in the subject or any other property.

Exhibit B

PRC 8317.9 JORDAN APN 016-091-18,19 & 46 GENERAL LEASE -RECREATIONAL USE EL DORADO COUNTY

