# CALENDAR ITEM C55

Α	67	05/24/12
		PRC 4096.1
S	35	S. Paschall

### **GENERAL LEASE - RECREATIONAL USE**

#### APPLICANTS:

Young Hwan Lee and Shawn S. Ahn-Lee, as Trustees of Young Hwan Lee and Shawn S. Ahn-Lee 2007 Revocable Trust.

### AREA, LAND TYPE, AND LOCATION:

Sovereign land located in the Main Channel of Huntington Harbour, adjacent to 16811 Bolero Lane, city of Huntington Beach, Orange County.

### **AUTHORIZED USE:**

Use and maintenance of a boat dock, access ramp, and cantilevered deck extending no more than five feet waterward of the bulkhead.

### **LEASE TERM:**

10 years, beginning May 24, 2012.

### **CONSIDERATION:**

Annual rent in the amount of \$2,070, with the State reserving the right to fix a different rent periodically during the lease term, as provided in the lease.

### SPECIFIC LEASE PROVISIONS:

#### Insurance:

Combined single-limit liability of no less than \$1,000,000.

#### Other:

No permanent roof or other enclosure will be constructed on the Lease Premises. Applicants agree that any proposed use of the Lease Premises that includes an extension of the actual living quarters constitutes residential use and is prohibited.

### OTHER PERTINENT INFORMATION:

- 1. Applicants own the upland adjoining the lease premises.
- 2. The State of California acquired fee ownership of the Huntington Harbour Main and Midway Channels in 1961 as a result of a land exchange entered into between the Commission and the Huntington Harbour Corporation, recorded as Sovereign Lands Location No. 34 dated December 22, 1960 and recorded on January 31, 1961 in Book 5611,

# CALENDAR ITEM NO. C55 (CONT'D)

Page 470, Official Records, Orange County, California. Projects, including new development or maintenance of existing facilities, extending into these Channels beyond the bulkhead line require obtaining a lease from the Commission pursuant to Public Resources Code section 6501.1. The Applicants' upland property is located along the Main Channel of Huntington Harbour.

- 3. On March 23, 1989, the Commission authorized the issuance of Recreational Pier Lease No. PRC 4096.9 to Marsha Penny Saltzman, for a 10-year term, effective December 20, 1988. The lease was for an existing recreational boat dock. While not specifically noted in the prior calendar item or lease, the access ramp is believed to have been in place since the construction of the dock. That lease expired on December 19, 1998. The subject property has since been deeded to the Applicants. The Applicants are now applying for a new lease. The cantilevered deck, which extends over the State's fee owned land in the Main Channel of Huntington Harbour, was not previously authorized by the Commission. Since the cantilevered deck and access ramp are existing, staff is recommending that they be included in the lease.
- 4. On October 8, 2011, Chapter 585, Statutes of 2011 became law. The law became effective January 1, 2012. This new law repeals section 6503.5 of the Public Resources Code, which had allowed rent-free use of State-owned land by certain private parties for their recreational piers. It replaced the former section with a new section 6503.5 which provides that the State Lands Commission "shall charge rent for a private recreational pier constructed on state lands." The law provides for two exceptions to the imposition of rent. Those exceptions are for:
  - A. A lease in effect on July 1, 2011 through the remaining term of that lease. If a lease in effect on July 1, 2011 expires or is otherwise terminated, any new lease will be subject to rent; and
  - B. A lease for which the lease application and application fees were submitted to the Commission prior to March 31, 2011.

The proposed lease does not meet either of the statutory exceptions and is thus subject to rent.

5. Pursuant to the Commission's delegation of authority and the State CEQA Guidelines (Cal. Code Regs., tit. 14, § 15061), the staff has determined that this activity is exempt from the requirements of CEQA as a categorically exempt project. The project is exempt under Class 1,

# CALENDAR ITEM NO. C55 (CONT'D)

Existing Facilities; California Code of Regulations, Title 2, section 2905, subdivision (a)(2).

Authority: Public Resources Code section 21084 and California Code of Regulations, Title 14, section 15300 and California Code of Regulations, Title 2, section 2905.

6. This activity involves lands identified as possessing significant environmental values pursuant to Public Resources Code section 6370 et seq., but such activity will not affect those significant lands. Based upon the staff's consultation with the persons nominating such lands and through the CEQA review process, it is the staff's opinion that the project, as proposed, is consistent with its use classification.

### **EXHIBITS:**

- A. Land Description
- B. Site and Location Map

### **RECOMMENDED ACTIONS:**

It is recommended that the Commission:

### **CEQA FINDING:**

Find that the activity is exempt from the requirements of CEQA pursuant to California Code of Regulations, Title 14, section 15061 as a categorically exempt project, Class 1, Existing Facilities; California Code of Regulations, Title 2, section 2905, subdivision (a)(2).

### SIGNIFICANT LANDS INVENTORY FINDING:

Find that this activity is consistent with the use classification designated by the Commission for the land pursuant to Public Resources Code section 6370 et seq.

### **AUTHORIZATION:**

Authorize issuance of a General Lease - Recreational Use to Young Hwan Lee and Shawn S. Ahn-Lee, as Trustees of Young Hwan Lee and Shawn S. Ahn-Lee 2007 Revocable Trust, beginning May 24, 2012, for a term of 10 years, for the use and maintenance of an existing boat dock, access ramp, and cantilevered deck, as described in Exhibit A and shown on Exhibit B (for reference purposes only) attached and by this reference made a part hereof; consideration to be annual rent in the amount of \$2,070; combined single-limit liability insurance coverage in the amount of no less than \$1,000,000.

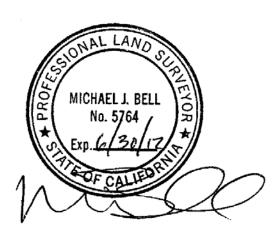
# LAND DESCRIPTION

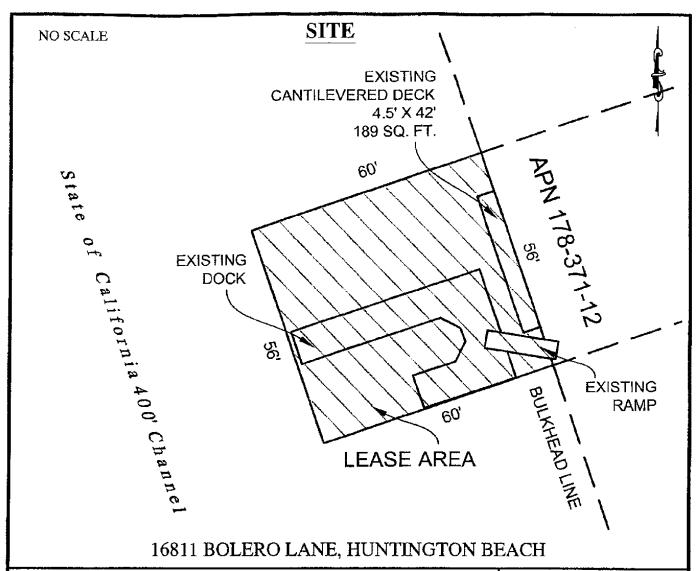
A parcel of submerged land in Huntington Harbour, in the City of Huntington Beach, Orange County, California, described as follows:

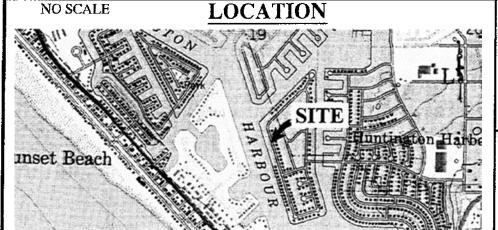
Beginning at the most southerly corner of Lot 56, as said lot is shown and so designated on that certain map of Tract No. 5264 filed in Book 185, Pages 27 through 34 of Miscellaneous Maps, Official Records of said County; thence along the southwesterly extension of the southeasterly line of said lot 60.00 feet; thence northwesterly, parallel with the southwesterly line of said lot to the southwesterly extension of the northwesterly line of said lot; thence northeasterly along said extension to the most westerly corner of said lot; thence southeasterly along said southwesterly line of said lot to the point of beginning.

# **END OF DESCRIPTION**

Prepared 07/27/2011 by the California State Lands Commission Boundary Unit







MAP SOURCE: USGS QUAD

This Exhibit is solely for purposes of generally defining the lease premises, is based on unverified information provided by the Lessee or other parties and is not intended to be, nor shall it be construed as, a waiver or limitation of any State interest in the subject or any other property.

# Exhibit B

PRC 4096.1 LEE 2007 TRUST APN 178-371-12 GENERAL LEASE RECREATIONAL USE ORANGE COUNTY

