MINUTE ITEM

This Calendar Item No 64 was approved as Minute Item No. 24 by the California State Lands Commission by a vote of 3 to 6 at its 10-1-02 meeting.

# CALENDAR ITEM C04

Α	5, 9		10/01/02
		PRC4947.9	WP 4947.9
S	6		L. Burks

#### RECREATIONAL PIER LEASE

#### APPLICANT:

Bonnie L. Sharkey

#### AREA, LAND TYPE, AND LOCATION:

Sovereign lands in the Sacramento River, adjacent to the Garden Highway, Sacramento County.

#### **AUTHORIZED USE:**

Continued use and maintenance of a 5 foot by 15 foot boat dock, 4 foot by 6 foot concrete pad, and stairway.

#### **LEASE TERM:**

Ten years, beginning August 1, 2002.

#### CONSIDERATION:

No monetary consideration pursuant to Public Resources Code section 6503.5.

#### SPECIFIC LEASE PROVISIONS:

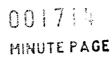
Liability insurance in the amount of no less than \$300,000.

#### OTHER PERTINENT INFORMATION:

On October 24, 1985, the Commission authorized a Recreational Pier Permit with C. Leon and Elaine A. Williams. Since then, the property has been sold to Bonnie Sharkey. Bonnie Sharkey is now applying for a new Recreational Pier Lease. Applicant qualifies for a Recreational Pier Lease because she is a natural person who has improved the littoral land with, and uses the upland for, a single-family dwelling.

-1-

000016 CALENDAR PAGE



### CALENDAR ITEM NO. CO4 (CONT'D)

2. Pursuant to the Commission's delegation of authority and the State CEQA Guidelines (Title 14, California Code of Regulations, section 15061), the staff has determined that this activity is exempt from the requirements of the CEQA as a categorically exempt project. The project is exempt under Class 1, Existing Facilities; Title 2, California Code of Regulations, section 2905 (a)(2).

Authority: Public Resources Code section 21084 and Title 14, California Code of Regulations, section 15300 and Title 2, California Code of Regulations, section 2905.

3. This activity involves lands identified as possessing significant environmental values pursuant to Public Resources Code sections 6370, et seq. Based upon the staff's consultation with the persons nominating such lands and through the CEQA review process, it is the staff's opinion that the project, as proposed, is consistent with its use classification.

#### **EXHIBIT:**

A. Site Plan and Location Map

#### PERMIT STREAMLINING ACT DEADLINE:

N/A

#### RECOMMENDED ACTION:

IT IS RECOMMENDED THAT THE COMMISSION:

#### **CEQA FINDING:**

FIND THAT THE ACTIVITY IS EXEMPT FROM THE REQUIREMENTS OF THE CEQA PURSUANT TO TITLE 14, CALIFORNIA CODE OF REGULATIONS, SECTION 15061 AS A CATEGORICALLY EXEMPT PROJECT, CLASS 1, EXISTING FACILITIES; TITLE 2, CALIFORNIA CODE OF REGULATIONS, SECTION 2905 (a)(2).

#### SIGNIFICANT LANDS INVENTORY FINDING:

FIND THAT THIS ACTIVITY IS CONSISTENT WITH THE USE CLASSIFICATION DESIGNATED BY THE COMMISSION FOR THE LAND PURSUANT TO PUBLIC RESOURCES CODE SECTIONS 6370, ET SEQ.

-2-

000017

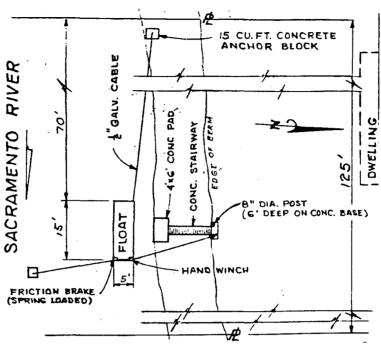
001715 HINUTE PAGE

### CALENDAR ITEM NO. C04 (CONT'D)

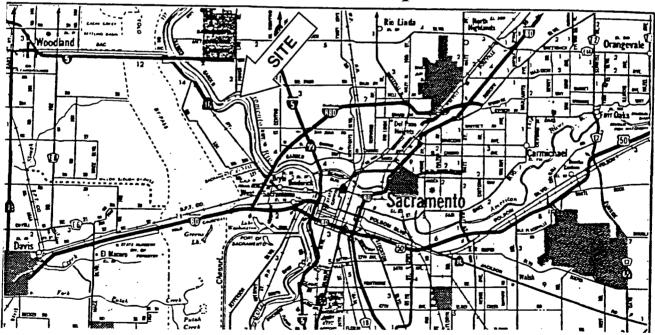
#### **AUTHORIZATION:**

AUTHORIZE ISSUANCE TO BONNIE L. SHARKEY OF A TEN-YEAR RECREATIONAL PIER LEASE, BEGINNING AUGUST 1, 2002, FOR CONTINUED USE AND MAINTENANCE OF AN EXISTING BOAT DOCK, CONCRETE PAD, AND STAIRWAY ON THE LAND SHOWN ON EXHIBIT A ATTACHED AND BY THIS REFERENCE MADE A PART HEREOF; NO MONETARY CONSIDERATION PURSUANT TO PUBLIC RESOURCES CODE SECTION 6503.5; LIABILITY INSURANCE IN THE AMOUNT OF NO LESS THAN \$300,000.

## Site Plan



# **Location Map**



Taylor Monument Quad, 1967

This exhibit is solely for purposes of generally defining the lease premises, is based on unverified information provided by Lessee or other parties, and is not intended to be, nor shall it be construed as, a waiver or limitation of any state interest in the subject or other property.

Exhibit A WP 4947

LMB 06/25/02

000019

001717 MINUTE PAGE