#### **MINUTE ITEM**

This Calendar Item No. 51 was approved as Minute Item No. 51 by the California State Lands Commission by a vote of 3 to 2 at its 2127198 meeting.

# CALENDAR ITEM C51

A 4 02/27/98 PRC 4272.9 S 1 J. Ludlow

#### RECREATIONAL PIER LEASE

#### **APPLICANTS:**

William R. Shepherd, Jr. and Mary Jo Shepherd, Trustees of the William R. and Mary Jo Shepherd Revocable Trust dated February 24, 1986, as amended April 2, 1990
3367 McGraw Lane
LaFayette, California 94549

#### AREA, LAND TYPE, AND LOCATION:

Sovereign lands in Lake Tahoe, near Homewood, Placer County.

#### **AUTHORIZED USE:**

Continued use and maintenance of an existing pier and boathouse, and retention of two existing mooring buoys, as shown on the attached Exhibit A.

#### LEASE TERM:

Ten years, beginning November 1, 1997.

#### CONSIDERATION:

No monetary consideration pursuant to Public Resources Code section 6503.5.

#### **SPECIFIC LEASE PROVISIONS:**

Insurance:

Liability insurance in the amount of no less than \$300,000.

#### Other:

This lease is conditioned on Lessee's obtaining authorization from the Tahoe Regional Planning Agency (TRPA) for the mooring buoys within two years from the effective date of the authorization of the buoys by the Commission.

CALENDAR PAGE 320
MINUTE PAGE 0C2922

## CALENDAR ITEM NO. C51 (CONT'D)

#### OTHER PERTINENT INFORMATION:

1. **PIER AND BOATHOUSE:** Pursuant to the Commission's delegation of authority and the State CEQA Guidelines (Title 14, California Code of Regulations, section 15061), the staff has determined that this activity is exempt from the requirements of the CEQA as a categorically exempt project. The project is exempt under Class 1, Existing Facilities; Title 2, California Code of Regulations, section 2905 (a)(2).

MOORING BUOYS: Pursuant to the Commission's delegation of authority and the State CEQA Guidelines (Title 14, California Code of Regulations, section 15061), the staff has determined that this activity is exempt from the requirements of the CEQA as a categorically exempt project. The project is exempt under Class 3, New Construction of Small Structures; Title 2, California Code of Regulations, section 2905 (c)(3).

Authority: Public Resources Code section 21084 and Title 14, California Code of Regulations, section 15300 and Title 2, California Code of Regulations, section 2905.

2. This activity involves lands identified as possessing significant environmental values pursuant to Public Resources Code sections 6370, et seq. Based upon the staff's consultation with the persons nominating such lands and through the CEQA review process, it is the staff's opinion that the project, as proposed, is consistent with its use classification.

#### **FURTHER APPROVALS REQUIRED:**

Buoys: U.S. Army Corps of Engineers, Tahoe Regional Planning Agency

#### **EXHIBIT:**

A. Site and Location Map

#### PERMIT STREAMLINING ACT DEADLINE:

February 27, 1998

## CALENDAR ITEM NO. C51 (CONT'D)

#### **RECOMMENDED ACTION:**

IT IS RECOMMENDED THAT THE COMMISSION:

#### **CEQA FINDING:**

PIER AND BOATHOUSE: FIND THAT THE ACTIVITY IS EXEMPT FROM THE REQUIREMENTS OF THE CEQA PURSUANT TO TITLE 14, CALIFORNIA CODE OF REGULATIONS, SECTION 15061 AS A CATEGORICALLY EXEMPT PROJECT, CLASS 1, EXISTING FACILITIES; TITLE 2, CALIFORNIA CODE OF REGULATIONS, SECTION 2905 (a) (2).

MOORING BUOYS: FIND THAT THE ACTIVITY IS EXEMPT FROM THE REQUIREMENTS OF THE CEQA PURSUANT TO TITLE 14, CALIFORNIA CODE OF REGULATIONS, SECTION 15061 AS A CATEGORICALLY EXEMPT PROJECT, CLASS 3, NEW CONSTRUCTION OF SMALL STRUCTURES; TITLE 2, CALIFORNIA CODE OF REGULATIONS, SECTION 2905 (c) (3).

#### SIGNIFICANT LANDS INVENTORY FINDING:

FIND THAT THIS ACTIVITY IS CONSISTENT WITH THE USE CLASSIFICATION DESIGNATED BY THE COMMISSION FOR THE LAND PURSUANT TO PUBLIC RESOURCES CODE SECTIONS 6370, ET SEQ.

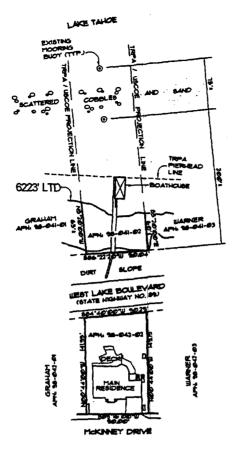
#### **AUTHORIZATION:**

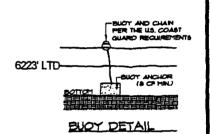
AUTHORIZE ISSUANCE TO WILLIAM R. SHEPHERD, JR. AND MARY JO SHEPHERD, TRUSTEES OF THE WILLIAM R. AND MARY JO SHEPHERD REVOCABLE TRUST DATED FEBRUARY 24, 1986, AS AMENDED APRIL 2, 1990 OF A TEN-YEAR RECREATIONAL PIER LEASE, BEGINNING NOVEMBER 1, 1997, FOR CONTINUED USE AND MAINTENANCE OF AN EXISTING PIER AND BOATHOUSE AND RETENTION OF TWO EXISTING MOORING BUOYS ON THE LAND SHOWN ON EXHIBIT A ATTACHED AND BY THIS REFERENCE MADE A PART HEREOF; NO MONETARY CONSIDERATION PURSUANT TO PUBLIC RESOURCES CODE SECTION 6503.5; LIABILITY INSURANCE IN THE AMOUNT OF NO LESS THAN \$300,000.

CALENDAR PAGE 322
MINUTE PAGE 002924

NO SCALE

## SITE MAP



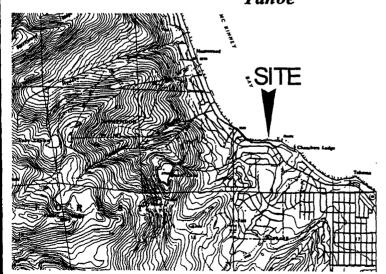


6210 W Lake Blvd, Homewood

NO SCALE

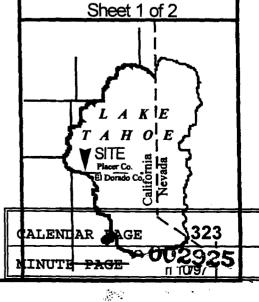
# **LOCATION MAP**

Lake Tahoe



This Exhibit is solely for purposes of generally defining the lease premises, and is not intended to be, nor shall it be construed as, a waiver or limitation of any State interest in the subject or any other property.

Exhibit A
PRC 4272
APN 098-041-002
Lake Tahoe
PLACER COUNTY



\*\*\*\*\*

