# MINUTE ITEM

24

11/29/84 W 503.1112 Brittnacher BLA 251

Approval of Survey and Map

Calendar Item 24, attached, was pulled from the agenda prior to the meeting.

Attachment: Calendar Item 24.

(NON-SUBSTANTIVE REVISION 03/27/85)

CALS COUNTY OF 2694

# CALENDAR ITEM

A 21

24

11/29/84 W 503,1112 Brittmacher BLA 251

S .8:

APPROVAL OF SURVEY AND MAP OF BOUNDARY LINES AT PETE S HARBOR SAN MATEO COUNTY

APPLICANT:

Mr. Peter Uccelli 1 Uccelli Boulevard Redwood City, California 94063

BACKGROUND:

By Chapter 447 Statutes of 1983 the California Legislature made certain findings and declarations relating to a portion of Smith Slough at Pete's Harbor, in the vicinity of Redwood City, California.

Section 3(b)(8) of said statute requires that the State Lands Commission ... "survey and map those areas required to give effect to the provisions of this act, and the survey and map shall become effective upon approval thereof by the current record titleholder and the State Lands Commission."

A survey and map entitled "MAP OF SURVEY AT PETE'S HARBOR PURSUANT TO CHAPTER 447, STATULES 1983, OF THE CALIFORNIA LEGISLATURE, IN SECTIONS 17 AND 18, TSS, R3W, M.D.M. COUNTY OF SAN MATEO, STATE OF CALIFORNIA" has been prepared.

The map has been approved by the current record titleholder, Mr. Peter Uccelli.

(NON-SUBSTANTIVE REVISION 03/27/85)  $^{-1}$ 

CALENTA ::::: 161 2695

### CALENDAR ITEM NO. - (CONT'D)

#### OTHER PERTINENT INFORMATION:

Pursuant to the Commission's delegation of authority and the State CEQA Guidelines (14 Cal. Adm. Code 15061), the staff has determined that this activity is exempt from the requirements of the CEQA because the activity is not a "project" as defined. by CEQA and the State CEQA Guidelines.

Authority: P.R.C. 21065 and 14 Cal. Adm. Code 15378.

This activity involves lands identified as pursuant to P.R.C. 6370, et seq. but will. not affect those significant lands.

EXHTGITS:

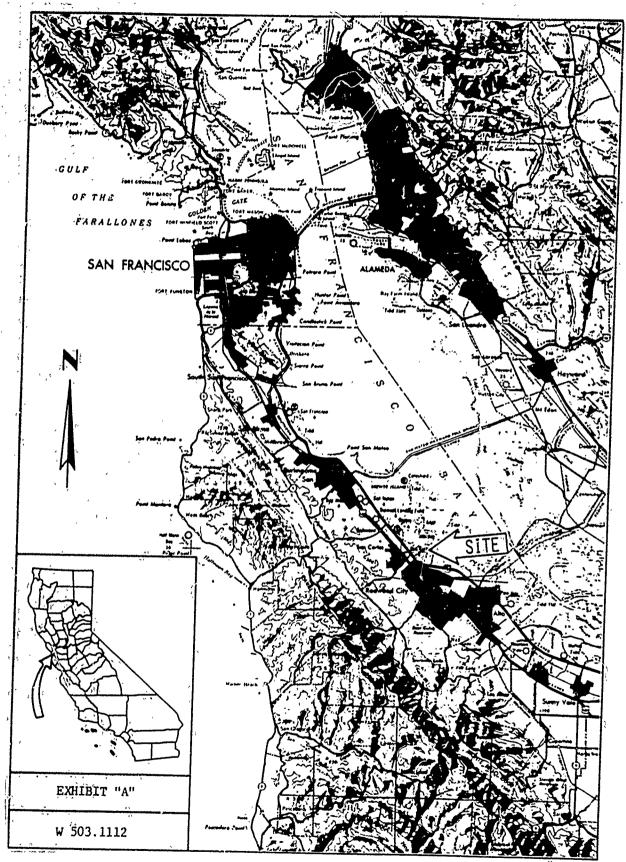
- A. Site Map.
- В., Map.

# IT IS RECOMMENDED THAT THE COMMISSION:

- FIND THAT THE ACTIVITY IS EXEMPT FROM THE REQUIREMENTS OF THE CEQA PURSUANT TO 14 CAL. ADM. CODE 15061 BECAUSE THE ACTIVITY IS NOT A PROJECT AS DEFINED BY P.R.C. 21065 AND 14 CAL. ADM. CODE 15378.
- FIND THAT THIS ACTIVITY WILL INVOLVE CANDS IDENTIFIED AS POSSESSING STGNIFIGANT ENVIRONMENTAL VALUES PURSUANT TO P.R.C. 6370, ET SEQ. BUT THAT SUCH ACTIVITY WILL HAVE NO DIRECT OR INDIRECT EFFECT ON SUCH LANDS.
- AUTHORIZE THE EXECUTIVE OFFICER OR HER DESIGNEE TO APPROVE THE MAP ON FILE IN THE OFFICES OF THE COMMISSION AS MAP FILE NO. C8606, A REDUCED SIZE COPY OF WHICH IS ATTACHED HERETO AS EXHIBIT B.

じふんといしてもってってい

Modre files



163 MINUTE JAGE 2697

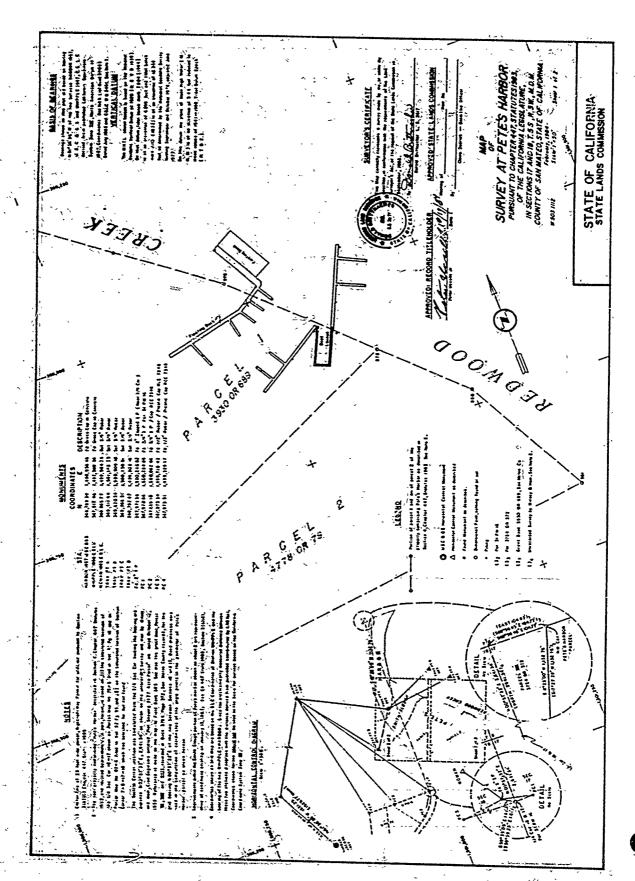
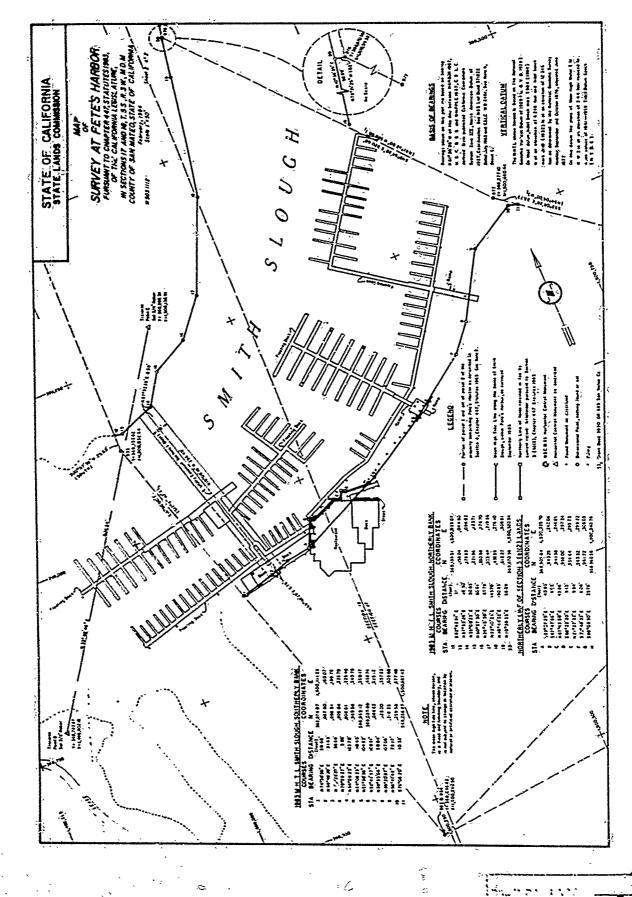


EXHIBIT "B"

164 2698.



: 6

165 2699